

June 20, 2014

VIA COURIER, EMAIL, RESS

Ms. Kirsten Walli Board Secretary Ontario Energy Board 2300 Yonge Street, 27th Floor Toronto, ON M4P 1E4

Dear Ms. Walli:

Re: EB-2011-0140: East-West Tie Line Designation Monthly Report June 20, 2014

Enclosed for filing is the monthly report for Upper Canada Transmission, Inc. ("NextBridge"). Please note that the Current Line List indicating Date Initial Landowner Notification Completed found under Schedule A has been provided in a redacted format. An un-redacted version will be provided under a separate cover.

This submission has been filed through RESS this afternoon.

Yours truly,

(Original Signed)

Tania Persad Senior Legal Counsel, Enbridge Gas Distribution Inc.

ONTARIO ENERGY BOARD

IN THE MATTER OF sections 70 and 78 of the *Ontario Energy Board Act, 1998*;

AND IN THE MATTER OF a Board-initiated proceeding to designate an electricity transmitter to undertake development work for a new electricity transmission line between Northeast and Northwest Ontario: the East-West Tie Line.

UPPER CANADA TRANSMISSION, INC. (d/b/a NextBridge Infrastructure)

Monthly Report

June 20, 2014

- By the *Decision and Order* dated August 7, 2013 (Decision), the Ontario Energy Board (OEB or Board) decided that the designated transmitter for the development phase of the proposed East-West Tie Line (EWT Project) is NextBridge Infrastructure (NextBridge).
- In accordance with Ordering Paragraph 2 (page 42) of the Decision and the Board's September 26, 2013 Decision and Order regarding Reporting by Designated Transmitter, NextBridge provides this monthly report. This report reflects the financial status of development work on the EWT Project through May 31, 2014. Other aspects of this report are current as of the close of business on the last business day prior to the filing date.
- 3. This report is organized as follows:
 - (a) A summary report on overall EWT Project progress.
 - (b) A cost summary providing details for each cost category included in NextBridge's Board approved development cost budget of: i) actual costs to date; ii) percentage of budgeted costs spent to date; iii) updated budget forecast (if applicable); and iv) forecast variance. Reasons for any forecast



- variance and associated mitigating measures for negative forecast variances are also provided.
- (c) A summary of the status of NextBridge's Board approved development milestones, indicating those that are complete and the status (i.e. on schedule, ahead of schedule or delay/potential delay) of those in progress. If any delay or potential delay in achievement of any of the milestones has been identified, the reasons for the delay, the magnitude and impact of the delay on the broader development schedule and cost, and mitigating steps that have been or will be taken, are reviewed.
- (d) A summary of risks and issues that have arisen during development work, including discussion of potential impact of any such developments on schedule, cost or scope, and discussion of options for mitigating or eliminating the risk or issue. This section also provides an update on any previously identified risks or issues.

Overall Project Progress

- 4. Overall during this period, work towards all milestones continued to progress and the EWT Project is on schedule.
- 5. In respect of engineering work:
 - (a) detailed engineering of the lattice tower structures in support of the fabrication and testing of the prototypes is in progress and on schedule; and
 - (b) surveying additional LIDAR collection and mobilization for geotechnical testing efforts have commenced.
- 6. In respect of route selection, land/ROW acquisition and community/municipal consultation activities, discussions with landowners, permitting agencies and other stakeholders have continued.
 - (a) Activities within the community/municipal consultation area included:
 - (i) continued planning of Round Two public open houses tentatively scheduled for this summer in the EWT Project area and continuation of notification material preparation; and
 - (ii) further interactions with Dorion Township Council in relation to a Deputation to Township Council dated May 6, 2014 by a Dorion



area citizens group proposing alternative routes for consideration and a Dorion Township Council resolution dated May 20, 2014 seeking to prohibit new transmission infrastructure within the township.

- (b) Activities in respect of route selection, land/ROW acquisition included:
 - (i) Commencement of discussions with all landowners along both the Reference Route and alternate routes still under consideration in accordance with the revised target date for milestone 12;
 - (ii) continued engagement and outreach with landowners potentially directly affected along the Reference Route and alternate routes still under consideration;
 - (iii) continued consultation with landowners (including corporate landowners, government ministries and local municipalities), Crown disposition and claim holders in support of obtaining consent for geotechnical studies and environmental assessment activity;
 - (iv) continued response to landowner queries as received, including queries in connection with the Terms of Reference (ToR), current routes under consideration, the Land Acquisition program, and the EWT Project in general; and
 - (v) development and finalization of the Forms of Agreement to be utilized for land acquisition purposes.
- 7. In respect of Aboriginal engagement, consultation and participation, activities included:
 - (a) ongoing engagement activities with the 18 identified First Nation and Métis communities;
 - (b) meeting with Batchewana First Nation on May 26th to introduce the EWT Project and learn more about the community's consultation needs. A follow-up meeting occurred on June 12th to discuss Batchewana's consultation protocol in-depth; and
 - (c) preliminary consultation meetings with the leadership and staff of the Bamkushwada group of First Nations (Fort William, Red Rock Indian Band, Pays Plat, Pic Mobert, Ojibways of Pic River and Michipicoten). The development of a work plan for a consolidated consultation effort is underway. A work plan to complete the negotiation of definitive



documentation regarding economic participation is also under development.

- 8. In respect of environmental assessment activities, work included:
 - (a) environmental site assessment field staff mobilization and data collection in the EWT Project area;
 - (b) submission of amended ToR to the Ministry of Environment on May 22, 2014 addressing comments received related to alternatives assessment;
 - (c) continued consultation with the Ministries of Environment and Natural Resources in support of the environmental assessment (EA);
 - (d) meetings with numerous interested parties in connection with the collection of socioeconomic data for the EA;
 - (e) continued discussions with the Ministry of Natural Resources (MNR) to discuss data collected to date, data requested from MNR and detailed work plans; and
 - (f) coordination of efforts with engineering, land and aboriginal teams regarding the geotechnical drilling to obtain the necessary approvals from MNR, private land owners and aboriginal communities.
- 9. Additional general updates for the reporting period include:
 - (a) Steven Zucchet, Borealis EWT Inc.'s representative on the NextBridge Board of Directors has been replaced by Katherine Hammond. Ms. Hammond, who is Vice President, Legal at Borealis, currently sits on the Aboriginal Advisory Board for NextBridge. Ms. Hammond's biographical summary was included in NextBridge's Application for Designation at Appendix A3.
 - (b) NextBridge continues to engage in dialogue with the Ontario Independent Electricity System Operator regarding preparation of the system impact assessment (SIA). Once the first draft of the SIA study is completed (currently anticipated July 2014), NextBridge will be in a position to coordinate with Hydro One Networks Inc. to complete the construction cost estimate for interconnection of the EWT Project.

Cost Summary

10. Table 1, below, details for each cost category included in NextBridge's Board approved development cost budget: i) actual costs to date; ii) percentage of



budgeted costs spent to date; iii) updated budget forecast (if applicable); and iv) forecast variance.

11. There are no development cost forecast changes arising from work to date beyond that previously reported.



Table 1: Budgeted Costs Status

	PROJECT 1	O DATE		TO	TAL PROJECT	ESTIMATE	
Cost Category Budgeted	Actual ¹	% of total budget		Forecast	Budget ²	Variance \$	Variance %
Engineering, Design and Procurement Activity	\$2,280,690	21.6%		\$10,553,292	\$10,553,292	-	0%
Permitting and Licensing	-	0.0%		47,320	47,320	-	0%
Environmental and Regulatory Approvals	1,510,042	42. 0%		3,592,680	3,592,680	-	0%
Land Rights (Acquisitions or options)	1,021,959	51.3%		1,746,000	1,991,000	245,000 ³	12.3%
First Nation and Métis Consultation	675,842	39.2%		1,724,000	1,724,000	-	0%
Other Consultation	478,954	96.6%		741,001	496,001	(245,000) ³	(49.4)%
Regulatory (legal support, rate case and LTC filings)	544,594	55.3%		985,000	985,000	-	0%
Interconnection Studies	46,322	25.9%		179,000	179,000	-	0%
Project Management	907,805	69.8%		1,300,000	1,300,000	-	0%
Contingency (Engineering, Design and Procurement)		0.0%	-	1,529,708	1,529,708	-	0%
Total	\$7,466,208	33.3%	_	\$22,398,001	\$22,398,001	-	0%



¹ "Actual" refers to actual costs plus estimated accruals.

² This total refers to the Development Phase budgeted amount as approved by the Board in file EB-2011-0140 Phase 2 Decision and Order dated August 7, 2013.

³ As reported in the EWT Project March 21, 2014 Monthly Report.

- 12. Table 2, below, details costs to date not included in NextBridge's Board approved development cost budget. This table includes two categories of cost expressly excluded from the development cost budget filed by NextBridge: First Nation and Métis land acquisition costs and First Nation and Métis participation costs (see NextBridge Response to Interrogatory 26 to all applicants, attachment 1).
- 13. The "Other" category on Table 2 records unbudgeted costs that are, to date, for the most part related to the Notice of Appeal filed by Pic River in the Ontario Divisional Court in respect of the Decision.

Table 2: Unbudgeted Costs

Cost Category	Current month project to date Actual ⁴	Prior month project to date Actual ⁴
Not Budgeted		
First Nation and Métis Land Acquisition	\$ 7,3325	-
First Nation and Métis Participation	766,218	409,350
Other Costs Not included in Budgeted Categories	224,862	134,867
Carrying Cost	12,881	7,017
Taxes and Duties	 -	<u>-</u>
Total Not Budgeted	\$ 1,011,293	\$ 551,234

Development Milestone Summary

- 14. Table 3, below, provides a summary of the status of NextBridge's Board approved development milestones, indicating those that are complete and the status of those in progress (i.e. on schedule, ahead of schedule or delay/potential delay).
- 15. For each of the Board approved milestones, Table 3 provides:

⁴ "Actual" refers to actual costs plus estimated accruals.



- (a) The Board approved milestone date.
- (b) The status of those milestones due within 3 months of the reporting date.
- (c) A "revised forecast date" if applicable, indicating NextBridge's current forecast of the date for completion of the relevant milestone if the current forecast differs from the Board approved date.
- 16. NextBridge has focussed, for the purposes of this reporting, on the status of those milestones due within 3 months of the reporting date in order to highlight the development activities in respect of which efforts are primarily focussed, and which are of most immediate relevance to project progress and status. At this stage in project development, but for this approach all milestones would indicate "On schedule", but such information would be of limited use to the Board given that the relevant milestones are currently far out in time. As the development work progresses, the status column will be completed for more of the milestones.
- 17. NextBridge does review its development schedule on a monthly basis, in conjunction with preparation of these monthly reports, and should an issue or risk regarding a milestone that is scheduled beyond 3 months from the reporting date be identified, NextBridge will nonetheless report on that issue or risk, and include an appropriate status indication and revised forecast date in Table 3.



Table 3: Milestone Progress and Status

Engineering Milestones

	Milestone	Board Approved	Status	Revised
		Date		Forecast Date
1	Initiate engineering	13 Sep 2013	Completed	
2	Sign contract for engineering	31 Oct 2013	Completed	
3	Finalize design criteria for conductor and structure	31 Jan 2014	Completed	
4	Complete conductor optimization study	7 Mar 2014	Completed	
5	File request for a System Impact	12 Mar 2014	Completed	
	Assessment (SIA) with the IESO		Completed	
6	Status report on progress toward	31 Mar 2014	Completed	
	finalization of structure choice		Completed	
7	Obtain senior management approval of	1 July 2014	On schedule	
	the structure configuration proposal		On scriedule	
8	Complete aerial surveys	14 Oct 2014		
9	Receive final SIA from the IESO	21 Nov 2014		

Route Selection, Land/ROW Acquisition and Community/Municipal Consultation Milestones

	Milestone	Board Approved	Status	Revised
		Date		Forecast Date
10	Prepare list of landowners along the ROW	10 Oct 2013	Completed	
11	Complete design of Landowner, Community and Municipal Consultation Plan	1 Nov 2013	Completed	
12	Commence negotiations or discussions with all landowners and permitting agencies	25 Nov 2013	Completed	May 30, 2014 as per EWT Project April 22, 2014 Monthly Report
13	Finalize proposed route and obtain senior management approval	1 Jul 2014	On schedule	

9



STORE

Aboriginal Engagement, Consultation and Participation Milestones

	Milestone	Board Approved	Status	Revised
		Date		Forecast Date
14	Send introductory correspondence to aboriginal communities	30 Aug 2013	Completed	
15	Initial meeting with Ministry of Energy regarding the MOU for delegation	15 Sept 2013	Completed	
16	Complete initial/introductory contact with all aboriginal communities identified by the Ministry of Energy	30 Sept 2013	Completed	
17	Sign MOU with Ministry of Energy regarding the delegation	5 Nov 2013	Completed	
18	Complete design of First Nations and Métis Participation Plan with community input	2 Jan 2014	Completed	
19	Complete design of First Nations and Métis Consultation Plan with community input	2 Jan 2014	Completed	

Environmental Assessment (Provincial) Milestones

	Milestone	Board Approved	Status	Revised
		Date		Forecast Date
20	Consult with environmental agencies (Ministry of Environment, Ministry of Natural Resources, Parks Canada and	10 Oct 2013	Completed	
	Ontario Parks)			
21	Issue notice of draft Terms of Reference (ToR) available for review	16 Jan 2014	Completed	
22	File Environmental Assessment ToR	28 Feb 2014	Completed	
23	Initiate wildlife, aquatics and early season vegetation assessments	1 May 2014	Completed	May 20, 2014 - as per EWT Project April 22, 2014 Monthly Report
24	Approval of Environmental Assessment ToR	3 Jul 2014	On schedule	
25	Complete Environmental Assessment Consultation Report	27 Jan 2015		
26	Submit Environmental Assessment to Ministry of Environment	27 Jan 2015		



INFRASTRUCTURE 10

Leave to Construct Milestone

	Milestone	Board Approved Date	Status	Revised Forecast Date
27	Submit Leave to Construct (LTC) application	28 Jan 2015		

- 18. In respect of the milestone achieved during this reporting period:
 - (a) Milestone 12: Commence negotiations or discussions with all landowners and permitting agencies. The initiation of consultation has been completed. Notification Materials were sent to the address contained in Tax Assessment Roll numbers of all landowners along the proposed Reference Route and alternate routes still under consideration. Attached at Schedule A is a current line list which provides landowner-specific notification information as proof of completion of the landowner engagement component of the milestone. In accordance with Rule 9A of the Board's Rules of Practice and Procedure, the names and municipal addresses of the landowners have been removed. A non-redacted version of the list will be filed with the Board Secretary. Please note that the client ID numbers listed in the current line list do not correlate with the item numbers included in the Mailing Line List included at Schedule D to the EWT Project December 20, 2013 Monthly Report. Although the PIN numbers correlate, the line list appended to this Monthly Report represents an updated and more comprehensive line list for the EWT Project and should be used for reference purposes going forward. While components of landowner notification materials were previously filed as part of the November 21, 2013, January 22, and April 22, 2014 EWT Project Monthly Reports, for ease of reference and for the convenience of the Board, please find attached at Schedule B a complete set of the suite of notification materials provided as appropriate in initiating negotiations and discussions with landowners.
- 19. In respect of the outstanding milestones, activity is currently on track to achieve the relevant milestones in accordance with the Board approved target dates.

Issues/Risks/Mitigation Summary

20. This section of NextBridge's monthly report provides a summary of risks and issues that have arisen during development work, including discussion on potential impact of any such developments on schedule, cost or scope, and of options for mitigating or eliminating the risk or issue.



21. There are no risks or issues that have arisen during development work to date in respect of which NextBridge has identified an impact on its development schedule, cost or scope of work.



Attachments to NextBridge Monthly Report

Schedule A

Milestone 12: Commence negotiations or discussions with all landowners and permitting agencies – proof of completion, landowner component

Current Line List indicating Date Initial Landowner Notification Completed

NEXTBRIDGE

Client: NextBrüge
Project: East-West Tie (14-0172)
Project Coordinator: Dan Babcock
Field Manager: Georgio Panici
Date: 6/18/2014

CanACRE

NextBridge - East-West Tie Date Initial Landowner Notification Completed

INTEREST	Directly Affected	Directly Affected	Directly	Directly Affected	Directly Affected
ROUTE TYPE	Reference	Reference	Reference	Reference	Reference
CONTACT TYPE OF NOTIFICATION	Mailout	Mailout	Mailout	Mailout	Mailout
DATE INITIAL NOTIFICATION MAILED			24-Mar-14	24-Mar-14	24-Mar-14
LEGAL DESCRIPTION	SRO PT MINING LOCATION 7-E WHITE'S SURVEY MACGREGOR PT 2 PAR3S6 EXCEPT PT 8 SSR13175 TOGETHER WITH AN EASEMENT OVER PT LT 3 CON 7 DORION PTS 4, 5, 9 & 10 ON 55R13119 UNTIL 2031/12/12 AS IN TY113135 MUNICIPALITY OF SHUNIAH	PT MINING LOCATION 7-E WHIFE'S SURVEY MACGREGOR PT 8 SSR13175 TOGETHER WITH AN EASEMENT OVER PT LT 3 CON 7 DORION PTS 4, 5, 9 & 10 ON 24-Mar-14 SSR13119 UNTIL 2031/12/12 AS IN TY113135 MUNICIPALITY OF SHUNIAH	PCL 7841 SECTBF SRO; PT MINING LOCATION 9E WHITE'S SURVEY MACGREGOR; PT MINING LOCATION 10E WHITE'S SURVEY MACGREGOR PT 1 & 2 LPA77597; PCL 9202 SECTBF SRO; PT MINING LOCATION 8-E MACGREGOR PT 3 LPA77597; PCL 14105 SECTBF SRO; PT MINING LOCATION 7E WHITE'S SURVEY MACGREGOR PT 4 LPA77597; SHUNIAH	PT MINING LOCATION 7-E WHITE'S SURVEY MACGREGOR PT 7 SSR13175 TOGETHER WITH AN EASEMENT OVER PT LT 3 CON 7 DORION PTS 4, 5, 9 & 10 CN SSR13119 UNTIL 2031/12/12 AS IN TY11313S MUNICIPALITY OF SHUNIAH	SRO PT MINING LOCATION 7-E WHITE'S SURVEY MACGREGOR PT 1 PAR356 EXCEPT PT 7 S5R13175 TOGETHER WITH AN EASEMENT OVER PT LT 3 CON 7 DORION PTS 4, 5, 9 & 10 ON 55R13119 UNTIL 2031/12/12 AS IN TY113135 MUNICIPALITY OF SHUNIAH
LANDOWNER CONTACT					
LANDOWNER NAME					
NIA	624960699	624960698	624960471	624960697	624960696
CLIENTID	EWT1001	EWT1002	EWT1003	EWT1004	EWT1005

INTEREST	Directly Affected	Directly Affected	Directly Affected	Directly Affected	Directly Affected	Directly Affected	Directly Affected	Directly Affected	Directly Affected
ROUTE TYPE	Reference	Reference	Reference	Reference	Reference	Reference	Reference	Reference	Reference
CONTACT TYPE OF NOTIFICATION	Mailout	Mailout	Mailout	Mailout	Mailout	Mailout	Mailout	Mailout	Mailout
DATE INITIAL NOTIFICATION MAILED	24-Mar-14	24-Mar-14	24-Mar-14	24-Mar-14	24-Mar-14	24-Mar-14	24-Mar-14	24-Mar-14	24-Mar-14
LANDOWNER NAME LANDOWNER CONTACT LEGAL DESCRIPTION	PT MINING LOCATION 20E MILES SURVEY MACGREGOR AS IN PTA131057; SHUNIAH	PT MINING LOCATION 20E MILES SURVEY MACGREGOR SRO AS IN TBR428011; SHUNIAH	NW1/4 SEC 13 CON C MACGREGOR; SW SUBDIVISION SEC 13 CON C MACGREGOR; NE1/4 SEC 14 CON C MACGREGOR; PT SW1/4 LYING N OF S41 1/2 ACS SEC 14 CON C MACGREGOR; S 41 1/2 ACR SEC 14 CON C MACGREGOR; S 11 1/2 ACR SEC 14 CON C MACGREGOR; S 11 1/2 ACR SEC 14 CON C MACGREGOR; S 11 1/2 ACR SEC 14 CON C MACGREGOR; NE ACR SEC 14 CON C MACGREGOR; NW SUBDIVISION SEC 13 CON D MACGREGOR; NW SUBDIVISION SEC 14 CON D MACGREGOR; NW SUBDIVISION SEC 14 CON D MACGREGOR; NW SUBDIVISION SEC 14 CON D MACGREGOR; NE SUBDIVISION SEC 14 CON D MACGREGOR SRO; MINING LOCATION 17F MCNABB'S SURVEY MACGREGOR; MINING LOCATION 19F MCNABB'S SURVEY MACGREGOR; MACGREGOR; MINING LOCATION 19F MCNABB'S SURVEY MACGREGOR; MACGREGOR; MINING LOCATION 19F MCNABB'S SURVEY MACGREGOR PTA12072; S/T MCG3987, PTA134527, TBR291091, TBR376860; SHUNIAH	NW1/4 SEC 13 CON C MACGREGOR; SW SUBDIVISION SEC 13 CON C MACGREGOR; NE1/4 SEC 14 CON C MACGREGOR; PT SW1/4 LYING N OF S41 1/2 ACS SEC 14 CON C MACGREGOR; S 41 1/2 ACR SEC 14 CON C MACGREGOR; ST 14/2 ACR SEC 14 CON C MACGREGOR; ST 11/2 ACR SEC 14 CON C MACGREGOR; ST 11/2 ACR SEC 14 CON C MACGREGOR; ST 11/2 ACR SEC 14 CON C MACGREGOR; NW SUBDIVISION SEC 13 CON D MACGREGOR; NW SUBDIVISION SEC 14 CON D MACGREGOR; NE SUBDIVISION SEC 14 CON D MACGREGOR; NE SUBDIVISION SEC 14 CON D MACGREGOR; NE SUBDIVISION SEC 14 CON D MACGREGOR SEC SUBDIVISION SEC 14 CON D MACGREGOR SEC SUBDIVISION SEC 14 SON D MACGR	N SUBDIVISION OF MINING LOCATION 16E MCNABB'S SURVEY MACGREGOR SRO; SHUNIAH	PT S1/2 MINING LOCATION 15E H. WHITE SURVEY MACGREGOR PT 2, 4, 6, 8, 14 SRO 10, 12 PTA122175; PT N SUBDIVISION OF MINING LOCATION 14E & 15E WHITE SURVEY MACGREGOR SRO AS IN TBR320318 N OF RAILWAY; S/T PTA131010; SHUNIAH EXCEPT FORFEITED MINING RIGHTS, IF ANY	NW1/4 SEC 13 CON B MACGREGOR SRO; SW1/4 SEC 13 CON B MACGREGOR SRO; MINING LOCATION 1H I. I. REED SURVEY MACGREGOR SRO; MINING LOCATION 2H I. L. REED SURVEY MACGREGOR SRO; MINING LOCATION 4H I. L. REED SURVEY MACGREGOR SRO; PT MINING LOCATION 5H I. L. REED SURVEY MACGREGOR SRO AS IN TBR428010; SHUNIAH	MINING LOCATION 17Z MILES SURVEY MACGREGOR EXCEPT PTA121988 AND PT 2, 55R13185; 5/T PTA134527; SHUNIAH	PT MINING LOCATION 162 MILES SURVEY MACGREGOR SRO AS IN TBR317780 N OF LAKEHEAD EXPRESSWAY; S/T PTA131011; SHUNIAH
PIN	624960472	624960473	624960008	624960718	624960566	624960546	624960606	624960675	624960019
CLENT ID	EWT1006	EWT1007	EWT1008	EWT1009	EWT1010	EWT1011	EWT1012	EWT1013	EWT1014

INTEREST	Directly Affected	Directly Affected	Directly Affected	Directly Affected	Directly Affected	Adjacent	Adjacent	Adjacent	Adjacent	Adjacent	Adjacent	Adjacent	Adjacent	Adjacent	Adjacent
ROUTE TYPE	Reference	Reference	Reference	Reference	Reference	Reference	Reference	Reference	Reference	Reference	Reference	Reference	Reference	Reference	Reference
CONTACT TYPE OF NOTIFICATION	Mailout	Mailout	Mailout	Mailout	Mailout	Mailout	Mailout	Mailout	Mailout	Mailout	Mailout	Mailout	Mailout	Mailout	Mailout
DATE INITIAL NOTIFICATION MAILED	24-Mar-14	24-Mar-14	24-Mar-14	24-Mar-14	24-Mar-14	24-Mar-14	24-Mar-14	24-Mar-14	24-Mar-14	24-Mar-14	24-Mar-14	24-Mar-14	24-Mar-14	24-Mar-14	24-Mar-14
LANDOWNER NAME LANDOWNER CONTACT LEGAL DESCRIPTION	PT MINING LOCATION 18Z MILES SURVEY MACGREGOR SRO S OF CPR; S/T PTA140933; SHUNIAH	PT MINING LOCATION SA HART'S SURVEY MACGREGOR N OF LAKEHEAD EXPRESSWAY; PT MINING LOCATION 4A HART'S SURVEY MACGREGOR PT 2-4 SSR7697; S/T PTA130998, PTA134527; SHUNIAH	51/2 SUBDIVISION OF MINING LOCATION 4B MCNABB'S SURVEY MACGREGOR; S/T PTA134527; SHUNIAH EXCEPT FORFEITED MINING RIGHTS, IF ANY	PT MINING LOCATION 2B S 160 ACRES MCNABB'S SURVEY MACGREGOR EXCEPT PTS 1-3, TY97613; PT MINING LOCATION 3B S1/2 MCNABB'S SURVEY MACGREGOR AS IN TBR422020; S/T PTA131001, PTA133141; SHUNIAH	MINING LOCATION 3B N1/2 SCOTT'S SURVEY MACGREGOR; PT MINING LOCATION 2B N SUBDIVISION SCOTT'S SURVEY MACGREGOR AS IN MC16498 EXCEPT PT 5, 55R2339 & PT 1, 55R12404 & PT 1 55R13109; 5/T PTA134527 MUNICIPALITY OF SHUNIAH	PCL 11543 SEC TBF SRO; PT MINING LOCATION 7-E WHITE'S SURVEY MACGREGOR AS IN LPA54968; S/T LPA38479; SHUNIAH	PCL 10742 SEC TBF SRO; PT MINING LOCATION 7-E WHITE'S SURVEY MACGREGOR AS IN LPA48515; S/T LPA39244; SHUNIAH	PCL 13478 SEC TBF SRO; PT MINING LOCATION 7-E WHITE'S SURVEY MACGREGOR PT 1, 2 & 3 PAR41; S/T LPA39244; SHUNIAH	PCL 16154 SEC TBF SRO; PT MINING LOCATION 7-E WHITE'S SURVEY MACGREGOR PT 1, 55R1330; SHUNIAH	PCL 14792 SEC TBF SRO; PT MINING LOCATION 7-E MACGREGOR PT 23 TO 29 PAR 468 EXCEPT PT 1, SSR1330; S/T PT 25 & 26 PAR468 AS IN LPA90111; S/T LP 38 477; SHUNIAH	PCL 14855 SEC TBF SRO; PT MINING LOCATION 7-E WHITE'S SURVEY MAGGREGOR PT 30 PAR468; SHUNIAH	PCL 14856 SEC TBF SRO; PT MINING LOCATION 7-E WHITE'S SURVEY MACGREGOR PT 19, 20, 21 & 22 PAR468; S/T PT 21 PAR468 AS IN LPA90111; S/T LPA39119; SHUNIAH	PCL 13566 SEC TBF SRO; PT MINING LOCATION 7-E WHITE'S SURVEY MACGREGOR PT 9 PARS97; SHUNIAH	PCL 363 SEC TBEF SRO; PT MINING LOCATION 7-E WHITE'S SURVEY MACGREGOR PT 15-18 PAR468, S/T PT 16 PAR468 AS IN LPA90111; S/T LPA39119;	PCL 23970 SEC TBF SRO; PT MINING LOCATION 7-E WHITE'S SURVEY MACGREGOR PT 8, PAR597; T/W PT 16 PAR 468 AS IN LPA90111; SHUNIAH
NIA	624960020	624960206	624960205	624950641	624950675	624960060	624960061	624960062	624960063	624960064	624960065	624960067	624960066	624960069	624960068
CLIENTID	EWT1015	EWT1016	EWT1017	EWT1018	EWT1019	EWT1077	EWT1078	EWT1079	EWT1080	EWT1081	EWT1082	EWT1083	EWT1084	EWT1085	EWT1086

INTEREST	Adjacent	Adjacent	Adjacent	Adjacent	Adjacent	Adjacent	Adjacent	Adjacent	Adjacent	Adjacent	Adjacent	Adjacent	Adjacent
ROUTE TYPE	Reference	Reference	Reference	Reference	Reference	Reference	Reference	Reference	Reference	Reference	Reference	Reference	Reference
CONTACT TYPE OF NØTIFICATION	Mailout	Mailout	Mailout	Mailout	Mailout	Mailout	Mailout	Mailout	Mailout	Mailout	Mailout	Mailout	Mailout
DATE INITIAL NOTIFICATION MAILED		24-Mar-14	24-Mar-14	24-Mar-14	24-Mar-14 h	24-Mar-14	24-Mar-14	24-Mar-14 N	24-Mar-14 N	24-Mar-14	24-Mar-14	24-Mar-14	24-Mar-14
LEGAL DESCRIPTION	PCL 14845 SEC TBF SRO; PT MINING LOCATION 7-E WHITE'S SURVEY MACGREGOR PT 13 & 14 PAR468; 5/T PT 14 PAR468 AS IN LPA90111; 5/T LPA39127; SHUNIAH	PCL 26990 SEC TBF SRO; PT MINING LOCATION 7E MACGREGOR PT 1, SSR11762; SHUNIAH	PCL 10783 SEC TBF SRO; PT MINING LOCATION 7E WHITE'S SURVEY MACGREGOR PT 2 S5R11762; SHUNIAH	PCL 14875 SEC TBF SRO; PT MINING LOCATION 7-E WHITE'S SURVEY MACGREGOR PT 11 & 12 PAR468; S/T PT 12 PAR468 AS IN LPA90111; S/T LPA39127; SHUNIAH	PCL 11937 SEC TBF SRO; PT MINING LOCATION 7-E WHITE'S SURVEY MACGREGOR PT 6 PARS97; SHUNIAH	PCL 14844 SEC TBF SRO; PT MINING LOCATION 7-E WHITE'S SURVEY MACGREGOR PT 9 & 10 PARA68; S/T LPA38478; SHUNIAH	PCL 14539 SEC TBF SRO; PT MINING LOCATION 7-E WHITE'S SURVEY MACGREGOR PT 5 PARS97; SHUNIAH	PCL 14868 SEC TBF SRO; PT MINING LOCATION 7-E WHITE'S SURVEY MACGREGOR PT 7 & 8 PAR468; SHUNIAH	PCL 16239 SEC TBF SRO; PT MINING LOCATION 7-E WHITE'S SURVEY MACGREGOR PT 4 PAR597; SHUNIAH	PCL 19 SEC TBEF SRO; PT MINING LOCATION 7-E WHITE'S SURVEY MACGREGOR PT 3-6 PAR468; S/T LPA38480; SHUNIAH	PCL 15949 SEC TBF SRO; PT MINING LOCATION 7-E WHITE'S SURVEY MACGREGOR PT 2 & 3 PAR597; SHUNIAH	PCL 455 SEC TBEF SRO; PT MINING LOCATION 7-E WHITE'S SURVEY MACGREGOR PT 1 & 2 PAR468; S/T LPA38480; SHUNIAH	PCL 23997 SEC TBF SRO; PT MINING LOCATION 7-E WHITE'S SURVEY MACGREGOR PT 1 PARS97; SHUNIAH
LANDOWNER NAME LANDOWN													
PIN	624960072	624960071	624960070	624960074	624960073	624960076	624960075	624960078	624960077	624960080	624960079	624960082	624960081
CLIENTID	EWT1087	EWT1088	EWT1089	EWT1090	EWT1091	EWT1092	EWT1093	EWT1094	EWT1095	EWT1096	EWT1097	EWT1098	EWT1099

100000000000000000000000000000000000000		T				7		
INTEREST	Adjacent	Adjacent	Adjacent	Adjacent	Adjacent	Adjacent	Adjacent	Adjacent
ROUTE TYPE	Reference	Reference	Reference	Reference	Reference	Reference	Reference	Reference
CONTACT TYPE OF NOTIFICATION	Mailout	Mailout	Mailout	Mailout	Mailout	Mailout	Mailout	Mailout
DATE INITIAL NOTIFICATION MAILED	24-Mar-14	24-Mar-14	24-Mar-14	24-Mar-14	24-Mar-14	24-Mar-14	26-Mar-14	
LANDOWNER CONTACT LEGAL DESCRIPTION	>PCL 14702 SEC TBF; PT MINING LOCATION 7-E WHITE'S SURVEY MACGREGOR PT 1-3 PAR357; SAVING AND EXCEPTING THE BLACK BAY RD AS LOCATED ACROSS SAID LANDS & RESERVING ALSO TO ONE CUVER ADAMS, ALL ORES OR MINERALS OF WHATEVER KIND OR NATURE ARREADY FOUND OR WHICH MAY BE HEREAFTER FOUND IN, ON OR UNDER THE ABOVE DESCRIBED LANDS AND PREMISES, WITH FULL LIBERTY OF INGRESS, EGRESS AND REGRESS AT ALL TIME FOR THE CALLE CUVIER ADAMS, HIS SERVANTS, WORKING AWAY THE SAID DORS OR MINERALS AND WITH FULL LIBERTY ALSO FOR THE CUVIER ADAMS TO GES OR MINERALS AND WITH FULL LIBERTY ALSO FOR THE CYLER ADAMS TO LAY DOWN, CONSTRUCT AND DEFATE ROADS, TRAMWAY'S AND AFRIAL CABLE LINES IN UPON ON WITH FULL LIBERTY ALSO FOR THE CYLER ADAMS TO LAY DOWN, CONSTRUCT AND DEFATE ROADS, TRAMWAY'S AND AFRIAL CABLE LINES IN UPON ON WITH FULL LIBERTY ALSO FOR ANY OF THEM FOR THE PROPER ADAMS TO LAY DOWN, CONSTRUCT AND DEFATE ROADS, TRAMWAY'S AND AFRIAL CABLE LINES IN UPON ON THE MAY HAVE BEEN FECTED AFTER THE 27TH MAY LIBER PROPER AND SEARCH SECONDUCTED IN SUCH A MANNER AS NOT TO ENDANGER AND WILLING OF THE SAID ORES OR MINERALS SHALL BE CONDUCTED IN SUCH A MANNER AS NOT TO ENDANGER AND ENTERED RAND GENERALLY TO DO AS LITTLE DAMAGE OR THE SAID CARDS OR MINERALS. SHALL BY ROOPER WORKING OF THE SAID CANDS AS SHALL BE CONSISTENT WITH THE PROPER WORKING OF THE SAID CARDS AND PREMISES FOR THE TIME BEING ADEQUATE COMPENSATION FOR ALL DAMAGE OR INJURY WHICH SAID OWNERS OR THEIR TENANTS MAY SUSTAIN BY REASON OF THE WORKING OF THE SAID ORES OR MINERALS, OR THE EXERCISE OF ANY OF THE LIBERTIES OR PRIVILEGES HERINGES FOUT; SHUNIAH TOGETHER WITH AN BASEMENT OVER PTLT 3 CON 7 DORION PTS 4, 5, 9 & 10 ON SSR131319 UNTIL 2031/12/12 AS IN TY113135.	PT MINING LOCATION 6E WHITE'S SURVEY MACGREGOR; SHUNIAH	PT MINING LOCATION 7E H. WHITE SURVEY MACGREGOR; PT MINING LOCATION 8E H. WHITE SURVEY MACGREGOR; PT MINING LOCATION 9E H. WHITE SURVEY MACGREGOR; PT MINING LOCATION 10E H. WHITE SURVEY MACGREGOR AS IN MCG	PT MINING LOCATION 6E WHITE'S SURVEY MACGREGOR SRO, PT 2 55R4851 EXCEPT PT 6, 55R13175, 5/T & T/W TBR245903 (PARTIALLY RELEASED BY TY124627) SHUNIAH	PT MINING LOCATION 6E WHITE'S SURVEY MACGREGOR SRO, PT 6 SSR13175; SHUNIAH	->PT MINING LOCATION 1 H. P. SAVIGNY'S SURVEY MACGREGOR AS IN PT 2, PTA119942, PT 5, 7, SSR9702 SRO, PT 2, 3, TBR362073 SRO, PT MINING LOCATION 2 H. P. SAVIGNY'S SURVEY MACGREGOR AS IN PT 3, PTA120942, PT 1, PTA120776, PT 4 SSR9702 SRO, PT 1 TBR362073 SRO, PT MINING LOCATION 3 H. P. SAVIGNY'S SURVEY MACGREGOR AS IN PT 4, PTA119942, PT 1, PTA121865 SRO, PT MINING LOCATION 4 SAVIGNY'S SURVEY MACGREGOR PT 2, PTA121865 SRO, PT MINING LOCATION 6E WHITE'S SURVEY MACGREGOR PT 3, 4, PTA121865 SRO AKA TRANS - CANADA HWY NO 17 & LAKEHEAD EXPRESSWAY; SHUNIAH EXCEPT FORFEITED MINING RIGHTS, IF ANY>	PT MINING LOCATION 3 H. P. SAVIGNY'S SURVEY MACGREGOR SRO, PTS 1 AND 2 55R13175; PT MINING LOCATION 4 SAVIGNY'S SURVEY MACGREGOR SRO, 26-Mar-14	PT MINING LOCATION 3 H. P. SAVIGNY'S SURVEY MACGREGOR SRO; PT MINING LOCATION 4 SAVIGNY'S SURVEY MACGREGOR SRO AS IN MCG2104 NORTH 24-Mar-14 OF LAKEHEAD EXPRESSWAY EXCEPT PTS 1, 2 & 3, 55R13175; 5/T PTA134820; SHUNIAH
LANDOWNER NAME								
PIN	624960083	625060228	624960465	625060452	625060451	625060309	625060453	625060454
CLIENT ID	EW71100	EWT1112	EWT1113	EWT1114	EWT1115	EWT1116	EWT1117	EWT1118

INTEREST	Adjacent	Adjacent	Adjacent	Adjacent	Adjacent	Adjacent	Adjacent	Adjacent	Adjacent	Adjacent
ROUTE TYPE	Reference Ac	Reference	Reference Ad	Reference Ad	Reference Ad	Reference	Reference Ad	Reference Ad	Reference Ad	Reference Ad
CONTACT TYPE OF NOTIFICATION	Mailout	Mailout	Mailout	Mailout	Mailout	Mailout	Mailout	Mailout	Mailout	Mailout Re
DATE INITIAL CONTINUE CONTINUED	24-Mar-14 M.	24-Mar-14 Mi	26-Mar-14 Mi	24-Mar-14 Ma	24-Mar-14 Ma	24-Mar-14 Mt	24-Mar-14 Ma	24-Mar-14 M≅	24-Mar-14 Ma	24-Mar-14 Ma
LANDOWNER NAME LANDOWNER CONTACT LEGAL DESCRIPTION	PCL 19333 SEC TBF SRO; PT MINING LOCATION 8-E MACGREGOR; PT MINING LOCATION 9-E WHITE'S SURVEY MACGREGOR; PT MINING LOCATION 10-E 24.	PCL 19333 SEC TBF SRO; PT MINING LOCATION 8-E MACGREGOR; PT MINING LOCATION 9-E WHITE'S SURVEY MACGREGOR; PT MINING LOCATION 10-E 24.	PART OF MINING LOCATION 18E MCNABB'S SURVEY MACGREGOR, PT 2 SSR13186; PART OF MINING LOCATION 19E MCNABB'S SURVEY MACGREGOR, PT 1 26-	PT MINING LOCATION 18E MCNABB'S SURVEY MACGREGOR PT 1 SSR1022S EXCEPT PT 2 SSR12068 BEING MACGREGOR RD & PT 5 SSR13186 MUNICIPALITY OF SHUMIAH	PT S PT MINING LOCATION 16E MCNABB'S SURVEY MACGREGOR SRO MUNICIPALITY OF SHUNIAH	>PT MINING LOCATION 11E H. WHITE SURVEY MACGREGOR PT 6 - 9 PTA120742; PT S PT MINING LOCATION 15E MCNABB'S SURVEY MACGREGOR SRO PT 4 PTA120742; PT S1230818 & PT 1 PTA1207413 & PT 1 PTA120742; PT S122063; PT S1/2 MINING LOCATION 15E H. WHITE SURVEY MACGREGOR PT 1, 3 - 5, 8 & 9 SRO & PT 2, 6 & 7 PTA121988 & PT 1 PTA1207113 & PT 1 55R12069; PT S1/2 MINING LOCATION 14E H. WHITE SURVEY MACGREGOR SRO PT 11 & 12 PTA121988; PT MINING LOCATION 52 SAVIGNY'S SURVEY MACGREGOR SRO PT 13 & 14 PTA121988; PT MINING LOCATION 15Z MILES SURVEY MACGREGOR SRO PT 15 PTA121989; MINING LOCATION 16Z MILES SURVEY MACGREGOR SRO PT 15 PTA121989; MINING LOCATION 4A HART'S SURVEY MACGREGOR AS IN PTA121989; PT MINING LOCATION 4A HART'S SURVEY MACGREGOR AS IN PTA121989; PT MINING LOCATION 4A HART'S SURVEY MACGREGOR AS IN PTA121980; PT MINING ROLATION 5A HART'S SURVEY MACGREGOR AS IN PTA121989; PT MINING ROLATION 5A HART'S SURVEY MACGREGOR AS IN PTA121980; PT MINING ROLATION 5A HART'S SURVEY MACGREGOR AS IN PTA121980; PT MINING ROLATION 5A HART'S SURVEY MACGREGOR AS IN PTA121980; PT MINING ROLATION 5A HART'S SURVEY MACGREGOR AS IN PTA121980; PT MINING ROLATION 5A HART'S SURVEY MACGREGOR AS IN PTA121980; PT MINING ROLATION 5A HART'S SURVEY MACGREGOR AS IN PTA121980; PT MINING ROLATION 5A HART'S SURVEY MACGREGOR AS IN PTA121980; PT MINING ROLATION 5A HART'S SURVEY MACGREGOR AS IN PTA121980; PT MINING ROLATION 5A HART'S SURVEY MACGREGOR AS IN PTA121980; PT MINING ROLATION 5A HART'S SURVEY MACGREGOR AS IN PTA121980; PT MINING ROLATION 5A HART'S SURVEY MACGREGOR AS IN PTA121980; PT MINING ROLATION 5A HART'S SURVEY MACGREGOR AS IN PTA121980; PT MINING ROLATION 5A HART'S SURVEY MACGREGOR AS IN PTA121980; PT MINING ROLATION 5A HART'S SURVEY MACGREGOR AS IN PTA121980; PT MINING ROLATION 5A HART'S SURVEY FOR THE THE MINING ROLATION 5A PTA121980 THE THE THE THE THE THE THE TH	PT 51/2 MINING LOCATION 15E H. WHITE SURVEY MACGREGOR PT 3, 5, 7 SRO 9, & 11 PTA122175; SHUNIAH EXCEPT FORFEITED MINING RIGHTS, IF ANY 24-	PT N SUBDIVISION OF MINING LOCATION 14E & 15E WHITE SURVEY MACGREGOR; PT 51/2 MINING LOCATION 15E H. WHITE SURVEY MACGREGOR; 24-	PT S1/2 MINING LOCATION 15E H. WHITE SURVEY MACGREGOR AS IN TBR346142 N OF RAILWAY; SHUNIAH	PT 51/2 MINING LOCATION 15E H. WHITE SURVEY MACGREGOR AS IN PTA112738 S OF RAILWAY & N OF PT 7 PTA121988; SHUNIAH
PIN	624969515	624969516	624960678	624960712	624960691	624960018	624960567	624960466	624960563	624960554
CLIENTID	EWT1119	EWT1120	EWT1123	EWT1124	EWT1125	EWT1126	EWT1127	EWT1128	EWT1129	EWT1130

INTEREST TYPE	Adjacent	Adjacent	Adjacent	Adjacent	Adjacent	Adjacent	Adjacent	Adjacent	Adjacent	Adjacent
ROUTE TYPE	Reference	Reference	Reference	Reference	Reference	Reference	Reference	Reference	Reference	Reference
CONTACT TYPE OF NOTIFICATION	Mailout	Mailout	Mailout	Mailout	Mailout	Mailout	Mailout	Mailout	Mailout	Mailout
DATE INITIAL NOTIFICATION MAILED	24-Mar.14 N	24-Mar-14	24-Mar-14 N	24-Mar-14 N	24-Mar-14 N	24-Mar-14 N	24-Mar-14 N	24-Mar-14 N	24-Mar-14 N	24-Mar-14 N
LANDOWNER NAME LANDOWNER CONTACT LEGAL DESCRIPTION	PT 51/2 MINING LOCATION 15E H, WHITE SURVEY MACGREGOR AS IN PTA112738 N OF RAILWAY; SHUNIAH	PT S1/2 MINING LOCATION 15E H. WHITE SURVEY MACGREGOR SRO AS IN TBR420931 (SECONDLY) N OF RAILWAY; SHUNIAH	PT 51/2 MINING LOCATION 14E H. WHITE SURVEY MACGREGOR; PT 51/2 MINING LOCATION 15E H. WHITE SURVEY MACGREGOR SRO AS IN TBR420931 S 24	PT 51/2 MINING LOCATION 14E H. WHITE SURVEY MACGREGOR SRO AS IN TBR223062 SECONDLY, SAVE AND EXCEPT PT 21, SSR13184; SHUNIAH.	PT \$1/2 MINING LOCATION 14E H. WHITE SURVEY MACGREGOR SRO AS IN PTA134669 SECONDLY EXCEPT PT 23 5SR13184 MUNICIPALITY OF SHUNIAH	PT N SUBDIVISION OF MINING LOCATION 14E & 15E WHITE SURVEY MACGREGOR SRO AS IN TBR320318 S OF RAILWAY; SHUNIAH EXCEPT FORFEITED AINING RIGHTS, IF ANY	SURFACE RIGHTS ONLY PT MINING LOCATION 52 SAVIGNY'S SURVEY MACGREGOR PT 1, 5SR13185; SHUNIAH	SURFACE RIGHTS ONLY PT MINING LOCATION SZ SAVIGNY'S SURVEY MACGREGOR AS IN TBR423831 EXCEPT EASEMENT THEREIN & EXCEPT PT 1, 55R13185, S/T MCG2988; SHUNIAH	PT MINING LOCATION 52 SAVIGNY'S SURVEY MACGREGOR SRO AS IN TBR341980; S/T MCG2988; SHUNIAH	PT MINING LOCATION 5Z SAVIGNY'S SURVEY MACGREGOR SRO AS IN TBRA31241; S/T MCG2988; SHUNIAH
NIG	624960553	624960547	624960548	624960665	624960645	624960545	624960656	624960657	624960501	624960502
CLIENT ID	EWT1131	EWT1132	EWT1133	EWT1134	EWT1135	EWT1137	EWT1138	EWT1139	EWT1140	EWT1141

INTEREST TYPE	Adjacent	Adjacent	Adjacent	Adjacent	Adjacent	Adjacent	Adjacent	Adjacent	Adjacent	Adjacent	Adjacent	Adjacent	Adjacent	Adjacent
ROUTE TYPE	Reference	Reference	Reference	Reference	Reference	Reference	Reference	Reference	Reference	Reference	Reference	Reference	Reference	Reference
CONTACT TYPE OF NOTIFICATION	Mailout	Mailout	Mailout	Mailout	Mailout	Mailout	Mailout	Mailout	Mailout	Mailout	Mailout	Mailout	Mailout	Mailout
DATE INITIAL NOTIFICATION MAILED	24-Mar-14	24-Mar-14	24-Mar-14	24-Mar-14	26-Mar-14	24-Mar-14	24-Mar-14	24-Mar-14 h	24-Mar-14 N	24-Mar-14 N	24-Mar-14	24-Mar-14 N	24-Mar-14 N	24-Mar-14 N
LANDOWNER NAME LANDOWNER CONTACT LEGAL DESCRIPTION	MINING LOCATION 172 MILES SURVEY MACGREGOR, PT 2 55R-13185; MUNICIPALITY OFSHUNIAH	PT MINING LOCATION 16Z MILES SURVEY MACGREGOR AS IN PTA128891; S/T TBR143605; SHUNIAH	PT MINING LOCATION 162 MILES SURVEY MACGREGOR SRO AS IN TBR317780 S OF LAKEHEAD EXPRESSWAY; SHUNIAH	MINING LOCATION 3H I. L. REED SURVEY MACGREGOR; SHUNIAH	PT MINING LOCATION 192 MILES SURVEY MACGREGOR AS IN TBR357838 EXCEPT MINING RIGHTS AS IN TY61258; S/T DEBTS IN TBR314180; S/T EXECUTION 09-00111, IF ENFORCEABLE; S/T EXECUTION 95-00607, IF ENFORCEABLE; SHUNIAH	PT MINING LOCATION 192 MILES SURVEY MACGREGOR AS IN TBR225441; THUNDER BAY	SW1/4 SEC 11 CON B MACGREGOR; SE1/4 SEC 11 CON B MACGREGOR; MINING LOCATION 5B MCNABB'S SURVEY MACGREGOR; N SUBDIVISION OF MINING LOCATION 4B MCNABB'S SURVEY MACGREGOR; SHUNIAH EXCEPT FORFEITED MINING RIGHTS, IF ANY	MINING LOCATION 202 MILES SURVEY MACGREGOR; MINING LOCATION 212 MILES SURVEY MACGREGOR; SHUNIAH	PT MINING LOCATION 182 MILES SURVEY MACGREGOR SRO N OF CPR; SHUNIAH	PT MINING LOCATION 182 MILES SURVEY MACGREGOR; SHUNIAH	PT MINING LOCATION 3A HARTS SURVEY MACGREGOR AS IN TBR270136; SHUNIAH	PT NE1/4 SEC 9 CON B MACGREGOR AS IN MCG1478; SHUNIAH EXCEPT FORFEITED MINING RIGHTS, IF ANY	PT NE1/4 SEC 9 CON B MACGREGOR AS IN TBR38S107; SHUNIAH EXCEPT FORFEITED MINING RIGHTS, IF ANY	PT MINING LOCATION 2B N SUBDIVISION SCOTT'S SURVEY MACGREGOR MUNICIPALITY OF SHUNIAH
NId	624960674	624960015	624960017	624960009	624960013	624960012	624960202	624960021	624960468	624960467	624950085	624950054	624950055	624950662
CLIENTID	EWT1143	EWT1144	EWT1145	EWT1147	EWT1148	EWT1149	EWT1150	EWT1151	EWT1152	EWT1153	EWT1154	EWT1155	EWT1156	EWT1157

Η-												T
INTEREST	Adjacent	Directly Affected	Directly Affected	Directly Affected	Directly Affected	Directly Affected	Directly Affected	Directly Affected	Directly Affected	Directly Affected	Directly Affected	Directly Affected
ROUTE TYPE	Reference	Reference	Reference	Reference	Reference	Reference	Reference	Reference	Reference	Reference	Reference	Reference
CONTACT TYPE OF NOTIFICATION	Mailout	Mailout	Mailout	Mailout	Mailout	Mailout	Mailout	Mailout	Mailout	Mailout	Mailout	Mailout
DATE INITIAL NOTIFICATION MAILED	24-Mar-14	24-Mar-14	24-Mar-14	24-Mar-14	24-Mar-14	24-Mar-14	24-Mar-14	24-Mar-14	24-Mar-14	24-Mar-14	24-Mar-14	24-Mar-14
LANDOWNER CONTACT LEGAL DESCRIPTION	PT S1/2 MINING LOCATION 1SE H. WHITE SURVEY MACGREGOR SRO PT 13 PTA122175; SHUNIAH EXCEPT FORFEITED MINING RIGHTS, IF ANY	PT NE1/4 SEC 9 CON B MACGREGOR SRO AS IN TBR423144; S/T PTA131002; SHUNIAH	PT NW PT SEC 8 CON B MACGREGOR SRO AS IN MCG1644; S/T PTA134527; SHUNIAH	SW1/4 SEC 8 CON A MACGREGOR S OF THE CANADIAN PACIFIC RAILWAY; S/T PTA134683; SHUNIAH EXCEPT FORFEITED MINING RIGHTS, IF ANY	PT MINING LOCATION 11 MCKENZIE RIVER HERRICK'S SURVEY MACGREGOR SRO AS IN TBR408146; S/T PTA131000; SHUNIAH EXCEPT FORFEITED MINING RIGHTS, IF ANY	PT MINING LOCATION 8 MCKENZIE RIVER HERRICK'S SURVEY MACGREGOR; PT MINING LOCATION 11 MCKENZIE RIVER HERRICK'S SURVEY MACGREGOR AS IN TBR166938; S/T MCG4038, MCG4039, PTA130999, TBR291127; SHUNIAH EXCEPT 2 FORFEITED MINING RIGHTS, IF ANY	MINING LOCATION 8 MCKENZIE RIVER HERRICK'S SURVEY MACGREGOR EXCEPT TBR240239, MCG4235 & TBR250612; S/T MCG3986, MCG4351, PTA135723, TBR291091; SHUNIAH EXCEPT FORFEITED MINING RIGHTS, IF ANY	MINING LOCATION K7 WARRENS SURVEY MACGREGOR; PT MINING LOCATION 16B N OF LT 15 MCNABB'S SURVEY MACGREGOR AS IN TBR414891; S/T ACG4003, PTA131517, TBR291944; SHUNIAH	SW1/4 SEC 6 CON 1 MACGREGOR; S/T MCG4065, PTA131003, TBR292731; SHUNIAH EXCEPT FORFEITED MINING RIGHTS, IF ANY	NE1/4 SUBDIVISION SEC 6 CON 1 MACGREGOR; S/T PTA133140, TBR208628; SHUNIAH	NW SUBDIVISION SEC 5 CON 1 MACGREGOR SRO; S/T PTA132223; SHUNIAH	>SW1/4 NE SUBDIVISION SEC 6 CON 2 MACGREGOR; E1/2 NE SUBDIVISION SEC 6 CON 2 MACGREGOR; SW1/4 NW SUBDIVISION SEC 5 CON 2 MACGREGOR. SE1/4 NE1/4 SEC 5 CON 2 MACGREGOR. SE SUBDIVISION SEC 5 CON 2 MACGREGOR SEC) E1/2 NW SUBDIVISION SEC 5 CON 2 MACGREGOR EXCEPT RAILWAY; SW SUBDIVISION SEC 5 CON 2 MACGREGOR EXCEPT RAILWAY; SW SUBDIVISION SEC 5 CON 2 MACGREGOR EXCEPT RAILWAY; ST PTA131173, PTA131174, SHUNIAH EXCEPT FORFEITED MINING RIGHTS, IF ANY>
PIN LANDOWINER NAME LANDO	624960565	624950056	624950057	624950027	624950061	624956060	624959503	624950071	624940018	624940017	624940020	624949502
CLIENTID	EWT1158 6249	EWT2001 6249	EWT2002 6249	EWT2003 6249	EWT2004 6249	EWT2005 6249	EWT2006 6249	EWT2007 6249	EWT2008 6249	EWT2009 6249	EWT2010 6249	EWT2011 6249

PIIN LANDOWNER NAME LANDOWNER CONTACT		אכד LEGAL DESCRIPTION	DATE INITIAL NOTIFICATION MAILED	CONTACT TYPE OF NOTIFICATION	F ROUTE TYPE	INTEREST TYPE
624940010	SW1/4 NE SUBDIVISION SEC 5 CON ;	SW1/4 NE SUBDIVISION SEC 5 CON 2 MACGREGOR LYING SE OF RAILWAY; S/T PTA132882; SHUNIAH EXCEPT FORFEITED MINING RIGHTS, IF ANY	24-Mar-14	Mailout	Reference	Directly Affected
NW1/4 SEC 3 CON 2 MACGREGOR SE1/4 SEC 4 CON 2 MACGREGOR; 2 MACGREGOR; SW SUBDIVISION RIGHTS, IF ANY	NW1/4 SEC 3 CON 2 MACGREGOR SE1/4 SEC 4 CON 2 MACGREGOR; 2 MACGREGOR; SW SUBDIVISION RIGHTS, IF ANY	NW1/4 SEC 3 CON 2 MACGREGOR; SW1/4 SEC 3 CON 2 MACGREGOR; NE1/4 SEC 5 CON 1 MACGREGOR; NW SUBDIVISION SEC 4 CON 1 MACGREGOR; SEC 4 CON 2 MACGREGOR; MINING LT B MACGREGOR; LT K20 MACGREGOR; LT K10 MACGREGOR; LT K20 MACGREGOR; LT K20 MACGREGOR; LT K20 MACGREGOR; LY MOST SE OF CPR; NE SUBDIVISION SEC 3 CON 2 MACGREGOR; SW SUBDIVISION SEC 4 CON 2 MACGREGOR; S/T MCG3997, MCG4133, PTA130997, TBR290912; SHUNIAH EXCEPT FORFEITED MINING RIGHTS, IF ANY	24-Mar-14	Mailout	Reference	Directly Affected
624940307	PCL 2685 SEC TBF; SW1/4 OF 9	MACGREGOR; S/T LPA84868; SHUNIAH	24-Mar-14	Mailout	Reference	Directly Affected
PCL 2684 SEC TBF; PT SEC 4	PCL 2684 SEC TBF; PT SEC 4	PCL 2684 SEC TBF; PT SEC 4 CON 3 MACGREGOR AS IN PPA1572; SHUNIAH	24-Mar-14	Mailout	Reference	Directly Affected
PCL 2686 SEC TBF, NW1/4	PCL 2686 SEC TBF, NW1/	PCL 2686 SEC TBF; NW1/4 OF SE SUBDIVISION SEC 4 CON 3 MACGREGOR; S/T LPA84868; SHUNIAH	24-Mar-14	Mailout	Reference	Directly Affected
PCL 2920 SEC TBF, SE PT L	PCL 2920 SEC TBF, SE PT L	PCL 2920 SEC TBF, SE PT LOCATION WD 504 UNSURVEYED TERRITORY AS IN PPA1702; DISTRICT OF THUNDER BAY	24-Mar-14	Mailout	Reference	Directly Affected
CANADIAN PACIFIC RAILN BAY	CANADIAN PACIFIC RAILN BAY	CANADIAN PACIFIC RAILWAY LANDS IN UNSURVEYED TERRITORY BIN TOWNSHIP OF MCTAVISH & TOWNSHIP OF MACGREGOR; DISTRICT OF THUNDER ,	24-Mar-14	Mailout	Reference	Directly Affected
PT SE1/4 SEC 9 CON A M ANY	PT SE1/4 SEC 9 CON A M ANY	PT SE1/4 SEC 9 CON A MACGREGOR; PT SW1/4 SEC 8 CON A MACGREGOR AS IN MCGS40 & MCG1746; SHUNIAH EXCEPT FORFEITED MINING RIGHTS, IF ANY	24-Mar-14	Mailout	Reference	Adjacent
SW1/4 SEC 8 CON A MA	SW1/4 SEC 8 CON A MA	SW1/4 SEC 8 CON A MACGREGOR N OF THE CANADIAN PACIFIC RAILWAY; SHUNIAH EXCEPT FORFEITED MINING RIGHTS, IF ANY	24-Mar-14	Mailout	Reference	Adjacent
PT E1/2 OF NW1/4 SEC	PT E1/2 OF NW1/4 SEC	PT E1/2 OF NW1/4 SEC 8 CON A MACGREGOR AS IN TBR169258 SOUTH OF 55R4112; S/T MCG4033, TBR291131; SHUNIAH	26-Mar-14	Mailout	Reference	Adjacent
PT MINING LOCATION MCG4039, TBR291127,	PT MINING LOCATION MCG4039, TBR291127,	PT MINING LOCATION 11 MCKENZIE RIVER HERRICK'S SURVEY MACGREGOR AS IN TBR416234 N OF THE CANADIAN PACIFIC RAILWAY; S/T MCG4038, MCG4039, TBR291127; SHUNIAH EXCEPT FORFEITED MINING RIGHTS, IF ANY	24-Mar-14	Mailout	Reference	Adjacent

CLENTID	Wa	LANDOWNER HAINE LANDOWNER CONTACT LEGAL DESCRIPTION	DATE INITIAL NOTIFICATION MAILED	CONTACT TYPE OF NOTIFICATION	ROUTE TYPE	INTEREST
EWT2064	624940011	PT N1/2 NE SUBDIVISION SEC 5 CON 2 MACGREGOR AS IN MCG491; SHUNIAH EXCEPT FORFEITED MINING RIGHTS, IF ANY	24-Mar-14	Mailout	Reference	Adjacent
EWT2065	624940372	PT LT K10 MACGREGOR; SHUNIAH	24-Mar-14	Mailout	Reference	Adjacent
EWT2066	624940014	PT LT K10 MACGREGOR LYING NW OF CPR; SHUNIAH	24-Mar-14	Mailout	Reference	Adjacent
EWT2067	624940004	E1/2 OF E1/2 SEC 5 CON 3 MACGREGOR; SHUNIAH	24-Mar-14	Mailout	Reference	Adjacent
EWT2068	624940012	W1/2 NW SUBDIVISION SEC 4 CON 3 MACGREGOR; NW1/4 SW SUBDIVISION SEC 4 CON 3 MACGREGOR SRO LYING NW OF CPR; SHUNIAH	24-Mar-14	Mailout	Reference	AdJacent
EWT2069	624940373	PT NW1/4 SW SUBDIVISION SEC 4 CON 3 MACGREGOR AS IN MCG491; SHUNIAH	24-Mar-14	Mailout	Reference	Adjacent
EWT2070	624940374	PT NW1/4 SW SUBDIVISION SEC 4 CON 3 MACGREGOR SRO LYING SE OF CPR; SHUNIAH	24-Mar-14	Mailout	Reference	Adjacent
EWT2071	624940303	PCL 284S SEC TBF; PT SEC 4 CON 3 MACGREGOR AS IN PPA16SS; SHUNIAH	24-Mar-14	Mailout	Reference	Adjacent
EWT2072	624940306	PCL 3069 SEC TBF; NW1/4 OF SW1/4 SEC 3 CON 3 MACGREGOR; SHUNIAH	24-Mar-14	Mailout	Reference	Adjacent
EWT2076	624950050	PT SE1/4 SEC 9 CON A MACGREGOR PT 1, SSR3448; SHUNIAH	24-Mar-14	Mailout	Reference	Adjacent
EWT2077	624950680	SURFACE RIGHTS ONLY PT MINING LOCATION 1B MCNABB'S SURVEY MACGREGOR MUNICIPALITY OF SHUNIAH	24-Mar-14	Mailout	Reference	Adjacent
EWT3001	625042445	PT MINING LOCATIONS 678 & 688 WEST OF THE TOWNSHIP OF MCTAVISH UNSURVEYED TERRITORY AS IN PTA116286 EXCEPT PT 2 SSR13208, PTS 1,2 & 3 SSR13400, PT 2 SSR13400; DISTRICT OF THUNDER BAY SUBJECT TO AN EASEMENT AS IN PTA131319 SUBJECT TO AN EASEMENT AS IN TBR	3 24-Mar-14	Mailout	Reference	Directly Affected
EWT3003	624910743	PT SW 1/4 SEC 7 CON 8 MCTAVISH AS IN RM1153 EXCEPT EASEMENT THEREIN; PT SW 1/4 SEC 7 CONC 8 MCTAVISH SRO PTS 1, 2, & 3 55R12020, PT 1 55R13208 EXCEPT PT 1 55R13401 SUBJECT TO AN EASEMENT AS IN PTA130904 SUBJECT TO AN EASEMENT AS IN PTA131319 SUBJECT TO A	24-Mar-14	Mailout	Reference	Directly Affected
EWT3004	624910003	PT NE1/4 SEC 7 CON 8 MCTAVISH; PT NW1/4 SEC 7 CON 8 MCTAVISH SRO AS IN TBR156178; S/T PTA129437, TBR359243; SHUNIAH	24-Mar-14	Mailout	Reference	Directly Affected
EWT3005	624880194	S1/2 OF SE1/4 SEC 6 CON 8 MCTAVISH; S1/2 OF SW1/4 SEC 6 CON 7 MCTAVISH; S1/2 OF SW1/4 SEC 6 CON 8 MCTAVISH; S/T PTA139882; SHUNIAH	24-Mar-14	Mailout	Reference	Directly Affected

INTEREST TYPE	Directly Affected	Directly Affected	Directly Affected	Directly Affected	Directly Affected	Adjacent	Adjacent	Adjacent	Adjacent	Adjacent	Adjacent	Adjacent	Adjacent	Adjacent
ROUTE TYPE	Reference	Reference	Reference	Reference	Reference	Reference	Reference	Reference	Reference	Reference	Reference	Reference	Reference	Reference
CONTACT TYPE OF NOTIFICATION	Mailout	Mailout	Mailout	Mailout	Mailout	Mailout	Mailout	Mailout	Mailout	Mailout	Mailout	Mailout	Mailout	Mailout
DATE INITIAL NOTIFICATION MAILED		24-Mar-14	24-Mar-14	24-Mar-14	24-Mar-14	24-Mar-14	24-Mar-14	24-Mar-14	24-Mar-14	24-Mar-14	24-Mar-14	24-Mar-14	24-Mar-14	24-Mar-14
LANDOWNER NAME LANDOWNER NAME LEGAL DESCRIPTION	N1/2 OF SW1/4 SEC 6 CON 7 MCTAVISH; S/T PTA134527; SHUNIAH EXCEPT FORFEITED MINING RIGHTS, IF ANY	51/2 OF NE1/4 SEC 6 CON 7 MCTAVISH; S/T PTA134527; SHUNIAH	E1/2 OF SW1/4 SEC 4 CON 5 MCTAVISH EXCEPT MINING RIGHTS AS IN TV61258; SHUNIAH; S/T PTA128516;	E1/2 OF NE1/4 SEC 1 CON 5 MCTAVISH; E1/2 OF SE1/4 SEC 1 CON 5 MCTAVISH; SW1/4 SEC 1 CON 4 MCTAVISH; E1/2 OF SE1/4 SEC 2 CON 5 MCTAVISH; E1/2 OF SW1/4 SEC 3 CON 5 MCTAVISH; W1/2 OF SW1/4 SEC 3 CON 4 MCTAVISH; E1/2 NW1/4 SEC 2 CON 4 MCTAVISH; E1/2 OF SW1/4	N1/2 SEC 1 CON 3 MCTAVISH; S/T PTA134S27; SHUNIAH	PT MINING LOCATIONS 678 & 68B WEST OF THE TOWNSHIP OF MCTAVISH UNSURVEYED TERRITORY PT 1 55R13400; DISTRICT OF THUNDER BAY	BRYAN BLVD PL 807 UNSURVEYED TERRITORY; BRYAN BLVD PL 808 UNSURVEYED TERRITORY ; BRYAN BLVD PL 833 UNSURVEYED TERRITORY SRO BIN SLY EXT OF ELIMIT LT 7 PL 833 & NLY EXT OF ELIMIT UNNAMED ST ABUTTING LT 49 PL 808; DISTRICT OF THUNDER BAY	LT 28 PL 808 UNSURVEYED TERRITORY SRO; SHUNIAH	LT 29 PL 808 UNSURVEYED TERRITORY SRO; S/T EXECUTION 94-01424, IF ENFORCEABLE; SHUNIAH	LT 30 PL 808 UNSURVEYED TERRITORY; SHUNIAH	LT 31 PL 808 UNSURVEYED TERRITORY; SHUNIAH	UNNAMED ST PL 808 UNSURVEYED TERRITORY ABUTTING LT 31 & LT 32 PL 808; DISTRICT OF THUNDER BAY	LT 32-34 PL 808 UNSURVEYED TERRITORY SRO; PT LT 35 PL 808 UNSURVEYED TERRITORY SRO AS IN TBRA38759; 5/T DEBTS IN TBRA38759; DISTRICT OF THUNDER BAY	PT LT 35 PL 808 UNSURVEYED TERRITORY AS IN TBR169958; DISTRICT OF THUNDER BAY
Nid	624880196	624880195	624880036	624880011	624880037	625042444	625041725	625041740	625041741	625041742	625041806	625041819	625041809	625041810
CLIENT ID	EWT3006	EW13007	EWT3008	EWT3009	EWT3010	EWT3011	EWT3013	EWT3051	EWT3052	EWT3053	EWT3054	EWT3056	EWT3057	EWT3058

CLIENTID	PIN	LANDOWNER NAME LANDOWNER CONTACT	LEGAL DESCRIPTION	DATE INITIAL NOTIFICATION MAILED	CONTACT TYPE OF NOTIFICATION	ROUTE TYPE	INTEREST
EWT3059	625041539	PT MINING LC BAY	PT MINING LOCATION 678 WEST OF THE TOWNSHIP OF MCTAVISH UNSURVEYED TERRITORY SRO AS IN TBR362401(SECONDLY); DISTRICT OF THUNDER BAY	24-Mar-14	Mailout	Reference	Adjacent
EWT3060	625041072	PCL 10326 SE. LOCATION 67.	PCL 10326 SEC TBF; PT RDAL LAID OUT IN THE ORIGINAL SURVEY ALONG THE SHORE OF LOON LAKE UNSURVEYED TERRITORY IN FRONT OF MINING LOCATION 678 W OF THE TWP OF MCTAVISH AS IN PPA6103; DISTRICT OF THUNDER BAY	24-Mar-14	Mailout	Reference	Adjacent
EWT3061	625041541	PT MINING LC	PT MINING LOCATION 67B WEST OF THE TOWNSHIP OF MCTAVISH UNSURVEYED TERRITORY AS IN TBR355851; DISTRICT OF THUNDER BAY	24-Mar-14	Mailout	Reference	Adjacent
EWT3062	625041811	LT 36-37 PL 80	LT 36-37 PL 808 UNSURVEYED TERRITORY; SHUNIAH	24-Mar-14	Mailout	Reference	Adjacent
EWT3063	625041812	LT 38 PL 808 U	LT 38 PL 808 UNSURVEYED TERRITORY; SHUNIAH	24-Mar-14	Mailout	Reference	Adjacent
EWT3064	625041732	LT 39-41 PL 80	LT 39-41 PL 808 UNSURVEYED TERRITORY SRO; SHUNIAH	24-Mar-14	Mailout	Reference	Adjacent
EWT3065	625041813	LT 42-44 PL 8I	LT 42-44 PL 808 UNSURVEYED TERRITORY SRO; SHUNIAH	24-Mar-14	Mailout	Reference	Adjacent
EWT3066	625041814	LT 45 PL 808 I	LT 45 PL 808 UNSURVEYED TERRITORY; SHUNIAH	24-Mar-14	Mailout	Reference	Adjacent
EWT3067	625041815	LT 46 PL 808 L	LT 46 PL 808 UNSURVEYED TERRITORY SRO; DISTRICT OF THUNDER BAY	24-Mar-14	Mailout	Reference	Adjacent
EWT3068	625041816	LT 47 PL 808 L	LT 47 PL 808 UNSURVEYED TERRITORY; DISTRICT OF THUNDER BAY	24-Mar-14	Mailout	Reference	Adjacent
EWT3069	625041817	LT 48 PL 808 I	LT 48 PL 808 UNSURVEYED TERRITORY SRO; DISTRICT OF THUNDER BAY	24-Mar-14	Mailout	Reference	Adjacent
EWT3070	625041818	LT 49 PL 808 I	LT 49 PL 808 UNSURVEYED TERRITORY SRO; SHUNIAH	24-Mar-14	Mailout	Reference	Adjacent
EWT3071	625041820	UNNAMED ST	UNNAAMED ST PL 808 UNSURVEYED TERRITORY ABUTTING LT 49 PL 808; DISTRICT OF THUNDER BAY	24-Mar-14	Mailout	Reference	Adjacent
EWT3072	624910056	PT SW1/4 SEC	PT SW1/4 SEC 7 CON 8 MCTAVISH SRO AS IN TBR364197; SHUNIAH	24-Mar-14	Mailout	Reference	Adjacent
EWT3073	624910055	PT SW1/4 SEC	PT SW1/4 SEC 7 CON 8 MCTAVISH SRO AS IN TBR162738; SHUNIAH	24-Mar-14	Mailout	Reference	Adjacent
EWT3074	624910054	PT SW1/4 SEC	PT SW1/4 SEC 7 CON 8 MCTAVISH SRO AS IN TBR410446; SHUNIAH	24-Mar-14	Mailout	Reference	Adjacent
EWT3075	624910053	PT SW1/4 SEC	PT SW1/4 SEC 7 CON 8 MCTAVISH SRO AS IN TBR339288; SHUNIAH EXCEPT FORFEITED MINING RIGHTS, IF ANY	24-Mar- <u>1</u> 4	Mailout	Reference	Adjacent
EWT3076	624910052	PT SW1/4 SEC	PT SW1/4 SEC 7 CON 8 MCTAVISH SRO AS IN TBR428595; SHUNIAH	24-Mar-14	Mailout	Reference	Adjacent
EWT3077	625042446	PT MINING LC	PT MINING LOCATION 67B WEST OF THE TOWNSHIP OF MCTAVISH UNSURVEYED TERRITORY PT 2 55R13401; DISTRICT OF THUNDER BAY	24-Mar-14	Mailout	Reference	Adjacent

CLIENT ID	Nid	LANDOWNER NAME LANDOWNER CONTACT LEGAL DESCRIPTION	DATE INITIAL NOTIFICATION MAILED	CONTACT TYPE OF NOTIFICATION	F ROUTE TYPE	INTEREST
EWT3078	625042363	PART OF MINING LOCATION 678 WEST OF THE TOWNSHIP OF MCTAVISH UNSURVEYED TERRITORY; DESIGNATED AS PART 2, SSR13208; DISTRICT OF THUNDER BAY	24-Mar-14	Mailout	Reference	Adjacent
EWT3079	624910677	PT SW1/4 SEC 7 CON 8 MCTAVISH PT 5 & 6, 55R12020; SHUNIAH EXCEPT FORFEITED MINING RIGHTS, IF ANY	24-Mar-14	Mailout	Reference	Adjacent
EWT3080	624910736	PT SW1/4 SEC 7 CON 8 MCTAVISH SRO, PT 4, SSR12020 EXCEPT PT 1, SSR13208; SHUNIAH	24-Mar-14	Mailout	Reference	Adjacent
EWT3081	624910744	PT SW 1/4 SEC 7 CON 8 MCTAVISH PT 1 5SR13401 MUNICIPALITY OF SHUNIAH	24-Mar-14	Mailout	Reference	Adjacent
EWT3082	624910050	PT SW1/4 SEC 7 CON 8 MCTAVISH AS IN TBR346787; S/T TBR346787; DESCRIPTION MAY NOT BE ACCEPTABLE IN FUTURE AS IN TBR346787; SHUNIAH	24-Mar-14	Mailout	Reference	Adjacent
EWT3083	624910049	PT SW1/4 SEC 7 CON 8 MCTAVISH SRO AS IN PTA116310 FIRSTLY; SHUNIAH	24-Mar-14	Mailout	Reference	Adjacent
EWT3084	624910047	PT SW1/4 SEC 7 CON 8 MCTAVISH SRO AS IN TBR221195; SHUNIAH EXCEPT FORFEITED MINING RIGHTS, IF ANY	24-Mar-14	Mailout	Reference	Adjacent
EWT3085	624910046	PT SW1/4 SEC 7 CON 8 MCTAVISH AS IN TBR142668; SHUNIAH EXCEPT FORFEITED MINING RIGHTS, IF ANY	24-Mar-14	Mailout	Reference	Adjacent
EWT3086	624910045	PT SW1/4 SEC 7 CON 8 MCTAVISH AS IN TBR363943 FIRSTLY & SECONDLY SRO; SHUNIAH EXCEPT FORFEITED MINING RIGHTS, IF ANY	24-Mar-14	Mailout	Reference	Adjacent
EWT3087	624910043	PT SW1/4 SEC 7 CON 8 MCTAVISH AS IN PTA138868 & TBR380558; SHUNIAH	24-Mar-14	Mailout	Reference	Adjacent
EWT3088	624910042	PT SW1/4 SEC 7 CON 8 MCTAVISH AS IN PTA137992; SHUNIAH	24-Mar-14	Mailout	Reference	Adjacent
EWT3089	624910040	LANE PL 794 MCTAVISH ABUTTING LT 34; SHUNIAH	24-Mar- <u>1</u> 4	Mailout	Reference	Adjacent
EWT3090	624910039	LT 34 PL 794 MCTAVISH; SHUNIAH	24-Mar-14	Mailout	Reference	Adjacent
EWT3095	624910004	ANDREWS RD PL 794 MCTAVISH; SHUNIAH	24-Mar-14	Mallout	Reference	Adjacent
EWT3096	624910041	LT 35 PL 794 MCTAVISH; SHUNIAH	24-Mar-14	Mailout	Reference	Adjacent
EWT3101	624910011	LT 6 PL 794 MCTAVISH; SHUNIAH	24-Mar-14	Mailout	Reference	Adjacent
EWT3102	624910010	LT S PL 794 MCTAVISH; SHUNIAH	24-Mar-14	Mailout	Reference	Adjacent

NII	LANDOWNER NAME LANDOWNER CONTACT LEGAL DESCRIPTION	DATE INITIAL NOTIFICATION MAILED	CONTACT TYPE OF NOTIFICATION	ROUTE TYPE	INTEREST
	STEVE RD PL 794 MCTAVISH; SHUNIAH	24-Mar-14	Mailout	Reference	Adjacent
	LT 4 PL 794 MCTAVISH; S/T EXECUTION 00-00881, IF ENFORCEABLE; SHUNIAH	24-Mar-14	Mailout	Reference	Adjacent
	LT 3 PL 794 MCTAVISH; SHUNIAH	24-Mar-14	Mailout	Reference	Adjacent
	LT 2 PL 794 MCTAVISH; SHUNIAH	24-Mar-14	Mailout	Reference	Adjacent
	LT 1 PL 794 MCTAVISH; S/T EXECUTION 00-00522, IF ENFORCEABLE; SHUNIAH	24-Mar-14	Mailout	Reference	Adjacent
	PT NW1/4 SEC 7 CON 7 MCTAVISH AS IN TBR177623, TBR177624 SRO, & TBR378372 S OF MORRISON RD; SHUNIAH EXCEPT FORFEITED MINING RIGHTS, IF ANY	24-Mar-14	Mailout	Reference	Adjacent
	MORRISON RD PL 787 MCTAVISH; PT NW1/4 SEC 7 CON 7 MCTAVISH AS IN RM1444 RD BTN W LIMIT OF NW1/4 SEC 7 CON 7 & UNNAMED RD PL 759 MCTAVISH AKA MORRISON RD; SHUNIAH EXCEPT FORFEITED MINING RIGHTS, IF ANY	24-Mar-14	Mailout	Reference	Adjacent
	PT NW1/4 SEC 7 CON 7 MCTAVISH AS IN TBR177623, TBR177624 SRO N OF MORRISON RD; SHUNIAH EXCEPT FORFEITED MINING RIGHTS, IF ANY	24-Mar-14	Mailout	Reference	Adjacent
	PT NW1/4 SEC 7 CON 7 MCTAVISH AS IN TBR3S66S6 FIRSTLY EXCEPT TBR362662; SHUNIAH EXCEPT FORFEITED MINING RIGHTS, IF ANY	24-Mar-14	Mailout	Reference	Adjacent
	VICTORIA AV PL 787 MCTAVISH; SHUNIAH	24-Mar-14	Mailout	Reference	Adjacent
	LT 1-2 PL 787 MCTAVISH; SHUNIAH	24-Mar-14	Mailout	Reference	Adjacent
	PCL 6256 SEC TBF, PT SEC 6 CON 7 MCTAVISH BEING NE PT OF SE1/4, BEING MINING CLAIM TB7200, COMM AT A POINT DISTANT N 20 CHAINS ALONG THE E LIMIT OF SAID 1/4 SEC & IT'S PRODUCTION NIT THENCE FROM SAID POINT OF COMM W ASTRONOMICALLY 20 CHAINS THENCE N ASTRONOMICALLY 20 CHAINS THENCE NOTHEN SECTION & IT'S PRODUCTION NOT CHAINS MORE OR LESS TO THE N LIMIT OF THE SAID SE1/4 SECTION THENCE E ALONG THE N LIMIT OF SAID 1/4 SECTION & IT'S PRODUCTION 20 CHAINS MORE OR LESS TO A POINT IN BASS LAKE N ASTRONOMICALLY FROM THE POINT OF COMM THENCE S ASTRONOMICALLY 20 CHAINS TO SAID POINT OF COMM EXCLUDING & EXCEPTING FROM THE ABOVE DESCRIBED AREA THE LAND & LAND UNDER WATER OF WHAT IS KNOWN AS BASS LAKE SAID EXCEPTION BEING BOUNDED BY THE HIGH WATER MARK OF SAID LAKE; SHUNIAH	24-Mar-14	Mailout	Reference	Adjacent
	PT NE1/4 SEC 6 CON 6 MCTAVISH; PT N1/2 OF NW1/4 SEC 6 CON 6 MCTAVISH; PT S1/2 OF NW1/4 SEC 6 CON 6 MCTAVISH; SHUNIAH	24-Mar-14	Mailout	Reference	Adjacent
	SE1/4 OF NE1/4 SEC 3 CON S MCTAVISH; SHUNIAH	24-Mar-14	Mailout	Reference	Adjacent

INTEREST	Adjacent	Adjacent	Directly Affected	Directly Affected	Directly Affected	Directly Affected	Directly Affected	Directly Affected	Directly Affected	Directly Affected	Directly Affected	Directly Affected
ROUTE TYPE	Reference	Reference	Reference	Reference	Reference	Reference	Reference	Reference	Reference	Reference	Reference	Reference
CONTACT TYPE OF NOTIFICATION	Mailout	Mailout	Mailout	Mailout	Mailout	Mailout	Mailout	Mailout	Mailout	Mailout	Mailout	Mailout
DATE INITIAL NOTIFICATION MAILED	24-Mar-14	24-Mar-14	24-Mar- <u>1</u> 4	24-Mar-14	24-Mar-14	24-Mar-14	24-Mar-14	24-Mar-14	24-Mar-14	24-Mar-14	24-Mar-14	24-Mar-14
LANDOWNER NAME LANDOWNER CONTACT LEGAL DESCRIPTION	NW1/4 OF NW1/4 SEC 3 CON 4 MCTAVISH; SHUNIAH	SW 1/4 SEC 1 CON 2 MCTAVISH; SHUNIAH	PCL 10240 SEC TBF; W 1/2 LT 2 CON 7 DORION; S/T LPA84824; DORION	PCL 6025 SEC TBF; E 1/2 LT 2 CON 7 DORION AS IN LPA19943; DORION		->PCL 5263 SEC TBF, E 1/2 LT 3 CON 7 DORION; S/T LPA84824; S/T AN EASEMENT IN GROSS OVER E 1/2 LT 3 CON 7 DORION AS IN TY106208 (PARTIALLY RELEASE) TY122538 & TY122538 & TY123537) SUBJECT TO AN EASEMENT IN GROSS OVER PTS 3-6, SSR13113 AS IN TY113135 SUBJECT TO AN EASEMENT OVER PTS 4, S.9 & 10, SSR13119 AS IN TY113135 SUBJECT TO AN EASEMENT OVER PTS 1-3, PAR 357 AND PTS 1-2, PAR356 UNTIL 2031/12/12 AS IN TY113135 SUBJECT 2 TO AN EASEMENT IN GROSS OVER E 1/2 LT 3 CON 7 DORION PT 10 SSR13119 AS IN TY117022 SUBJECT TO AN EASEMENT IN GROSS OVER PT 10 SSR13119	PCL 1441 SEC TBF; LT 3 CON 6 DORION EXCEPT PT 3 SSRS6S7; S/T LPA83993; DORION	PT LT 4 CON 6 DORION AS IN F40742 EXCEPT PT 2, 55R13132 TOWNSHIP OF DORION	W 1/2 LT 4 CON 6 DORION AS IN PPA4666 EXCEPT PT 14, SSR4990, PTS 16, 19 & 21, SSR5657 & PT 3, SSR13132 SUBJECT TO AN EASEMENT AS IN LPA84824E TOWNSHIP OF DORION	>PCL 477 SEC TBEF FIRSTLY & SECONDLY: PT E 1/2 LT 4 CON 5 DORION PT 2, 3, 4, 5 PAR679; THIRDLY: PT 4 CON 5 DORION PT 1 PAR679; PCL 21612 SEC TBF; PT 1 ON EXPROP PL DIOS DORION; PT 3 ON EXPROP PL DIOS DORION; PCL 21613 SEC TBF; PT 1 ON EXPROP PL DIOS DORION; PCL 21615 SEC TBF; PT 1 ON EXPROP PL DIOS DORION; PCL 21615 SEC TBF; PT 1 ON EXPROP PL DIOS DORION; PT 2 ON EXPROP PL DIOS DORION; PT 2 ON EXPROP PL DIOS DORION; PT 3 CON EXPROP PL DIOS DORION; PT 3 CON EXPROP PL DIOS DORION; PT 3 CON EXPROP PL DIOS DORION PT 3 SSR5657; PT LT 4 CON 5 DORION PT 5 SSR5657; PT LT 4 CON 5 DORION PT 5 SSR5657; PT LT 4 CON 6 DORION PT 1, 2, 14 S5R564990 & PT 4, 6, 7, 8, 10, 12, 16, 19, 21, 55R5657; PT 15 SSR4990, PT 1, 2, 3 SSR5648; PT LT 5 CON 7 DORION PT 18 SSR5657; PT LT 5 CON 7 DORION PT 24 SSR4990 & PT 3, 13 SSR5648; PT LT 5 CON 7 DORION PT 18 R 23, SSR4990 & PT 11, SSR5648; ST DEBTS OF RINO BALDI; DORION>	W 1/2 LT 4 CON 6 DORION AS IN PPA4666 EXCEPT PT 14, 55R4990, PTS 16, 19 & 21, 55R5657 & PT 3, 55R13132 SUBJECT TO AN EASEMENT AS IN LPA84824E TOWNSHIP OF DORION	PCL 13380 SEC TBF; SE 1/4 OF W 1/2 LT 5 CON 6 DORION EXCEPT PT 1 D107; DORION
NIA	624880201	624890003	624860077	624860083	624860084	624860085	624860090	624860268	624869569	624869513	624869568	624869556
CLIENTID	EWT3365	EWT3378	EWT4001	EWT4002	EWT4003	EWT4004	EWT4605	EWT4006	EWT4007	EWT4008	EWT4009	EWT4010

INTEREST	Directly Affected	Directly Affected	Directly Affected	Directly Affected	Directly Affected	Directly Affected	Directly Affected	Directly Affected	Directly Affected	Directly Affected
ROUTE TYPE	Reference	Reference	Reference	Reference	Reference	Reference	Reference	Reference	Reference	Reference
CONTACT TYPE OF NOTIFICATION	Mailout	Mailout	Mailout	Mailout	Mailout	Mailout	Mailout	Mailout	Mailout	Mailout
DATE INITIAL NOTIFICATION MAILED	24-Mar-14	24-Mar-14	24-Mar-14	24-Mar-14	24-Mar-14	24-Mar-14	24-Mar-14	24-Mar- <u>1</u> 4	24-Mar-14	24-Mar-14
LEGAL DESCRIPTION	->PCL 477 SEC TBEF FIRSTLY & SECONDLY: PT E 1/2 LT 4 CON 5 DORION PT 2, 3, 4, 5 PAR679; THIRDLY: PT W PT LT 4 CON 5 DORION PT 1 PAR679;; PCL 21612 SEC TBF; PT 1 ON EXPROP PL D105 DORION; PT 3 ON EXPROP PL D105 DORION; PCL 21613 SEC TBF; PT 1 ON EXPROP PL D106 DORION; PCL 21613 SEC TBF; PT 1 ON EXPROP PL D106 DORION; PCL 21614 SEC TBF; PT 1 ON EXPROP PL D108 DORION; PT 2 ON EXPROP PL D108 DORION; PT 2 ON EXPROP PL D108 DORION; PCL 22144 SEC TBF; PT 1 L 2 CON 5 DORION PT 1 & 2 SSR5657; PT LT 3 CON 6 DORION; PT 3 ON EXPROP PL D108 DORION; PT 2 2144 SEC TBF; PT 1 L 2 CON 5 DORION PT 3, 21, 15, 15, 15, 15, 15, 15, 15, 15, 15, 1	PCL 13380 SEC TBF; SE 1/4 OF W 1/2 LT 5 CON 6 DORION EXCEPT PT 1 D107; DORION	PT LT S CON 6 DORION PTS 4-7, SSR12955 & PT 10, SSR4990 SUBJECT TO AN EASEMENT AS IN LPA833993 TOWNSHIP OF DORION	PT LT S CON 6 DORION PTS 1-3, 5SR1295S SUBJECT TO AN EASEMENT AS IN LPA83993 TOWNSHIP OF DORION	PCL 14174 SEC TBF; E 1/2 LT 6 CON 6 DORION; S/T LPA83971; DORION	PCL 11720 SEC TBF; W 1/2 LT 6 CON 5 DORION; S/T LPA83967; DORION	PCL 14970 SEC TBF; E 1/2 LT 7 CON 6 DORION; DORION	PCL 6039 SEC TBF; W 1/2 LT 7 CON S DORION; S/T LPA83966; DORION	PCL 12418 SEC TBF; W 1/2 LT 8 CON 5 DORION SRO; S/T LPA83969; DORION	PCL 13379 SEC TBF; W 1/2 OF E 1/2 LT 8 CON 5 DORION; DORION
E LANDOWNER CONTACT										
LANDOWNER NAME										
PIN	624869514	624869555	624860262	624860264	624860009	624860015	624860010	624860016	624860017	624860021
CLIENT ID	EW74011	EWT4012	EWT4013	EWT4014	EWT4015	EWT4016	EWT4017	EWT4018	EWT4019	EWT4020

INTEREST	Directly Affected	Directly Affected	Directly Affected	Directly Affected	Directly Affected	Directly Affected	Directly Affected	Directly Affected	Directly Affected	Directly Affected	Directly Affected	Directly Affected
ROUTE TYPE	Reference	Reference	Reference	Reference	Reference	Reference	Reference	Reference	Reference	Reference	Reference	Reference
CONTACT TYPE OF NOTIFICATION	Mailout	Mailout	Mailout	Mailout	Mailout	Mailout	Mailout	Mailout	Mailout	Mailout	Mailout	Mailout
DATE INITIAL NOTIFICATION MAILED	24-Mar-14	24-Mar-14	24-Mar-14	24-Mar-14	24-Mar-14	24-Mar-14	24-Mar-14	24-Mar-14	24-Mar-14	24-Mar-14	24-Mar-14	24-Mar-14
LANDOWNER CONTACT LEGAL DESCRIPTION	PCL 23571 SEC TBF; PT LT 10 CON 5 DORION PT 6, 7 & 8 55R4250; S/T LPA83965; DORION	PCL 9610 SEC TBF; PT W 1/2 LT 10 CON 4 DORION AS IN LPA33840; S/T LPA85037; DORION	PCL 12819 SEC TBF; PT W 1/2 LT 11 CON 4 DORION AS IN LT160147; S/T LPA83970; DORION	PCL 1172S SEC TBF; PT W 1/2 LT 11 CON 4 DORION AS IN LPA56667; S/T LPA83968; DORION	PCL 8785 SEC TBF; E 1/2 OF W 1/2 LT 12 CON 4 DORION; S/T LPA86605; DORION	PCL 24392 SEC TBF; E 1/2 LT 12 CON 4 DORION EXCEPT PT 1, 2 55R6117, PT 1, 2 55R10110, PT 1-11 55R11088; s/T LPA66347, LPA84095; DORION	PCL 26352 SEC TBF; PT E 1/2 LT 12 CON 4 DORION PT 2 55R6117, PT 2, 3, 4, 5, 6, 7, 8, 9 & 10 55R11088; S/T LPA84095; DORION	PCL 14908 SEC TBF; PT E 1/2 LT 13 CON 4 DORION AS IN LT96793 EXCEPT PT 1 S5R7698; S/T LPA72160; S/T LPA83962; DORION	PCL 27198 SEC TBF; W 1/2 LT 13 CON 3 DORION SRO PT 4-7, 55R11998; S/T LPA83963; DORION	PCL 27199 SEC TBF; W 1/2 LT 13 CON 3 DORION SRO PT 1-3, 55R11998; S/T LPA83963; DORION	PCL 6445 SEC TBF, PT LT 14 CON 3 DORION BEING W 1/2 OF W 1/2 & PT E 1/2 OF W 1/2 LYING S OF WOLF RIVER; DORION	PCL 5591 SEC TBF; W 1/2 LT 14 CON 3 DORION EXCEPT LPA22153; S/T LT155511; DORION
PIN LANDOWNER NAME	624850137	624850136	624850112	624850113	624850101	624850099	624850098	624850084	624850177	624850178	624850073	624850072
CLIENT ID	EWT4021 62	EWT4022 62	EWT4023 62	EWT4024 62	EWT4025 62	EWT4026 62	EWT4027 62	EWT4028 62	EWT4029 62	EWT4030 62	EWT4031 62	EWT4032 62

	MAILED			2 -
PCL 5535 SEC TBF; E 1/2 LT 14 CON 3 DORION; S/T LPA83964; DORION	24-Mar-14	Mailout	Reference	Directly Affected
PCL 1915 SEC TBF; E PT LT 1 CON 8 DORION AS IN LPA62844; DORION	24-Mar-14	Mailout	Reference	Adjacent
PCL 6062 SEC TBF; W 1/2 LT 3 CON 7 DORION; DORION; S/T AN EASEMENT IN GROSS OVER PTS 1-3, 55R13016 AS IN TY98602 (PARTIALLY RELEASED BY TY132538)	24-Mar-14	Mailout	Reference	Adjacent
E PT BROKEN LT 4 CON 7 DORION AS IN LT98482 EXCEPT PT 21 & 25, 55R4990, PTS 2, 4 & 5, 55R5648 & PT 1, 55R13132 TOWNSHIP OF DORION	24-Mar-14	Mailout	Reference	Adjacent
PT LT 4 CON 6 DORION PT 3, S5R13132 TOWNSHIP OF DORION	24-Mar-14	Mailout	Reference	Adjacent
PT LT 4 CON 7 DORION 1, SSR13132 TOWNSHIP OF DORION	24-Mar-14	Mailout	Reference	Adjacent
PCL 1260S SEC TBF; W 1/2 OF W 1/2 LT S CON 6 DORION EXCEPT LPA88186, PT 16 55R4990, PT 18, 20 55R5657; DORION	24-Mar-14	Mailout	Reference	Adjacent
PCL 14382 SEC TBF; NE 1/4 OF W 1/2 LT 5 CON 6 DORION; DORION	24-Mar-14	Mailout	Reference	Adjacent
PCL 410 SEC TBEF; PT W 1/2 LT 6 CON 6 DORION COMMENCING AT A POINT ON THE MOST SLY LIMIT OF THE SAID LT AT A DISTANCE OF 330 FT MEASURED E ALONG THE SAID LIMIT FROM THE SW ANGLE OF THE SAID LIT, THENCE A LONG THE SAID LIMIT 1650 FT; THENCE N 330 FT; THEN	D 24-Mar-14	Mailout	Reference	Adjacent
PCL 12620 SEC TBF; PT W 1/2 LT 6 CON 6 DORION AS IN LT94934 (SEVENTHLY) : S/T PT 1 SSR3377 AS IN LT140150; DORION	24-Mar-14	Mailout	Reference	Adjacent
PCL 12658 SEC TBF, SE 1/2 OF E 1/2 LT 8 CON 6 DORION; DORION	24-Mar-14	Mailout	Reference	Adjacent
PCL 8910 SEC TBF; PT W1/2 LT 9 CON 5 DORION AS IN LPA34144; DORION	24-Mar-14	Mailout	Reference	Adjacent
PCL 19666 SEC TBF; PT LT 10 CON 5 DORION PT 3 & 4 55R4250; DORION	24-Mar-14	Mailout	Reference	Adjacent
PCL 19665 SEC TBF; PT LT 10 CON 5 DORION PT 2 & 5 55R4250; DORION	24-Mar-14	Mailout	Reference	Adjacent
PCL 16446 SEC TBF, E 1/2 LT 11 CON S DORION SRO EXCEPT PT 1, 2 & 3 55R3247; DORION	24-Mar-14	Mailout	Reference	Adjacent
PCL 18523 SEC TBF; PT E 1/2 LT 11 CON 5 DORION PT 1 & 3 55R3247 SRO EXCEPT PT 1 & 2 55R6294; DORION	24-Mar-14	Mailout	Reference	Adjacent
PCL 20559 SEC TBF; PT E 1/2 LT 11 CON 5 DORION PT 2 55R3247 SRO; DORION	24-Mar-14	Mailout	Reference	Adjacent
PCL 18523 SEC TBF; PT E 1/2 LT 11 CON 5 DORION PT 1 & 3 55R3247 SRO EXCEPT PT 1 & 2 55R6294; DORION	24-Mar-14	Mailout	Reference	Adjacent
PCL 7691 SEC TBF; PT LT 12 CON 4 DORION BEING W 1/2 OF W 1/2 AS IN LPA26968; DORION	24-Mar-14	Mailout	Reference	AdJacent
	PCL 7691 SEC TBF; PT LT 12 CON 4 DORION BEING W 1/2 OF W 1/2 AS IN LPA26968; DORION		24-Mar-14	24-Mar-14 Mailout

CLIENTID	N.	LANDOWINER NAME LANDOWINER CONTACT LEGAL DESCRIPTION	DATE INITIAL NOTIFICATION MAILED	CONTACT TYPE OF NOTIFICATION	ROUTE TYPE	INTEREST TYPE
EWT4052	624850083	PCL 4351 SEC TBF; W 1/2 LT 13 CON 4 DORION; DORION	24-Mar-14	Mailout	Reference	Adjacent
EWT4053	624850085	PCL 4708 SEC TBF; PT E 1/2 LT 13 CON 4 DORION AS IN LPA1633S; DORION	24-Mar-14	Mailout	Reference	Adjacent
EWT4054	624850086	PCL 23516 SEC TBF; PT E 1/2 LT 13 CON 4 DORION PT 1 55R7698; DORION	24-Mar-14	Mailout	Reference	Adjacent
EWT4055	624850087	PCL 2361 SEC TBF; PT E 1/2 LT 13 CON 4 DORION AS IN PPA1445; DORION	24-Mar-14	Mailout	Reference	Adjacent
EWT4056	624850074	PCL 4430 SEC TBF; E 1/2 LT 14 CON 4 DORION; DORION	24-Mar-14	Mailout	Reference	Adjacent
EWT4057	624860097	PCL 8992 SEC TBF; PT E 1/2 LT 4 CON 6 DORION AS IN LT140147 (THIRDLY) EXCEPT PT 5 55R4794, PT 4, 6 55R5657; DORION	24-Mar-14	Mailout	Reference	Adjacent
EWT4058	624860099	PCL 11779 SEC TBF; PT E 1/2 LT 4 CON 6 DORION AS IN LT140147 (FOURTHLY) EXCEPT PT 1, 2 55R4990, PT 7, 8, 10, 12 55R5657; DORION	24-Mar-14	Mailout	Reference	Adjacent
EWT4059	624860098	PCL 5046 SEC TBF; PT E 1/2 LT 4 CON 6 DORION AS IN LT232690; S/T DEBTS IN LT232690; DORION	24-Mar-14	Mailout	Reference	Adjacent
EWT4060	624860263	PT LT 5 CON 6 DORION PT 7, 55R4990 TOWNSHIP OF DORION	24-Mar-14	Mailout	Reference	Adjacent
EWT4061	624869554	->PCL 477 SEC TBEF FIRSTLY & SECONDLY: PT E 1/2 LT 4 CON 5 DORION PT 2, 3, 4, 5 PAR679; THIRDLY: PT W PT LT 4 CON 5 DORION PT 1 PAR679; PCL 21613 PCT TON EXPROP PL D105 DORION; PT 3 ON EXPROP PL D105 DORION; PCL 21613 SEC TBF; PT 1 ON EXPROP PL D105 DORION; PCL 21615 SEC TBF; PT 1 ON EXPROP PL D108 DORION; PCL 21615 SEC TBF; PT 1 ON EXPROP PL D108 DORION; PT 2 ON EXPROP PL D108 DORION; PT 2 ON EXPROP PL D108 DORION; PT 2 ON EXPROP PL D108 DORION PT 3 SSR5657; PT LT 3 CON 6 DORION PT 3 SSR5657; PT LT 4 CON 5 DORION PT 5 SSR5657; PT LT 4 CON 5 DORION PT 5 SSR5657; PT LT 4 CON 5 DORION PT 5 SSR5657; PT LT 4 CON 6 DORION PT 1, 2, 14 SSR5649; PT LT 5 CON 7 DORION PT 1, 2, 14 SSR5649; PT LT 5 CON 7 DORION PT 21, 25, 27, 30 SSR4990, PT 1, 2, 3 SSR5656; PT 2, 4, 5 SSR5648; PT LT 5 CON 6 DORION PT 1, 5 SSR4990 & PT 1, 5 SSR5657; PT LT 5 CON 7 DORION PT 24 SSR4990 & PT 3, 13 SSR5657; PT LT 5 CON 7 DORION PT 18, 28 SSR4990 & PT 1, 25 RSR5657; PT LT 5 CON 7 DORION PT 18, 28 SSR4990 & PT 1, 25 RSR5657; PT LT 5 CON 7 DORION PT 18, 28 SSR4990 & PT 1, 25 RSR5657; PT LT 5 CON 7 DORION PT 24 SSR4990 & PT 3, 13 SSR5657; PT LT 5 CON 7 DORION PT 18, 28 SSR4981; ST DEBTS OF RIND BALDI; DORION ->	24-Mar-14	Mailout	Reference	Adjacent
EWT4062	624860101	PCL 14440 SEC TBF; E 1/2 OF E 1/2 LT 5 CON 6 DORION EXCEPT PT 1 D105; DORION	24-Mar-14	Mailout	Reference	Adjacent
EWT4063	624860104	PCL 4125 SEC TBF; W 1/2 LT 5 CON 5 DORION; DORION	24-Mar-14	Mailout	Reference	Adjacent
EWT4064	624860020	PCL 9939 SEC TBF, PT LT 7 CON 5 DORION BEING PT W 1/2 OF E 1/2 COMMENCING AT THE POINT IN THE SLY LIMIT OF THE SAID LT DISTANT 40 CHAINS, MORE OR LESS, FROM THE SE ANGLE OF THE SAID LT; THE SAID LT; THE SAID LT; THENCE NLY IN A STRAIGHT LINE TO A POINT OF COMMENCEMENT BEING EQUIDISTANT FROM THE NEGLE & THE NW ANGLE OF THE SAID LT, 40 CHAINS MORE OR LESS: THENCE E ALONG THE N LIMIT OF THE SAID LT TO A POINT EQUIDISTANT FROM THE LAST MENTIONED POINT & THE NEAL ANGLE OF THE SAID LT, 20 CHAINS, MORE OR LESS: THENCE SLY IN A STRAIGHT LINE TO A POINT EQUIDISTANT FROM THE POINT OF COMMENCEMENT & THE SAID LT, 20 CHAINS, MORE OR LESS TO THE SLIMIT OF THE SAID LT; THENCE W ALONG THE SLIMIT OF THE SAID LT, 20 CHAINS, MORE OR LESS TO THE SLIMIT OF THE SAID LT; THENCE W ALONG THE SLIMIT OF THE SAID LT, 20 CHAINS,	: 24-Mar-14	Mailout	Reference	Adjacent
EWT4065	624860025	PCL 13024 SEC TBF; SE 1/4 OF E 1/2 IT 8 CON 5 DORION; DORION	24-Mar-14	Mailout	Reference	Adjacent
EWT4066	624860026	PCL 13326 SEC TBF; NE 1/4 OF E 1/2 LT 8 CON S DORION; DORION	24-Mar-14	Mailout	Reference	Adjacent
EWT 4067	624850018	PCL 3240 SEC TBF; W 1/2 LT 9 CON 4 DORION; DORION	24-Mar-14	Mailout	Reference	Adjacent

CLIENT ID	PIN	LANDOWNER NAME LANDOWNER CONTACT	LEGAL DESCRIPTION	DATE INITIAL NOTIFICATION MAILED	CONTACT TYPE OF NOTIFICATION	ROUTE TYPE	INTEREST
EWT4069	624850134	PCL S887 SEC TBF; PT	PCL 5887 SEC TBF, PT W 1/2 LT 10 CON 4 DORION AS IN LPA19665; DORION	24-Mar-14	Mailout	Reference	Adjacent
EWT4070	624850135	PCL 5889 SEC TBF, PT	PCL 5889 SEC TBF; PT W 1/2 LT 10 CON 4 DORION AS IN LPA19697; DORION	24-Mar-14	Mailout	Reference	Adjacent
EWT4071	624850115	PCL 13667 SEC TBF; P	PCL 13667 SEC TBF; PT E 1/2 LT 11 CON 4 DORION AS IN LPA70652 (SECONDLY); DORION	24-Mar-14	Mailout	Reference	Adjacent
EWT 4073	624850114	PCL 5380 SEC TBF; PT	PCL 5380 SEC TBF; PT E 1/2 LT 11 CON 4 DORION AS IN LPA83423; DORION	24-Mar-14	Mailout	Reference	Adjacent
EWT4074 (624850153	PCL 25707 SEC TBF; P'	PCL 25707 SEC TBF; PT E 1/2 LT 12 CON 4 DORION PT 1 55R10110; DORION	24-Mar-14	Mailout	Reference	Adjacent
EWT4075	624850100	PCL 22329 SEC TBF; P1	PCL 22329 SEC TBF, PT E 1/2 LT 12 CON 4 DORION PT 1 SSR6117; DORION	24-Mar-14	Mailout	Reference	Adjacent
EWT4076	624850094	PCL 1392 SEC TBF; W	PCL 1892 SEC TBF, W 1/2 LT 12 CON 3 DORION EXCEPT PT 2 55R5488 & PT 1 55R5832; DORION	24-Mar-14	Mailout	Reference	Adjacent
EWT4077	624850176	PCL 27069 SEC TBF; P1	PCL 27069 SEC TBF; PT E 1/2 LT 12 CON 4 DORION PT 1 & 11 55R11088; S/T LPA66347; DORION	24-Mar-14	Mailout	Reference	Adjacent
EWT4078	624850089	PCL 3876 SEC TBF; W	PCL 3876 SEC TBF, W 1/2 LT 13 CON 3 DORION EXCEPT LPA64834, F123306 & F123307; DORION	24-Mar-14	Mailout	Reference	Adjacent
EWT4079	624850088	PCL 12874 SEC TBF; P1	PCL 12874 SEC TBF; PT W 1/2 LT 13 CON 3 DORION AS IN LPA64834; T/W LPA66347 & LPA72160; DORION	24-Mar-14	Mailout	Reference	Adjacent
EWT4080	624850090	PCL 13337 SEC TBF; E	PCL 13337 SEC TBF; E 1/2 LT 13 CON 3 DORION; DORION	24-Mar-14	Mailout	Reference	Adjacent
EWT4081	624850041	PCL 5825 SEC TBF, W	PCL 5825 SEC TBF, W 1/2 LT 14 CON 2 DORION EXCEPT LPA19811; DORION	24-Mar-14	Mailout	Reference	Adjacent
EWT4261	624869572	E PT BROKEN LT 4 CON	E PT BROKEN LT 4 CON 7 DORION AS IN LT98482 EXCEPT PT 21 & 25, 55R4990, PTS 2, 4 & 5, 55R5648 & PT 1, 55R13132 TOWNSHIP OF DORION	24-Mar-14	Mailout	Reference	Adjacent
EWT4262	624860267	PT LT 4 CON 6 DORION	PT LT 4 CON 6 DORION PT 2, 55R13132 TOWNSHIP OF DORION	24-Mar-14	Mailout	Reference	Adjacent
EWT5001	624830175	PCL 5854 SEC TBF; E 1,	PCI. S8S4 SEC TBF; E 1/2 LT 1 CON 4 STIRLING; S/T LPA82943; DISTRICT OF THUNDER BAY	24-Mar-14	Mailout	Reference	Directly Affected

INTEREST TYPE Directly Affected	Directly Affected	Directly Affected	Directly Affected	Directly Affected	Directly Affected	Directly Affected	Directly Affected	Directly Affected	Directly Affected	Directly Affected
Reference A	Reference A	Reference	Reference D	Reference D	Reference A	Reference D	Reference D	Reference D	Reference D	Reference D
CONTACT TYPE OF NOTIFICATION Mailout	Mailout	Mailout	Mailout	Maílout	Mailout	Mailout	Mailout	Mailout	Mailout	Mailout
DATE INITIAL NOTIFICATION MAILED MAILED	24-Mar-14	24-Mar-14	24-Mar-14	24-Mar-14	24-Mar-14	24-Mar-14	24-Mar-14	24-Mar-14	24-Mar-14	24-Mar-14
LANDOWNER NAME LANDOWNER CONTACT LEGAL DESCRIPTION LEGAL DESCRIPTION PCL 13312 SEC TBF; S 1/2 OF W 1/2 LT 2 CON 3 STIRLING; S/T LPA82954; DISTRICT OF THUNDER BAY	PCL 22966 SEC TBF; PT E 1/2 LT 2 CON 3 STIRLING PT 4, 5, 6 55R6614; S/T LPA82948; DISTRICT OF THUNDER BAY	PCL 9723 SEC TBF; N 1/2 OF W 1/2 LT 2 CON 3 STIRLING; DISTRICT OF THUNDER BAY	PCL 22908 SEC TBF; PT E 1/2 LT 2 CON 3 STIRLING PT 1, 2, 3 SSR6614; S/T LPA82948; DISTRICT OF THUNDER BAY	PCL 21904 SEC TBF; PT E 1/2 LT 3 CON 3 STIRLING AS IN LT198494; S/T LPA82946; DISTRICT OF THUNDER BAY	PCL 14227 SEC TBF; PT W 1/2 LT 3 CON 2 STIRLING PT 1 P.A.R85; S/T LPA83990; DISTRICT OF THUNDER BAY	PCL 5638 SEC TBF; W 1/2 LT 3 CON 2 STIRLING EXCEPT LPA223306, LPA22396, LPA22523, LPA23674, LPA26084, LPA43050, LPA44622, LPA58263, LPA61926, 24	PCL 13837 SEC TBF; PT W 1/2 LT 3 CON 2 STIRLING PT 3 P.A.R85 EXCEPT PT 1, 2 S5R2509; S/T LPA82955; DISTRICT OF THUNDER BAY	PCL 5866 SEC TBF; S 1/2 OF W 1/2 LT 4 CON 2 STIRLING; S/T LPA82941; DISTRICT OF THUNDER BAY	PCL 24991 SEC TBF; PT E 1/2 LT 4 CON 2 STIRLING AS IN F30602; S/T LPA82941; DISTRICT OF THUNDER BAY	PCL 6003 SEC TBF; PT E 1/2 LT 5 CON 2 STIRLING AS IN F87303; S/T LPA82945; DISTRICT OF THUNDER BAY
PIN 624830172	624830169	624830171	624830168	624830079	624830083	624839595	624830082	624830070	624830067	624830043
CLIENT ID	EWT5003	EWT5004	EWT5005	EWT5006	EWT5007	EWT5008	EWT5009	EWT5010	EWT5011	EWT5012

LANDOWNER NAME LANDOWNER CONTACT	LANDOWNER CONTACT	LEGAL DESCRIPTION		DATE INITIAL NOTIFICATION MAILED	CONTACT TYPE OF NOTHICATION	ROUTE TYPE	INTEREST
624830045 PCL 19333 SEC TBF; PT W 1/2 LT 5 CON 1 STIRLING PT 5 55R3463; DISTRICT OF THUNDER BAY PCL 18330 SEC TBF; PT W 1/2 LT 5 CON 1 STIRLING PT 3 4 SER3463; DISTRICT OF THUNDER BAY PCL 18612 SEC TBF; PT W 1/2 LT 5 CON 1 STIRLING PT 3 4 SER3463; CT I DARSOGO: DISTRICT OF THUNDER BAY	PCL 19333 SEC TBF; PT W 1/2 LT 5 CON 1 STIRLING PT 5 55R3463; DISTRICT OF THUNDER BAY PCL 18612 SEC TBF; PT W 1/2 LT 5 CON 1 STIRLING PT 2 A SSR2463; GYT IBARDAGO, DISTRICT OF THUNDER BAY	PCL 19333 SEC TBF: PT W 1/2 LT 5 CON 1 STIRLING PT 5 55R3463; DISTRICT OF THUNDER BAY PCL 18612 SEC TBF: PT W 1/2 LT 5 CON 1 STIRLING PT 3 4 SERSAKS: SAT IDARSOGO: DISTRICT OF THE	HINDED BAY	24-Mar-14	Mailout	Reference	Directly Affected Directly
	rel 1801 3 50 1 187 3	TCL 10012 SEC 107,71 W 4/2 LI S CON 1 STRUNG PT 5, 4 SSR5465; S/1 LPA82950; DISTRICT OF 1	HUNDER BAY	24-Mar-14	Mailout	Reference	Affected
PCL 14172 SEC TBF; PT W 1/2 LT 6 CON 1 STIRLING AS IN LPA77118; 5/T LPA83191; DISTRICT OF THUNDER BAY			HUNDER BAY	24-Mar-14	Mailout	Reference	Directly Affected
624839543. PCL 12340 SEC TBF, PT LT 6 CON 1 STIRLING BEING PT W 1/2 OF E 1/2 AS IN LPA65304; S/T LPA83350; DISTRICT OF THUNDER BAY			3350; DISTRICT OF THUNDER BAY	24-Mar-14	Mailout	Reference	Directly Affected
PCL 24127 SEC TBF; E 1/2 LT 7 CON 1 STIRLING SRO; S/T LPA82953; DISTRICT OF THUNDER BAY	PCL 24127 SEC TBF; E 1/2 LT 7 CON 1 STIRLING SRO; S/T LPA82953; DISTRICT OF THUNDER BAY	PCL 24127 SEC TBF; E 1/2 LT 7 CON 1 STIRLING SRO; S/T LPA82953; DISTRICT OF THUNDER BAY		24-Mar-14	Mallout	Reference	Directly Affected
624849562	PCL 11984 SEC TBF; W 1/2 LT 6 CON 11 LYON EXCEPT LPA38902; S/T LPA82952; DISTRICT OF TH	PCL 11984 SEC TBF; W 1/2 LT 6 CON 11 LYON EXCEPT LPA38902; S/T LPA82952; DISTRICT OF TH	IUNDER BAY	24-Mar-14	Mailout	Reference	Directly Affected
624840156	PCL 11187 SEC TBF; S 1/2 OF W 1/2 LT 5 CON 11 LYON; S/T LPA82951; DISTRICT OF THUNDER BA	PCL 11187 SEC TBF; S 1/2 OF W 1/2 LT 5 CON 11 LYON; S/T LPA82951; DISTRICT OF THUNDER B/	YY.	24-Mar-14	Mailout	Reference	Directly Affected
624840155	PCL 10217 SEC TBF; E 1/2 LT 5 CON 11 LYON; S/T LPA82949; DISTRICT OF THUNDER BAY	PCL 10217 SEC TBF; E 1/2 LT 5 CON 11 LYON; S/T LPA82949; DISTRICT OF THUNDER BAY		24-Mar-14	Mailout	Reference	Directly Affected
624840149	PCL 13924 SEC TBF; E 1/2 LT 4 CON 11 LYON; S/T LPAB3426; DISTRICT OF THUNDER BAY	PCL 13924 SEC TBF; E 1/2 LT 4 CON 11 LYON; S/T LPAB3426; DISTRICT OF THUNDER BAY		24-Mar-14	Mailout	Reference	Directly Affected
PCL 5979 SEC TBF; W PT LT 4 CON 10 LYON AS IN PPA3833; 5/T LPA82944; DISTRICT OF THUNDER BAY	PCL 5979 SEC TBF; W PT LT 4 CON 10 LYON AS IN PPA3833; S/T LPA82944; DISTRICT OF THUNDI	PCL 5979 SEC TBF; W PT LT 4 CON 10 LYON AS IN PPA3833; S/T LPA82944; DISTRICT OF THUNDI	ER BAY	24-Mar-14	Mailout	Reference	Directly Affected
PCL 5658 SEC TBF; E PT LT 4 CON 10 LYON AS IN PPA3571 S/T DEBTS IN LT214839; S/T LPA82942; DISTRICT OF THUNDER BAY			42; DISTRICT OF THUNDER BAY	24-Mar-14	Mailout	Reference	Directly Affected

CLIENTID	PIN	LANDOWNER NAME LANDOWNER CONTACT	LEGAL DESCRIPTION	DATE INITIAL NOTIFICATION MAILED	CONTACT TYPE OF NOTIFICATION	ROUTE TYPE	INTEREST
EWT5024	624840145		PCL 13923 SEC TBF, LT 3 CON 10 LYON; DISTRICT OF THUNDER BAY		Mailout	Reference	Directly Affected
EWT5025	624840146		PCL 9873 SEC TBF; LOCATION AL 764 LYON; S/T LT212121; DISTRICT OF THUNDER BAY	24-Mar-14	Mailout	Reference	Directly Affected
EWT5026	624830174		PCL 14003 SEC TBF; E 1/2 OF W 1/2 LT 1 CON 4 STIRLING; DISTRICT OF THUNDER BAY	24-Mar-14	Mailout	Reference	Adjacent
EWT5027	624830173		PCL 5986 SEC TBF; E 1/2 LT 2 CON 4 STIRLING; DISTRICT OF THUNDER BAY	24-Mar-14	Mailout	Reference	Adjacent
EWT5028	624830078		PCL 11114 SEC TBF, PT E 1/2 LT 3 CON 3 STIRLING AS IN LPAS1473; DISTRICT OF THUNDER BAY	24-Mar-14	Mailout	Reference	Adjacent
EWT5029	624830077		PCL 11113 SEC TBF; PT E 1/2 LT 3 CON 3 STIRLING AS IN LPAS1472; DISTRICT OF THUNDER BAY	24-Mar-14	Mailout	Reference	Adjacent
EWT5030	624830071		PCL 5863 SEC TBF; E 1/2 LT 4 CON 3 STIRLING; DISTRICT OF THUNDER BAY	24-Mar-14	Mailout	Reference	Adjacent
EWT5031	624830069		PCL 12759 SEC TBF, N 1/2 OF W 1/2 LT 4 CON 2 STIRLING; DISTRICT OF THUNDER BAY	24-Mar-14	Mailout	Reference	Adjacent
EWT5032	624830042		PCL 21368 SEC TBF, N 1/2 OF E 1/2 LT 5 CON 2 STIRLING; DISTRICT OF THUNDER BAY	24-Mar-14	Mailout	Reference	Adjacent
EWT5033	624830037		PCL 517 SEC TBEF; E 1/2 LT 6 CON 2 STIRLING; DISTRICT OF THUNDER BAY	24-Mar-14	Mailout	Reference	Adjacent
EWT5034	624830032		PCL 23796 SEC TBF, W 1/2 LT 7 CON 1 STIRLING SRO; DISTRICT OF THUNDER BAY	24-Mar-14	Mailout	Reference	Adjacent
EWT5035	624840152		PCL 11728 SEC TBF; N 1/2 OF W 1/2 LT S CON 11 LYON EXCEPT PT 1, 2 55R6370 & PT 1, 2 55R10855; DISTRICT OF THUNDER BAY	24-Mar-14	Mailout	Reference	Adjacent
EWT5036	624840232		PT LT S CON 11 LYON PTS 1 & 2, 55R6370 & PTS 1 & 2, 55R10855; DISTRICT OF THUNDER BAY	24-Mar-14	Mailout	Reference	Adjacent
EWT5037	624840151		PCL 7267 SEC TBF; PT LT 4 CON 11 LYON BEING PT S 1/2 OF W 1/2 (FIRSTLY) AND PT N 1/2 OF W 1/2 (SECONDLY) AS IN LPA24895; DISTRICT OF THUNDER BAY	24-Mar-14	Mailout	Reference	Adjacent
EWT5038	624839599		PCL 1080S SEC TBF; PT E 1/2 LT 1 CON 3 STIRLING AS IN LPA48986; DISTRICT OF THUNDER BAY	24-Mar-14	Mailout	Reference	Adjacent
EWT5039	624830170		PCL 22967 SEC TBF; PT E 1/2 LT 2 CON 3 STIRLING PT 7, 8 SSR6614; S/T LPA82948; DISTRICT OF THUNDER BAY	24-Mar-14	Mailout	Reference	Adjacent

LANDOWNER CONTACT	LEGAL DESCRIPTION NO	NOTIFICATION MAILED	CONTACT TYPE OF NOTIFICATION	ROUTE TYPE	TYPE
082 SEC TBF; PT E.1, PT LT 2 CON 2 STIRIL PT 12 CON 2 STIRIL PT L PASSBO3; PCL 8: T 2 CON 2 STIRILNG AS IN LPAZBO 3: ON 2 STIRILING AS IN LPAZBO 3: ON 2 STIRILING AS IN LPAGBO3: ON 5 STIRILING AS IN LPAGBO3: ON 5 STIRIL	PCL 6082 SECTBF, PT E 1/2 LT 1 CON 3 STRUING AS IN LPA39026, LPA40856; PCL 8893 SECTBF, WPT LT 1 CON 2 STRUING AS IN LPA39026, PCL 8221 SECTBF BEING PT N 1/2 OF W 1/2 LT 2 CON 2 STRUING BEING PT S1/2 OF W 1/2 AS IN LPA39026, PCL 8221 SECTBF BEING PT N 1/2 OF W 1/2 LT 2 CON 2 STRUING BEING PT N 1/2 OF W 1/2 LT 2 CON 2 STRUING AS IN LPA39026, PCL 6481 SECTBF BEING PT N 1/2 OF W 1/2 LT 2 CON 2 STRUING AS IN LPA39026, PCL 6481 SECTBF BEING PT N 1/2 LT 3 CON 2 STRUING AS IN LPA39026, PCL 6481 SECTBF BEING PT N 1/2 LT 3 CON 2 STRUING AS IN LPA20804, LPA43050; PCL 6567 SECTBF BEING PT LT 3 CON 2 STRUING AS IN LPA20804, LPA43050; PCL 6567 SECTBF BEING PT W 1/2 LT 3 CON 2 STRUING AS IN LPA39026; PCL 8267 SECTBF BEING PT W 1/2 LT 3 CON 2 STRUING AS IN LPA39026; PCL 82028 SECTBF, FHSTH: PT LT 4 CON 2 STRUING AS IN LPA39026; PCL 82028 SECTBF, FHSTH: PT LT 4 CON 2 STRUING AS IN LPA39026; PCL 82028 SECTBF, FHSTH: PT LT 4 CON 2 STRUING AS IN LPA39026; PCL 82028 SECTBF, FHSTH: PT LT 4 CON 2 STRUING AS IN LPA39026; PCL 82028 SECTBF, FHSTH: PT LT 4 CON 2 STRUING AS IN LPA40817; PCL 5154 SECTBF BEING BT LT 4 CON 1 STRUING AS IN LPA40817; PCL 5154 SECTBF BEING BT LT 4 CON 2 STRUING AS IN LPA40819; PCL 554 SECTBF, PT W 1/2 LT 5 CON 1 STRUING AS IN LPA40819; PCL 554 SECTBF, PT W 1/2 LT 5 CON 1 STRUING BS IN BPA39026; PCL 8028 SECTBF; PT W 1/2 LT 5 CON 1 STRUING BS IN BPA39026, LPA40819; PISTRICT OF THUNDER BAY	24-Mar-14	Mailout	Reference	Adjacent
1 8222 SEC TBF; 1926, LPA65801	->PCL 8222 SEC TBF; PT LT 2 CON 2 STIRLING BEING PT N 1/2 OF W 1/2 AS IN LPA30020 EXCEPT LPA30527, LPA3142, LPA34832, LPA39025, LPA58137, LPA61926, LPA65801, LPA71500, LPA71501, LPA81163, LT106196, PT 1, 2 PAR243, PT 3 SSR2509; S/T F19380; DISTRICT OF THUNDER BAY ->	24-Mar-14	Mailout	Reference	Adjacent
L 8222 SEC TB 1926, LPA6580	->PCL 8222 SEC TBF; PT LT 2 CON 2 STIRLING BEING PT N 1/2 OF W 1/2 AS IN LPA30020 EXCEPT LPA30527, LPA32142, LPA34832, LPA39025, LPAS8137, LPA61926, LPA65801, LPA71500, LPA71501, LPA81163, LT106196, PT 1, 2 PAR243, PT 3 55R2509; S/T F19380; DISTRICT OF THUNDER BAY>	24-Mar-14	Mailout	Reference	Adjacent
.7735 SEC TBF	PCL 17735 SEC TBF; PT LT 2 CON 2 STIRLING BEING PT N 1/2 OF W 1/2 PT 3 S5R2509; DISTRICT OF THUNDER BAY	24-Mar-14	Mailout	Reference	Adjacent
'082 SEC TBF;	PCL 7082 SEC TBF; PT E 1/2 LT 2 CON 3 STIRUNG AS IN LPA24370; DISTRICT OF THUNDER BAY	24-Mar-14	Mailout	Reference	Adjacent
1392 SEC TBF	PCL 11392 SEC TBF; PT E 1/2 LT 3 CON 3 STIRLING AS IN LPAS3421; DISTRICT OF THUNDER BAY	24-Mar-14	Mailout	Reference	Adjacent
2931 SEC TBF	PCL 12931 SEC TBF; PT E 1/2 LT 3 CON 3 STIRLING AS IN LPA65264; DISTRICT OF THUNDER BAY	24-Mar-14	Mailout	Reference	Adjacent
.7590 SEC TBI	PCL 17590 SEC TBF; PT W 1/2 LT 3 CON 2 STIRLING PT 1, 2 SSR2S09; DISTRICT OF THUNDER BAY	24-Mar-14	Mailout	Reference	Adjacent
.7590 SEC TB	PCL 17590 SEC TBF; PT W 1/2 LT 3 CON 2 STIRLING PT 1, 2 SSR2509; DISTRICT OF THUNDER BAY	24-Mar-14	Mailout	Reference	Adjacent
46 SEC TBEF	PCL 146 SEC TBEF; PT LT 2 CON 2 STIRLING BEING PT N 1/2 OF W 1/2 PT 1 PAR-348; DISTRICT OF THUNDER BAY	24-Mar-14	Mailout	Reference	Adjacent
2 CON 2 STIR	PT LT 2 CON 2 STIRLING - PT 1 SSR12457; DISTRICT OF THUNDER BAY	24-Mar-14	Mailout	Reference	Adjacent

CLIENT ID	Nid	LANDOWNER NAME LANDOWNER CONTACT	LEGAL DESCRIPTION	DATE INITIAL NOTIFICATION MAILED	CONTACT TYPE OF NOTIFICATION	ROUTE TYPE	INTEREST
EWT5054	624839590		>PCL 8222 SEC TBF, PT LT 2 CON 2 STRLING BEING PT N 1/2 OF W 1/2 AS IN LPA61926, PCL 9731 SEC TBF BEING PT LT 1 2 CON 2 STRLING AS IN LPA61926, PCL 9063 SEC TBF BEING PT N 1/2 OF W 1/2 LT 2 CON 2 STRLING AS IN LPA61929. PCL 52839; PCL 5208 SEC TBF BEING PT W 1/2 LT 2 CON 2 STRLING AS IN LPA61926; PCL 6242 SEC TBF BEING PT W 1/2 LT 3 CON 2 STRLING AS IN LPA61296; PCL 6244 SEC TBF BEING PT W 1/2 LT 3 CON 2 STRLING AS IN LPA61296; PCL 6244 SEC TBF BEING PT E 1/2 LT 3 CON 2 STRLING AS IN LPA61296; PCL 6244 SEC TBF BEING PT E 1/2 LT 3 CON 2 STRLING AS IN LPA61296; PCL 10300 SEC TBF BEING PT E 1/2 LT 3 CON 2 STRLING AS IN LPA61296; PCL 6244 SEC TBF BEING PT E 1/2 LT 3 CON 2 STRLING AS IN LPA61296; PCL 10300 SEC TBF BEING PT E 1/2 LT 3 CON 2 STRLING AS IN LPA61296; PCL 12468 SEC TBF BEING PT E 1/2 LT 3 CON 2 STRLING AS IN LPA61296; PCL 12408 SEC TBF BEING PT E 1/2 LT 3 CON 2 STRLING AS IN LPA61296; PCL 12408 SEC TBF BEING PT E 1/2 LT 3 CON 2 STRLING AS IN LPA61296; PCL 12408 SEC TBF BEING PT E 1/2 LT 3 CON 2 STRLING AS IN LPA61296; PCL 12408 SEC TBF BEING PT LT 3 CON 1 STRLING AS IN LPA61296; PCL 12409 SEC TBF BEING PT LT 3 CON 1 STRLING AS IN LPA61295; PCL 2297 SEC TBF PT MINING LOCATION AL 633 STRLING AS IN LPA61295; PCL 12409 SEC TBF BEING PT LT 1 A CON 1 STRLING AS IN LPA61205; PCL 12409 SEC TBF BEING PT LT 1 A L633 STRLING AS IN LPA61205; PCL 12409 SEC TBF BEING PT LT 1 A L633 STRLING AS IN LPA61205; PCL 12409 SEC TBF BEING PT LT 1 A L633 STRLING AS IN LPA61205; PCL 12409 SEC TBF BEING PT LT 1 A L633 STRLING AS IN LPA61205; PCL 12409 SEC TBF BEING PT LT 1 A L633 STRLING AS IN LPA61205 AMENDED BY LPA63388; PCL 5797 SEC TBF BEING PT LT 1 A L633 STRLING AS IN LPA61205 AMENDED BY LPA63388; PCL 12409 SEC TBF BEING PT LT 1 A L633 STRLING AS IN LPA61205 AMENDED BY LPA63388; PCL 12409 SEC TBF BEING PT LT 1 A L633 STRLING AS IN LPA61205 AMENDED BY LPA63388; PCL 12409 SEC TBF BEING PT LT 1 A L633 STRLING AS IN LPA61205 AMENDED BY LPA63388; PCL 12409 SEC TBF BEING PT LT 1 A L633 STRLING AS IN LPA63205; PCL 12709 SEC TBF;	.; 24-Mar-14	Mailout	Reference	Adjacent
EWT5055	624830164	a.	PCL 12995 SEC TBF; PT LT 2 CON 2 STIRLING BEING PT N 1/2 OF W 1/2 AS IN LPA65801; DISTRICT OF THUNDER BAY	24-Mar-14	Mailout	Reference	Adjacent
EWT5056	624830162	a.	PCL 9063 SEC TBF; PT LT 2 CON 2 STIRLING BEING PT OF N 1/2 OF W 1/2 AS IN LPA34932 EXCEPT LPAS8192; DISTRICT OF THUNDER BAY	24-Mar-14	Mailout	Reference	Adjacent
EWT5059	624830085	ā.	PCL 16499 SEC TBF; PT W 1/2 LT 3 CON 2 STIRLING PT 1 PAR-276; DISTRICT OF THUNDER BAY	24-Mar-14	Mailout	Reference	Adjacent
EWT5060	624830087	a.	PCL 16498 SEC TBF; PT W 1/2 LT 3 CON 2 STIRLING PT 2 PAR-276; DISTRICT OF THUNDER BAY	24-Mar-14	Mailout	Reference	Adjacent
EWT5061	624830086	a.	PCL 16496 SEC TBF; PT W 1/2 LT 3 CON 2 STIRLING PT 3 PAR-276; DISTRICT OF THUNDER BAY	24-Mar-14	Mailout	Reference	Adjacent
EWT5062	624830089	a.	PCL 16491 SEC TBF; PT W 1/2 LT 3 CON 2 STIRLING PT 4 PAR-276; DISTRICT OF THUNDER BAY	24-Mar-14	Mailout	Reference	Adjacent
EWT5063	624830088	a.	PCL 19671 SEC TBF; PT W 1/2 LT 3 CON 2 STIRLING PT 1 55R4382; DISTRICT OF THUNDER BAY	24-Mar-14	Mailout	Reference	Adjacent
EWT5064	624830295	a ⊢	PCL 16620 SEC TBF; PT W 1/2 OF LOT 3 CON 2 STIRLING PT 2 55R4382; PCL 16489 SEC TBF; PT W 1/2 LOT 3 CON 2 STIRLING PT 7 PAR-276; DISTRICT OF THUNDER BAY	24-Mar-14	Mailout	Reference	Adjacent
EWT5065	624830093	<u>a</u>	PCL 16488 SEC TBF; PT W 1/2 LT 3 CON 2 STIRLING PT 8 PAR-276; DISTRICT OF THUNDER BAY	24-Mar-14	Mailout	Reference	Adjacent
EWT5066	624830091	<u>a</u>	PCL 16490 SEC TBF; PT W 1/2 LT 3 CON 2 STIRLING PT 6 PAR-276; DISTRICT OF THUNDER BAY	24-Mar-14	Mailout	Reference	Adjacent
EWT5069	624830096	<u>a</u>]	PCL 16501 SEC TBF; PT W 1/2 LT 3 CON 2 STIRLING PT 11 PAR276; DISTRICT OF THUNDER BAY	24-Mar-14	Mailout	Reference	Adjacent
EWT5070	624830097	a.	PCL 17082 SEC TBF; PT W 1/2 LT 3 CON 2 STIRLING PT 13 PAR-276; DISTRICT OF THUNDER BAY	24-Mar-14	Mailout	Reference	Adjacent
EWT5071	624830098	۵	PCL 16494 SEC TBF; PT W 1/2 LT 3 CON 2 STIRLING PT 14 PAR-276; DISTRICT OF THUNDER BAY	24-Mar-14	Mailout	Reference	Adjacent
EWT5072	624830100	<u>a</u>	PCL 13817 SEC TBF; PT W 1/2 LT 3 CON 2 STIRLING AS IN LT206920; DISTRICT OF THUNDER BAY	24-Mar-14	Mailout	Reference	Adjacent
EWT5073	624830101	<u>a.</u>	PCL 19080 SEC TBF; PT W 1/2 LT 3 CON 2 STIRLING PT 1 55R3874; DISTRICT OF THUNDER BAY	24-Mar-14	Mailout	Reference	Adjacent
EWT5074	624839594	۵ ۵.	PCL 5638 SEC TBF; W 1/2 LT 3 CON 2 STIRLING EXCEPT LPA22306, LPA22396, LPA25523, LPA23674, LPA26084, LPA43050, LPA44622, LPA58263, LPA61926, PT 1, 3 PAR-276, PT 1 TO 15 PAR-276, PT 1 55R3874; DISTRICT OF THUNDER BAY	24-Mar-14	Mailout	Reference	Adjacent
EWT5075	624839555	<u>a</u>	PT E 1/2 LT 3 CON 2 STIRLING; DISTRICT OF THUNDER BAY	24-Mar-14	Mailout	Reference	Adjacent
EWT5076	624839556	à	PT E 1/2 LT 3 CON 2 STIRLING; DISTRICT OF THUNDER BAY	24-Mar-14	Mailout	Reference	Adjacent

LANDOWNER NAME LANDOWNER CONTACT	LANDOWNER CONTACT	LEGAL DESCRIPTION	DATE INITIAL NOTIFICATION MAILED	CONTACT TYPE OF NOTIFICATION	ROUTE TYPE	INTEREST
624830068		PCL 24990 SEC TBF; PT E 1/2 LT 4 CON 2 STIRLING AS IN F69742; DISTRICT OF THUNDER BAY	24-Mar-14	Mailout	Reference	Adjacent
624830065		PCL 9702 SEC TBF; PT LT 4 CON 1 STIRLING AS IN LPA40036 (SECONDLY) EXCEPT LPA42065, LPA44622; DISTRICT OF THUNDER BAY	24-Mar-14	Mailout	Reference	Adjacent
624839591		>PCL 8222 SEC TBF; PT LT 2 CON 2 STIRLING BEING PT N 1/2 OF W 1/2 AS IN LPAG1926; PCL 9731 SEC TBF BEING PT E 1/2 LT 2 CON 2 STIRLING AS IN LPAG1926; PCL 9063 SEC TBF BEING PT N 1/2 OF W 1/2 LT 2 CON 2 STIRLING AS IN LPAG1926; PCL 9063 SEC TBF BEING PT W 1/2 LT 3 CON 2 STIRLING AS IN LPAG1296; PCL 6444 SEC TBF BEING PT W 1/2 LT 3 CON 2 STIRLING AS IN LPAG1296; PCL 6444 SEC TBF BEING PT W 1/2 LT 3 CON 2 STIRLING AS IN LPAG1926; PCL 6444 SEC TBF BEING PT E 1/2 OF LT 3 CON 2 STIRLING AS IN LPAG1926; PCL 6444 SEC TBF BEING PT E 1/2 LT 3 CON 2 STIRLING AS IN LPAG1926; PCL 6444 SEC TBF BEING PT E 1/2 LT 3 CON 2 STIRLING AS IN LPAG1926; PCL 6444 SEC TBF BEING PT E 1/2 LT 3 CON 2 STIRLING AS IN LPAG1926; PCL 6444 SEC TBF BEING PT E 1/2 LT 3 CON 2 STIRLING AS IN LPAG1926; PCL 6445 SEC TBF BEING PT E 1/2 LT 3 CON 2 STIRLING AS IN LPAG1926; PCL 1348 SEC TBF BEING PT LT 3 CON 2 STIRLING AS IN LPAG1926; PCL 13 CON 13 STIRLING AS IN LPAG1926; PCL 13 CON 2 STIRLING AS IN LPAG1926;	24-Mar-14	Mailout	Reference	Adjacent
624840184		PCL 22115 SEC TBF; PT LT 7 CON 11 LYON PT 1 SSR6039; DISTRICT OF THUNDER BAY	24-Mar-14	Mailout	Reference	Adjacent
624840165		PCL 13563 SEC TBF; LOCATION R-601 LYON; DISTRICT OF THUNDER BAY	24-Mar-14	Mailout	Reference	Adjacent
624849565		PCL 5757 SEC TBF; PT BROKEN LT 7 CON 11 LYON AS IN PPA3630 EXCEPT LPA38902; S/T LPA51196; DISTRICT OF THUNDER BAY	24-Mar-14	Mailout	Reference	Adjacent
624849564		PCL 5757 SEC TBF; PT BROKEN LT 7 CON 11 LYON AS IN PPA3630 EXCEPT LPA38902; S/T LPA51196; DISTRICT OF THUNDER BAY	24-Mar-14	Mailout	Reference	Adjacent
624840183		PCL 22217 SEC TBF; PT LT 7 CON 11 LYON PT 2 5SR4240; DISTRICT OF THUNDER BAY	24-Mar-14	Mailout	Reference	Adjacent
624840186		PCL 19333 SEC TBF; PT LT 7 CON 11 LYON PT 1 5SR4240; DISTRICT OF THUNDER BAY	24-Mar-14	Mailout	Reference	Adjacent
624839544		PCL 12940 SEC TBF; PT LT 6 CON 1 STIRLING BEING PT W 1/2 OF E 1/2 AS IN LPA65304; S/T LPA833S0; DISTRICT OF THUNDER BAY	24-Mar-14	Mailout	Reference	Adjacent
624839545		PCL 12941 SEC TBF; PT LT 5 CON 1 STIRLING BEING PT OF N 1/2 OF E 1/2 AS IN LPA65305 (FIRSTLY & SECONDLY); DISTRICT OF THUNDER BAY	24-Mar-14	Mailout	Reference	Adjacent
624830056		PCL 20859 SEC TBF; PT LT 5 CON 1 STIRLING BEING PT S 1/2 OF E 1/2 AS IN LT180741; DISTRICT OF THUNDER BAY	24-Mar-14	Mailout	Reference	Adjacent

CLIENT ID	PIN	LANDOWNER NAME LANDOWNER CONTACT LEGAL DESCRIPTION	DATE INITIAL NOTIFICATION MAILED	CONTACT TYPE OF NOTIFICATION	ROUTE TYPE	INTEREST TYPE
EWT5153	624830054	PCL 17316 SEC TBF; PT W 1/2 LT S CON 1 STIRLING AS IN LT118245; DISTRICT OF THUNDER BAY	24-Mar-14	Mailout	Reference	Adjacent
EWT5154	624830053	PCL 10115 SEC TBF; PT W 1/2 LT 5 CON 1 STIRLING AS IN LPA43502; DISTRICT OF THUNDER BAY	24-Mar-14	Mailout	Reference	Adjacent
EWT5155	624830052	PCL 9792 SEC TBF; PT W 1/2 LT S CON 1 STIRLING AS IN LPA40870; DISTRICT OF THUNDER BAY	24-Mar-14	Mailout	Reference	Adjacent
EWT5156	624830064	PCL 18600 SEC TBF, PT LT 4 CON 1 STIRLING AS IN LT143603; DISTRICT OF THUNDER BAY	24-Mar-14	Mailout	Reference	Adjacent
EWT5157	624830051	PCL 12548 SEC TBF; PT W 1/2 LT 5 CON 1 STIRLING AS IN LPA62438; DISTRICT OF THUNDER BAY	24-Mar-14	Mailout	Reference	Adjacent
EWT5158	624830046	PCL 14881 SEC TBF; PT W 1/2 LT S CON 1 STIRLING PT 1 S5R3463; DISTRICT OF THUNDER BAY	24-Mar-14	Mailout	Reference	Adjacent
EWT5159	624830047	PCL 21633 SEC TBF; PT W $1/2$ LT S CON 1 STIRLING PT 1 , 2 S5RS676 T/W PT 3 S5RS676, S/T PT 2 S5RS676, DISTRICT OF THUNDER BAY	24-Mar-14	Mailout	Reference	Adjacent
EWT5160	624830048	PCL 21647 SEC TBF; PT W 1/2 LT 5 CON 1 STIRLING PT 3, 4 55R5676 T/W PT 2 55R5676, S/T PT 3 55R5676; DISTRICT OF THUNDER BAY	24-Mar-14	Mailout	Reference	Adjacent
EWT5161	624830050	PCL 21558 SEC TBF; PT W 1/2 LT 5 CON 1 STIRLING PT 5 55R5676; DISTRICT OF THUNDER BAY	24-Mar-14	Mailout	Reference	Adjacent
EWT5162	624830049	PCL 21634 SEC TBF; PT W 1/2 LT 5 CON 1 STIRLING PT 6 SSRS676; DISTRICT OF THUNDER BAY	24-Mar-14	Mailout	Reference	Adjacent
EWT5163	624839546	PCL 12941 SEC TBF; PT LT 5 CON 1 STIRLING BEING PT OF N 1/2 OF E 1/2 AS IN LPA65305 (FIRSTLY & SECONDLY); DISTRICT OF THUNDER BAY	24-Mar-14	Mailout	Reference	Adjacent
EWT5170	624849563	PCL 11984 SEC TBF; W 1/2 LT 6 CON 11 LYON EXCEPT LPA38902; S/T LPA82952; DISTRICT OF THUNDER BAY	24-Mar-14	Mailout	Reference	Adjacent
EWT5171	624840222	>PCL 7329 SEC TBF PT W HALF OF LT 6 CON 10 LYON AS IN LPA45257; PCL 7738 SEC TBF PT W HALF OF LT 6 CON 10 LYON AS IN LPA45257, PCL 8138 SEC TBF; PT W HALF OF LT 6 CON 10 LYON AS IN LPA45257, PCL 8138 SEC TBF; PT W HALF LT 6 CON 10 LYON AS IN LPA45257; PCL 8138 SEC TBF; PT W HALF LT 6 CON 10 LYON AS IN LPA45257; PCL 8138 SEC TBF; PT W HALF LT 6 CON 11 LYON AS IN LPA45257; PCL 8138 SEC TBF; PT E HALF LT 6 CON 11 LYON AS IN LPA438903; PCL 26963 SEC TBF; PT LT 7 CON 11 LYON PT 8 (PCL 5153) AS IN LPA38903; PCL 26963 SEC TBF PT BROKEN LT 7 CON 11 LYON PT 8 (PCL 5153) AS IN LPA38903; PCL 26965 SEC TBF FIRSTLY: PT LT 7 CON 11 LYON PT A (PCL 5153) AS IN LPA38903; SEC NDLY: PT LT 8 CON 11 LYON; PT LT 9 CON 11 LYON PT LT 7 CON 11 LYON PT AS IN LPA38903; PCL 26965 SEC TBF FIRSTLY: PT LT 7 CON 11 LYON PT AS IN LPA38903; PCL 26965 SEC TBF FIRSTLY: PT LT 7 CON 11 LYON PT AS IN LPA38903; PCL 26965 SEC TBF FIRSTLY: PT LT 7 CON 11 LYON PT AS IN LPA38903; PCL 26965 SEC TBF PT 8 ROWEN PT AS IN LPA38903; PCL 26965 SEC TBF PT 8 ROWEN PT AS IN LPA38903; PCL 26965 SEC TBF PT 8 ROWEN PT AS IN LPA38903; PCL 26965 SEC TBF PT 8 ROWEN PT AS IN LPA38903; PCL 26965 SEC TBF PT 8 ROWEN PT AS IN LPA38903; PCL 26965 SEC TBF PT 8 ROWEN PT AS IN LPA38903; PCL 26965 SEC TBF PT 8 ROWEN PT AS IN LPA38903; PCL 26965 SEC TBF PT 8 ROWEN PT AS IN LPA38903; PCL 26965 SEC TBF PT 8 ROWEN PT AS IN LPA38903; PCL 26965 SEC TBF PT 8 ROWEN PT AS IN LPA38903; PCL 26965 SEC TBF PT 8 ROWEN PT AS IN LPA39627; PT TT 8 CON 11 LYON PT TT 7 CON 11 LYON PT TT	24-Mar-14	Mailout	Reference	Adjacent
EWT5173	624840160	PCL 12641 SEC TBF; PT E 1/2 LT 6 CON 11 LYON AS IN LPAG3429; DISTRICT OF THUNDER BAY	24-Mar-14	Mailout	Reference	Adjacent
EWT5174	624849560	PCL 5708 SEC TBF; E 1/2 LT 6 CON 11 LYON EXCEPT LPA88359, LPA63429, LPA38902, LPA40734; DISTRICT OF THUNDER BAY	24-Mar-14	Mailout	Reference	Adjacent
EWT5188	624840157	PCL 14353 SEC TBF; W 1/2 LT 5 CON 10 LYON; DISTRICT OF THUNDER BAY	24-Mar-14	Mailout	Reference	Adjacent

				I	1	1
INTEREST	Adjacent	Directly Affected	Directly Affected	Directly Affected	Directly Affected	Directly Affected
ROUTE TYPE	Reference	Reference	Reference	Reference	Reference	Reference
CONTACT TYPE OF NOTIFICATION						
CONT	Mailout	Mailout	Mailout	Mailout	Mailout	Mailout
DATE INITIAL NOTIFICATION MAILED	24-Mar-14	24-Mar-14	24-Mar-14	24-Mar-14	24-Mar-14	24-Mar-14
ITACT LEGAL DESCRIPTION	PCL 4821 SEC TBF; E 1/2 LT 1 CON 9 NIPIGON; REDROCK	PCL 4843 SEC TBF; W PT BROKEN LT 1 CON 8 NIPIGON AS IN PPA2968; S/T LPA83838; REDROCK	PCL 4810 SEC TBF; W 1/2 LT 2 CON 8 NIPIGON S/T LPA63685; S/T LPA83838; REDROCK	PCL 4872 SEC TBF; E 1/2 LT 2 CON 8 NIPIGON S/T LPA63685; S/T LPA38952, LPA83838; REDROCK	PCL 4872 SEC TBF; E 1/2 LT 2 CON 8 NIPIGON S/T LPA63685; S/T LPA38952, LPA83838; REDROCK	PCL 4853 SEC TBF; E PT BROKEN LT 3 CON 8 NIPIGON AS IN PPA2976 S/T LPA63685; S/T LPA38952, LPA83383; REDROCK
NAME LANDOWNER CONTACT						
PIN LANDOWNER NAME	10119	10120	20116	19512	29511	624720113
	624720119	624720120	624720116	624729512	624729511	
CLIENTID	EWT5191	EWT6001	EWT6002	EWT6003	EWT6004	EWT6005

INTEREST	Directly Affected	Directly Affected	Directly Affected	Directly Affected	Directly Affected
ROUTE TYPE	Reference	Reference	Reference	Reference	Reference
CONTACT TYPE OF NOTIFICATION	Mailout	Mailout	Mailout	Mailout	Mailout
DATE INITIAL NOTIFICATION MAILED	24-Mar-14	24-Mar-14	24-Mar-14	24-Mar-14	24-Mar-14 N
ONTACT LEGAL DESCRIPTION	PCL 14800 SEC TBF; W 1/2 LT 3 CON 7 NIPIGON; S/T LPA83992; REDROCK	PCL 4835 SEC TBF; W 1/2 LT 4 CON 7 NIPIGON; S/T LPAB33838; REDROCK	PCL 4885 SEC TBF; W 1/2 LT S CON 7 NIPIGON; S/T LPA38952, LPA83838; REDROCK	PCL 4926 SEC TBF; E 1/2 LT 5 CON 7 NIPIGON; S/T LPA83838; REDROCK	PCL 4899 SEC TBF; E 1/2 LT 6 CON 7 NIPIGON; S/T LPA83838; REDROCK
LANDOWNER NAME LANDOWNER CONTACT					
M	624720133	624720126	624720127	624720128	624720123
CLENTID	EWT6006	EWT6007	EWT6008	EW76009	EWT6010

INTEREST TYPE	Directly Affected	Directly Affected	Directly Affected	Directly Affected	Directly Affected	Directly Affected
ROUTE TYPE	Reference	Reference	Reference	Reference	Reference	Reference
CONTACT TYPE OF NOTIFICATION	Mailout	Mailout	Mailout	Mailout	Mailout	Mailout
DATE INITIAL NOTIFICATION MAILED	24-Mar-14	24-Mar-14	24-Mar-14	24-Mar-14	24-Mar-14	24-Mar-14
LANDOWNER NAME LANDOWNER CONTACT LEGAL DESCRIPTION	PCL 4838 SEC TBF; W 1/2 L 6 CON 6 NPIGON; S/T LAR33838; REDROCK	PCL 485 1 SEC TBF, W 1/2 L 7 CON 6 NIPIGGN; 5/T LPA38338; INIPIGON	PCL 10356 SEC TBF; E 1/2 LT 7 CON 6 NIPIGON; S/T LPA84838; NIPIGON	PCL 4829 SEC TBF; E 1/2 LT 8 CON 6 NIPIGON; S/T LPA83838; NIPIGON	PCL 4831 SEC TBF; E 1/2 LT 9 CON 6 NIPIGON; S/T LPA83838; NIPIGON	PT W 1/2 LT 9 CON 5 NIPIGON PT 1 TO 7 55R6410 & PT 1 & 2 PAR104 EXCEPT PTS 3 & 4 55R13454; S/T LPA53282, LPA83991, LT228193, PPA3553 TOWNSHIP OF NIPIGON
Nid	624720124	624720086	624720087	624720079	624730071	624739527
CLIENT 1D	EW76011	EW76012	EWT6013	EW76014	EWT6015	EWT6016

INTEREST	Directly Affected	Directly Affected	Directly Affected	Directly Affected	Directly Affected	Directly Affected	Directly Affected
ROUTE TYPE	Reference	Reference	Reference	Reference	Reference	Reference	Reference
CONTACT TYPE OF NOTIFICATION	Mailout	Mailout	Mailout	Mailout	Mailout	Mailout	Mailout
DATE INITIAL NOTIFICATION MAILED		24-Mar-14	24-Mar-14	24-Mar-14	24-Mar-14 N	24-Mar-14 N	24-Mar-14 h
LANDOWINER NAME LEGAL DESCRIPTION LEGAL DESCRIPTION	W 1/2 LT 10 CON 5 NIPIGON EXCEPT LPA41467, PTS 10-17 SSR13454, PT 44 SSR13601 SUBJECT TO AN EASEMENT AS IN LPAS2121 SUBJECT TO AN EASEMENT AS IN LPAS2121 SUBJECT TO AN EASEMENT AS IN LT239096 TOWNSHIP OF NIPIGON	W 1/2 LT 10 CON 5 NIPIGON EXCEPT LPA41467 & PTS 10-17 55R13454 SUBJECT TO AN EASEMENT AS IN LPA52121 SUBJECT TO AN EASEMENT AS IN LT239096 TOWNSHIP OF NIPIGON	PT W 1/2 LT 10 CON 5 NIPIGON PT 44 5SR13601 TOWNSHIP OF NIPIGON	PT LT 10 CON 5 NIPIGON PTS 10 & 11, 55R13454 SUBJECT TO AN EASEMENT AS IN LPA28351 TOWNSHIP OF NIPIGON	PT W 1/2 LT 10 CON 5 NIPIGON PTS 12, 14 & 15 55R13454 SUBJECT TO AN EASEMENT AS IN LPA28351 TOWNSHIP OF NIPIGON	PT LT 10 CON 5 NIPIGON PTS 13 & 16, 55R13454 SUBJECT TO AN EASEMENT AS IN LPA28351 TOWNSHIP OF NIPIGON	PCL 6172 SEC TBF; PT E 1/2 LT 10 CON 5 NIPIGON AS IN LPA41466; PCL 16004 SEC TBF PT E 1/2 LT 10 CON 5 NIPIGON PT 1 & 2 55R1322; PCL 5630 SEC TBF 22 W 1/2 LT 10 CON 5 NIPIGON AS IN LPA41466 TOWNSHIP OF NIPIGON
NII	624730343	624730333	624730344	624730320	624730334	624730321	624730335
CLIENT ID	EWT6017	EWT6018	EWT6019	EWT6020	EW76021	EWT6022	EWT6023

INTEREST	Directly Affected	Directly Affected	Directly Affected	Directly Affected	Directly Affected	Directly Affected	Directly Affected	Directly Affected	Directly Affected
ROUTE TYPE	Reference	Reference	Reference	Reference	Reference	Reference	Reference	Reference	Reference
CONTACT TYPE OF NOTIFICATION	Mailout	Mailout	Mailout	Mailout	Mailout	Mailout	Mailout	Mailout	Mailout
DATE INITIAL NOTIFICATION MAILED	24-Mar-14 h	24-Mar-14 h	24-Mar-14	24-Mar-14 h	24-Mar-14	24-Mar-14	24-Mar-14	24-Mar-14	24-Mar-14
LANDOWNER NAME LANDOWNER CONTACT LEGAL DESCRIPTION	PT E 1/2 LT 10 CON 5 NIPIGON PT 12, 13, 14 &15 55R12916 SUBJECT TO AN EASEMENT IN GROSS OVER PT 13 55R12916 AS IN LPAR7825 SUBJECT TO AN EASEMENT IN GROSS OVER PT 18 55R12916 AS IN LPA47153 TOWNSHIP OF NIPIGON	PT LT 10 CON 5 NIPIGON PTS 18-20, 55R13454 SUBJECT TO AN EASEMENT AS IN LPAR7825 TOWNSHIP OF NIPIGON	PT E 1/2 LT 10 CON 5 NIPIGON PT 1, 2 & 3 PAR530, PT 2 PAR528 EXCEPT PT 1 55R1192, PTS 18-20 55R13454 & PTS 12, 13, 14 & 15 55R12916, PT 42 55R13601; 5/T LPA47153, LPA87825 TOWNSHIP OF NIPIGON	PT E 1/2 LT 10 CON S NIPIGON PT 1, 2 & 3 PAR530, PT 2 PAR528 EXCEPT PT 1 S5R1192, PTS 18-20 S5R13454 & PTS 12, 13, 14 & 15 S5R12916; S/T LPA47153, LPA87825 TOWNSHIP OF NIPIGON	PCL 5759 SEC TBF; W 1/2 LT 10 CON 4 NIPIGON; S/T LPA86398; NIPIGON	PCL 24049 SEC TBF; PT E 1/2 LT 10 CON 4 NIPIGON AS IN F80034 (SECONDLY); S/T LPA82947; NIPIGON	PCL 11978 SEC TBF; PT E 1/2 LT 10 CON 4 NIPIGON AS IN LPASS452; S/T LPA84462; NIPIGON	PT LT 10 CON 3 NIPIGON AS IN TBR393781; S/T PTA128519, RN1021, RN3907; NIPIGON	PT LT 10 LYING W OF THE E 128 ACRES CON 2 NIPIGON SRO AS IN TBR278933(SIXTEENTHLY); S/T DEBTS IN TBR278933; S/T PTA132696, RN3802, NIPIGON 20
NIA	624730307	624730324	624730345	624730325	624730187	624739520	624730199	624700016	624700021
CLIENTID	EWT6024	EWT6025	EWT6026	EWT6027	EWT6028	EWT6029	EWT6030	EWT6031	EWT6032

INTEREST	Directly Affected	Directly Affected	Directly Affected	Directly Affected	Directly Affected	Directly Affected	Directly Affected	Directly Affected	Directly Affected
ROUTE TYPE	Di Reference Af	Di Reference Af	Reference Af	Di Reference Af	Reference Di	Di Reference Af	Reference Af	Di Reference Af	Di Reference Af
CONTACT TYPE OF NOTIFICATION									
	Mailout	Mailout	Mailout	Mailout	Mailout	Mailout	Mailout	Mailout	Mailout
DATE INITIAL NOTIFICATION MAILED	24-Mar-14	24-Mar-14	24-Mar-14	24-Mar-14	24-Mar-14	24-Mar-14	24-Mar-14	24-Mar-14	24-Mar-14
LEGAL DESCRIPTION	PT E 128 ACRES LT 10 CON 2 NIPIGON AS IN TBR391567(NINTHLY) W OF THE CANADIAN PACIFIC RAILWAY, S/T RIGHT IN TBR391567; S/T PTA138283, RN3972; NIPIGON	PT E 113 ACRES LT 7 CON 2 NIPIGON; PT LT 8-9 CON 2 NIPIGON; PT E 128 ACRES LT 10 CON 2 NIPIGON; PT E 186 ACRES LT 11 CON 2 NIPIGON; PT LT 12 E OF THE W 80 ACRES CON 2 NIPIGON; NIPIGON	PT E 186 ACRES LT 11 CON 2 NIPIGON; PT E 128 ACRES LT 10 CON 2 NIPIGON; NIPIGON	PT E 128 ACRES LT 10 CON 2 NIPIGON AS IN TBR391S67(NINTHLY) E OF THE CANADIAN NATIONAL RAILWAY; S/T PTA1382383; NIPIGON	PCL 7737 SEC TBF; PT TRACT OF LAND UNDER WATER OF NIPIGON BAY NIPIGON AS IN PPA4834; S/T LPA89810; NIPIGON	PT W 80 ACRES OF LT 10 CON 1 NIPIGON SRO; PT W 80 ACRES OF LT 11 CON 1 NIPIGON AS IN TBR314316; S/T PTA128517, PTA128518; NIPIGON	E PT LT 11 CON 1 NIPIGON; S/T PTA128887; NIPIGON EXCEPT FORFEITED MINING RIGHTS, IF ANY	FIRSTLY: PT LOCATION 16891 CORRIGAL PTS 1,3,4 & 6 SSR13488; SECONDLY: MINING RIGHTS ONLY PT LOCATION CL 16891 CORRIGAL PTS 2 & 5 SSR13488; DISTRICT OF THUNDER BAY SUBJECT TO AN EASEMENT AS IN TY153486	FIRSTLY: PT LOCATION 16891 CORRIGAL PTS 1,3,4 & 6 55R13488; SECONDLY: MINING RIGHTS ONLY PT LOCATION CL 16891 CORRIGAL PTS 2 & 5 55R13488; DISTRICT OF THUNDER BAY SUBJECT TO AN EASEMENT AS IN TY153486
LANDOWNER NAME LANDOWNER CONTACT									
NIG	624700022	624700028	624700038	624700024	624700025	624700036	624700037	624669505	624669506
CLIENTID	EW76033	EWT6034	EWT6035	EWT6036	EWT6037	EWT6038	EWT6039	EWT6040	EWT6041

INTEREST	Adjacent	Adjacent	Adjacent	Adjacent	Adjacent	Adjacent	Adjacent	Adjacent	Adjacent
			Adji	Adji				Adji	
ROUTE TYPE	Reference	Reference	Reference	Reference	Reference	Reference	Reference	Reference	Reference
CONTACT TYPE OF NOTIFICATION	Mailout	Mailout	Mailout	Mailout	Mailout	Mailout	Mailout	Mailout	Mailout
DATE INITIAL NOTIFICATION MAILED		24-Mar-14	24-Mar-14	24-Mar-14	24-Mar-14	24-Mar-14	24-Mar-14	24-Mar-14	24-Mar-14
LEGAL DESCRIPTION	PCI. 4880 SEC TBF; W PT BROKEN LT 3 CON 8 NIPIGON AS IN PPA2999; S/T LPA63685; REDROCK	PCI. 4880 SEC TBF; W PT BROKEN LT 3 CON 8 NIPIGON AS IN PPA2999; S/T LPA63685; REDROCK	PCL 4973 SEC TBF; E PT BROKEN LT 4 CON 8 NIPIGON AS IN PPA3076; S/T LPA38952; REDROCK	PCL 4816 SEC TBF; W 1/2 LT 6 CON 7 NIPIGON; S/T LPA38952; REDROCK	PCL 4861 SEC TBF, E 1/2 LT 7 CON 7 NIPIGON; NIPIGON	PCL 4832 SEC TBF; W 1/2 LT 8 CON 6 NIPIGON; NIPIGON	PCL 4828 SEC TBF; W 1/2 LT 9 CON 6 NIPIGON; NIPIGON	PCL 4825 SEC TBF; E 1/2 LT 10 CON 6 NIPIGON; NIPIGON	PT LT 10 CON 5 NIPIGON PT 17, 55R13454 TOWNSHIP OF NIPIGON
LANDOWNER NAME	80	60	60	22	84	78	70	62	22
PIN	624729508	624729509	624720109	624720122	624720084	624720078	624730070	624730062	624730322
CUENTID	EWT6042	EWT6043	EWT6044	EWT6045	EWT6046	EWT6047	EWT6048	EWT6049	EWT6050

INTEREST	Adjacent	Adjacent	Adjacent	Adjacent	Adjacent	Adjacent	Adjacent	Adjacent	Adjacent
ROUTE TYPE	Reference	Reference	Reference	Reference	Reference	Reference	Reference	Reference	Reference
CONTACT TYPE OF NOTIFICATION	Mailout	Mailout	Mailout	Mailout	Mailout	Mailout	Mailout	Mailout	Mailout
DATE INITIAL NOTIFICATION MAILED		24-Mar-14 N	24-Mar-14	24-Mar-14 N	24-Mar-14	24-Mar-14	24-Mar-14 h	24-Mar-14 N	24-Mar-14 N
LANDOWNER CONTACT LEGAL DESCRIPTION	PT E1/2 LT 10 CON 5 NIPIGON PT 7, SSR12915 TOWNSHIP OF NIPIGON	PORTION OF EXISTING HIGHWAY LYING WITHIN THE EAST HALF OF LT 10 CON 5 NIPIGON, BEING PTS 8 & 9 55R12915 TOWNSHIP OF NIPIGON	PT E1/2 LT 10 CON 5 NIPIGON PTS 1,2,3,5 & 6, SSR21915 SUBJECT TO AN EASEMENT AS IN LPAS3278 SUBJECT TO AN EASEMENT AS IN LT228195 TOWNSHIP OF NIPIGON	PCL 2764 SEC TBF; E PT BROKEN LT 1 CON 8 LYON AS IN PPA1610; S/T LPA39181; DISTRICT OF THUNDER BAY	PCL 4890 SEC TBF; PT E PT BROKEN LT 1 CON 8 NIPIGON AS IN PPA3004 S/T LPA63685; S/T LPA38952; REDROCK	PCL 4890 SEC TBF; PT E PT BROKEN LT 1 CON 8 NIPIGON AS IN PPA3004 S/T LPA63685; S/T LPA38952; REDROCK	PCL 4871 SEC TBF; W 1/2 LT 2 CON 7 NIPIGON; REDROCK	PCL 4827 SEC TBF; E 1/2 LT 4 CON 7 NIPIGON S/T DEBTS IN LT168982; S/T LPAS3271, LT228250, LT228251; REDROCK	PCL 5664 SEC TBF; W 1/2 LT 5 CON 6 NIPIGON EXCEPT F5016 & F3166; S/T LPAS4087, LT228245; REDROCK
LANDOWNER NAME	2	m	<i>S</i>			g	10	2	6
D PIN	624730297	624730303	624730295	624840100	624729513	624729514	624720155	624720132	624720129
CLIENTID	EWT6051	EWT6052	EWT6053	EWT6061	EWT6062	EWT6063	EWT6067	EWT6084	EWT6102

LANDOWNER CONTACT
PCL 4812 SEC TBF, E 1/2 LT 6 CON 6 NIPIGON; S/T LPA54161, LT239810; REDROCK
PCL 14330 SEC TBF, PT W 1/2 LT 9 CON S NIPIGON PT 3 PAR104; NIPIGON
PR W1/2 LT 9 CON 5 NIPIGON PT 3 SSR13454 TOWNSHIP OF NIPIGON
A PORTION OF EXISTING HIGHWAY LYING WITHIN THE EAST HALF OF LT 10 CON S NIPIGON, BEING PTS 23 & 24 SSR12916 TOWNSHIP OF NIPIGON
PT W1/2 LT 9 CON 5 NIPIGON PT 4 55R13454 TOWNSHIP OF NIPIGON
>PCL 8587 SEC TBF; PT W 1/2 LT 9 CON S NIPIGON AS IN LPA32207 EXCEPT LPA415S0, PT 3, 4 & 5 PAR104, PT 1 TO 7 55R6410, PT 1 & 2 PAR104 RESERVING THE RIGHT-OF-WAY ONE HUNDRED AND TWENTY FEET IN WIDTH FOR THE HYDRO ELECTRIC POWER COMMISSION TRANSMISSION LINE CROSSING THE SAID LANDS; NIPIGON>
>PCL 8584 SEC TBF, PT W 1/2 LT 9 CON 5 NIPIGON AS IN LPA41550; PCL 8587 SEC TBF PT W 1/2 LT 9 CON 5, NIPIGON AS IN LPA41550; PCL 6255 SEC TBF PT E 1/2 LT 9 CON 5, NIPIGON AS IN LPA2150; PCL 6255 SEC TBF PT E 1/2 LT 9 CON 5, NIPIGON AS IN LPA21705 BEING THE KINGS HWY NO. 17; NIPIGON 24-Mar-14 >
PT LT 9 CON 5 NIPIGON PT 9 55R13454 TOWNSHIP OF NIPIGON
PT LT 9 CON 5 NIPIGON PT 1 5SR6596 EXCEPT PT 9 55R13454 TOWNSHIP OF NIPIGON
PT LT 9 CON 5 NIPIGON PT 1 TY150050 TOWNSHIP OF NIPIGON

CLIENT ID	Nid	LANDOWNER NAME LANDOWNER CONTACT LEGAL DESCRIPTION		DATE INITIAL NOTIFICATION MAILED	CONTACT TYPE OF NOTIFICATION	ROUTE TYPE	INTEREST
EWT6135	624730329	PT E 1/2 LT 9 CON 5 NIPIGON AS IN LPA42217; PT W 1/2 LT 9 CON 5 PT 4 & 5 PAR92 PT 4 & 5 PAR104 EXCEPT PT 1 S5R6596 & PT 1 TY150050 TOWNSHIP OF NIPIGON		24-Mar-14	Mailout	Reference	Adjacent
EWT6141	624730229	PCL 2512 SECTBF; W 1/2 LT 9 CON 4 NIPIGON EXCEPT LPA19669; NIPIGON		24-Mar-14	Mailout	Reference	Adjacent
EWT6142	624730230	PCL 11165 SEC TBF; E 1/2 OF W 1/2 LT 9 CON 4 NIPIGON SRO; NIPIGON		24-Mar-14	Mailout	Reference	Adjacent
EWT6143	624730231	PCL 5359 SEC TBF; PT E 1/2 LT 9 CON 4 NIPIGON EXCEPT PTS 3 TO 15 55R10628; S/T LPA70889; NIPIGON		24-Mar-14	Mailout	Reference	Adjacent
EWT6144	624739522	PCL 14711 SEC TBF; PT E 1/2 LT 10 CON 4 NIPIGON AS IN LPA83723 EXCEPT PT 1 & 2 SSR10628; S/T LPA82940; NIPIGON		24-Mar-14	Mailout	Reference	Adjacent
EWT6145	624730201	PCL 26254 SEC TBF; PT E 1/2 LT 10 CON 4 NIPIGON PT 1 & 2 55R10628; S/T LPA82940; NIPIGON		24-Mar-14	Mailout	Reference	Adjacent
EWT6146	624739523	PCL 14711 SEC TBF; PT E 1/2 LT 10 CON 4 NIPIGON AS IN LPA83723 EXCEPT PT 1 & 2 SSR10628; S/T LPA82940; NIPIGON	,,	24-Mar-14	Mailout	Reference	Adjacent
EWT6147	624730240	PCL 26253 SEC TBF; PT LT 9 CON 4 NIPIGON PT 3 TO 15 55R10628 AKA MAATA'S RD; S/T LPA70889; NIPIGON		24-Mar-14	Mailout	Reference	Adjacent
EWT6148	624700017	W 1/2 LT 9 CON 3 NIPIGON SRC; NIPIGON	.,	24-Mar-14	Mailout	Reference	Adjacent
EWT6149	624700018	E 1/2 LT 9 CON 3 NIPIGON SRO; NIPIGON		24-Mar-14	Mailout	Reference	Adjacent
EWT6150	624700026	LT 9 CON 2 NIPIGON; NIPIGON	,,	24-Mar-14	Mailout	Reference	Adjacent
EWT6151	624709501	PCL 5745 SEC TBF; PT LT 9 CON 2 NIPIGON AS IN PPA3623; S/T LPA30371; NIPIGON		24-Mar-14	Mailout	Reference	Adjacent
EWT6153	624700023	PT E 128 ACRES LT 10 CON 2 NIPIGON AS IN TBR391567(NINTHLY) BTN THE CANADIAN PACIFIC RAILWAY & THE CANADIAN NATIONAL RAILWAY, S/T RIGHT IN TBR391567; NIPIGON		24-Mar-14	Mailout	Reference	Adjacent
EWT6155	624700039	LT 9 CON 1 NIPIGON; E PT LT 10 CON 1 NIPIGON; PT W 80 ACRES OF LT 10 CON 1 NIPIGON AS IN TBR407116; LT 8 CON 1 NIPIGON SRO; NIPIGON EXCEPT FORFEITED MINING RIGHTS, IF ANY		24-Mar-14	Mailout	Reference	Adjacent
EWT6156	624730296	PT E1/2 LT 10 CON 5 NIPIGON PT 4, 55R12915 TOWNSHIP OF NIPIGON	· ·	24-Mar-14	Mailout	Reference	Adjacent

INTEREST TYPE	Adjacent	Adjacent	Adjacent	Adjacent	Adjacent	Adjacent	Adjacent	Adjacent	Adjacent	Adjacent	Adjacent
ROUTE TYPE	Reference	Reference	Reference	Reference	Reference	Reference	Reference	Reference	Reference	Reference	Reference
CONTACT TYPE OF NOTIFICATION	Mailout	Mailout	Mailout	Mailout	Mailout	Mailout	Mailout	Mailout	Mailout	Mailout	Mailout
DATE INITIAL CONTINUE	24-Mar 14	24-Mar-14 N	24-Mar-14	24-Mar-14	24-Mar-14 N	24-Mar-14	24-Mar-14 N	24-Mar-14	24-Mar-14 N	24-Mar-14 N	24-Mar-14 N
LANDOWNER NAME LEGAL DESCRIPTION LEGAL DESCRIPTION	PT E 1/2 LT 10 CON S NIPIGON PT 42 SSR13601 SUBJECT TO AN EASEMENT AS IN LPA471S3 TOWNSHIP OF NIPIGON	PT LT 10 CON 5 NIPIGON PTS 16-19 55R12916 TOWNSHIP OF NIPIGON	PT E1/2 LT 10 CON 5 NIPIGON PTS 3,4 & 10, 5SR12916 TOWNSHIP OF NIPIGON	A PORTION OF EXISTING HIGHWAY LYING WITHIN THE EAST HALF OF LT 10 CON S NIPIGON, BEING PT 20 SSR12916 TOWNSHIP OF NIPIGON	PT E 1/2 LT 10 CON S NIPIGON AS IN LPAS3694 EXCEPT PT 2 PAR528, PT 1, 2 & 3 PAR530, PT 2, 3, 4 & 5 55R1192, PT 1 & 2 55R1322, PTS 1-11 55R12916 & 24PTS 1-7 55R12915 SUBJECT TO AN EASEMENT AS IN LPAA7153 TOWNSHIP OF NIPIGON	PT E1/2 LT 10 CON 5 NIPIGON PTS 8, 9 & 11, 55R12916 SUBJECT TO AN EASEMENT AS IN LPA47153 TOWNSHIP OF NIPIGON	PCL 15842 SEC TBF; PT E 1/2 LT 10 CON 5 NIPIGON PT 1 55R1192; NIPIGON	PT E 1/2 LT 10 CON 5 NIPIGON PTS 2-4 SSR1192 SUBJECT TO AN EASEMENT AS IN LPA47153 TOWNSHIP OF NIPIGON	PT E1/2 LT 10 CON 5 NIPIGON PTS 5, 6 & 7 , 55R12916 SUBJECT TO AN EASEMENT AS IN LPA47153 TOWNSHIP OF NIPIGON	PT E 1/2 LT 10 CON 5 NIPIGON PT 21 S5R12916 TOWNSHIP OF NIPIGON	PT E 1/2 LT 10 CON 5 NIPIGON PT 22 55R12916
PIN LANDON	624730346	624730339	624730299	624730305	624730302	624730300	624730216	624730337	624730301	624730340	624730338
CUENTID	EWT6157 6	EWT6158 6	EWT6159 6	EWT6160 6	EWT6161 6	EWT6162 6	EWT6163 6	EWT6164 6	EW76165 6	EWT6166 6	EWT6167

TYPE INTEREST TYPE	Adjacent	Adjacent	Adjacent	Adjacent	Adjacent	Adjacent	Adjacent	Adjacent	Adjacent	Adjacent	Adjacent	Adjacent	Adjacent	Adjacent	
DF ROUTE TYPE	Reference	Reference	Reference	Reference	Reference	Reference	Reference	Reference	Reference	Reference	Reference	Reference	Reference	Reference	
CONTACT TYPE OF NOTIFICATION	Mailout	Mailout	Mailout	Mailout	Mailout	Mailout	Mailout	Mailout	Mailout	Mailout	Mailout	Mailout	Mailout	Mailout	
DATE INITIAL NOTIFICATION MAILED	24-Mar-14	24-Mar-14	26-Mar-14	26-Mar-14	24-Mar-14	24-Mar-14	24-Mar-14	24-Mar-14	24-Mar-14	24-Mar-14	24-Mar-14	24-Mar-14	24-Mar-14	24-Mar-14	
PIN LANDOWNER NAME LANDOWNER CONTACT LEGAL DESCRIPTION	PT E 1/2 LT 10 CON 5 NIPIGON PT 5 55R1192 TOWNSHIP OF NIPIGON	624730298.	PT E 1/2 LT 10 CON 5 NIPIGON AS IN LPAS3694 EXCEPT PT 2 PARS28, PT 1, 2 & 3 PARS30, PT 2, 3, 4 & 5 S5R1192, PT 1 & 2 S5R1322, PTS 1-11 S5R12916 & PTS 1-7 S5R12915, PTS 1-7 S5	624730341.	624730198	PCL 24049 SEC TBF; PT E 1/2 LT 10 CON 4 NIPIGON AS IN F80034 (SECONDLY); S/T LPA82947; NIPIGON	624700303	PT LT 10 CON 3 NIPIGON SRO PARTS 3 & 4 55R9315 AKA MAATA'S RD; NIPIGON EXCEPT FORFEITED MINING RIGHTS, IF ANY	624700010	FT LT 10 CON 3 NIPIGON SRO PT 5 55R9315; S/T RN1021; NIPIGON	PT LT 10 CON 3 NIPIGON SRO PT 6 55R9315; NIPIGON	PCL 6190 SEC TBF; E 1/2 LT 11 CON 4 NIPIGON; S/T LPAS61SB; NIPIGON	W 1/2 LT 11 CON 3 NIPIGON; S/T RN4095; NIPIGON EXCEPT FORFEITED MINING RIGHTS, IF ANY	624700012.	
CLIENTID															
3	EWT6168	EWT6169	EWT6170	EWT6171	EWT6172	EWT6173	EWT6174	EWT6175	EWT6176	EWT6177	EWT6178	EWT6179	EWT6180	EWT6181	

INTEREST TYPE	Adjacent	Adjacent	Adjacent	Adjacent	Adjacent	Adjacent	Adjacent	Directly Affected	Directly Affected	Directly Affected	Directly Affected
ROUTE TYPE	Reference	Reference	Reference	Reference	Reference	Reference	Reference	Reference	Reference	Reference	Reference
CONTACT TYPE OF NOTIFICATION	Mailout	Mailout	Mailout	Mailout	Mailout	Mailout	Mailout	Mailout	Mailout	Mailout	Mailout
DATE INITIAL CC NOTIFICATION MAILED		24-Mar-14 Ma	24-Mar-14 Ma	24-Mar-14 Ma	24-Mar-14 Ma	24-Mar-14 Ma	24-Mar-14 Ma	24-Mar-14 Ma	24-Mar-14 Ma	24-Mar-14 Ma	24-Mar-14 Ma
LANDOWNER CONTACT LEGAL DESCRIPTION N	PT E 186 ACRES LT 11 CON 2 NIPIGON AS IN TBR391567 (TENTHLY) W OF CANADIAN PACIFIC RAILWAY; NIPIGON	PT E 186 ACRES LT 11 CON 2 NIPIGON; PT LT 12 E OF THE W 80 ACRES CON 2 NIPIGON AS IN TBR429931; S/T & T/W TBR429931; NIPIGON	PT E 186 ACRES LT 11 CON 2 NIPIGON AS IN TBR391567 (TENTHLY) BTN THE CANADIAN PACIFIC RAILWAY & THE CANADIAN NATIONAL RAILWAY; S/T THE 24-N. RIGHT IN TBR391567; NIPIGON	PT E 186 ACRES LT 11 CON 2 NIPIGON AS IN TBR391567 (TENTHLY) E OF CANADIAN NATIONAL RAILWAY; NIPIGON	LT 12 CON 1 NIPIGON; NIPIGON EXCEPT FORFEITED MINING RIGHTS, IF ANY	PCL 8S84 SEC TBF; PT W 1/2 LT 9 CON 5 NIPIGON AS IN LPA32190 EXCEPT LPA41550, LPA71914, LPA75323, LPA76242, LT115840 & LT117520; NIPIGON 24-N	PT W 1/2 LT 9 CON 5 NIPIGON PT 1 TO 7 55R6410 & PT 1 & 2 PAR104 EXCEPT PTS 3 & 4 55R13454; 5/T LPA53282, LPA83991, LT228193, PRA3553 24-W	CANADIAN PACIFIC RAILWAY LANDS IN THE TOWNISHIP OF CORRIGAL; DISTRICT OF THUNDER BAY	CANADIAN PACIFIC RAILWAY LANDS IN THE TOWNSHIP OF PATIENCE; DISTRICT OF THUNDER BAY	SURFACE RIGHTS ONLY LOCATION CL 15750 LAHONTAN PT 1 SSR13001 AS IN CROWN PATENT TY106974; DISTRICT OF THUNDER BAY	PCL 7217 SEC TBF; MINING CLAIM TB 10877 PRISKE SITUATE NE OF SCHREIBER; DISTRICT OF THUNDER BAY
LANDOWNER NAME	9900	0052	90058	0900	0034	0233	9256	0026	9900	0215	9886
CLIENT ID PIN	EWT6183 624700056	EWT6184 624700052	EWT6185 624700058	EWT6186 624700060	EWT6187 624700034	EWT6192 624730233	EWT6195 624739526	EWT7001 624660026	EWT7002 624650066	EWT7003 624600215	EWT7004 624580586

INTEREST	Directly Affected	Directly Affected	Directly Affected	Directly Affected	Directly Affected	Directly Affected	Directly Affected	Adjacent	Adjacent	Adjacent	Adjacent	Adjacent
ROUTE TYPE	Reference	Reference	Reference	Reference	Reference	Reference	Reference	Reference	Reference	Reference	Reference	Reference
CONTACT TYPE OF NOTIFICATION	Mailout	Mailout	Mailout	Mailout	Mailout	Mailout	Mailout	Mailout	Mailout	Mailout	Mailout	Mailout
DATE INITIAL NOTIFICATION MAILED	24-Mar-14	24-Mar-14	24-Mar-14	24-Mar-14	24-Mar-14	24-Mar-14	24-Mar-14	24-Mar-14	24-Mar-14	26-Mar-14	24-Mar-14	24-Mar- <u>1</u> 4
LEGAL DESCRIPTION	PCL 8876 SEC TBF, PT LOCATION JK 315 STREY WITHIN THE LIMITS OF STREY TOWNSHIP AS IN PPAS365 EXCEPT LPA42665; S/T LPA83730; TERRACE BAY	PCL 8876 SEC TBF; PT LOCATION JK 315 STREY BEING PT OF TRANS-CANADA HWY 17 AS IN LPA42665; TERRACE BAY	PCL 8876 SEC TBF; PT LOCATION JK 315 STREY WITHIN THE LIMITS OF STREY TOWNSHIP AS IN PPA5365 EXCEPT LPA42665; S/T LPA83730; TERRACE BAY	PCL 8876 SEC TBF; PT LOCATION JK 315 STREY BEING PT OF TRANS-CANADA HWY 17 AS IN LPA42665; TERRACE BAY	PCL 8876 SEC TBF; PT LOCATION JK 315 STREY WITHIN THE LIMITS OF STREY TOWNSHIP AS IN PPAS365 EXCEPT LPA42665; S/T LPA83730; TERRACE BAY	PCL 8876 SEC TBF, LOCATION JK 316 SYINE AS IN LPAS36S EXCEPT LPA42665; S/T LPA83730; DISTRICT OF THUNDER BAY	PT LOCATION V3 SYINE/TUURI; PT MINING LOCATION V4 SYINE; PT MINING LOCATION V5 SYINE; RIGHT OF WAY OF THE RAILWAY RUNNING THROUGH THE TOWNSHIP OF SYINE AS SHOWN ON PL OF SURVEY PA87 EXCEPT TBR378268; DISTRICT OF THUNDER BAY	PCL 15063 SEC TBF; SUMMER RESORT LT 15 PL M190 CORRIGAL; DISTRICT OF THUNDER BAY	PCL 21116 SEC TBF; PT LOCATION HM 156 CORRIGAL & OF BLK "B" PL M-190 PT 1 55R5294; DISTRICT OF THUNDER BAY	PT LOCATION CL 16806 BEING PT BLK B IN FRONT OF LT 14 PL M190 CORRIGAL PT 1 55R13473; SAVING, EXCEPTING & RESERVING ALL ORES, MINES OR MINERALS AS IN CROWN PATENT TY171436; DISTRICT OF THUNDER BAY	PCL 12509 SEC TBF; SUMMER RESORT LT 14 PL M190 CORRIGAL; DISTRICT OF THUNDER BAY	PCL 12796 SEC TBF; SUMMER RESORT LT 12 PL M190 CORRIGAL; DISTRICT OF THUNDER BAY
I LANDOWNER NAME LANDOWNER CONTACT	568	508	510	609	503	122	064	020	021	028	019	017
CLIENT ID PIN	EWT7005 624579568	EWT7006 624579508	EWT7007 624579510	EW17008 624579509	EWT7009 624579503	EWT7010 624560122	EWT7011 624560064	EWT7012 624660020	EWT7013 624660021	EWT7014 624660028	EWT7015 624660019	EWT7016 624660017

INTEREST	Adjacent	Adjacent	Adjacent	Adjacent	Adjacent	Adjacent	Adjacent	Adjacent	Adjacent	Adjacent	Adjacent	Adjacent	Adjacent	Adjacent	Adjacent	Adjacent
ROUTE TYPE	Reference	Reference	Reference	Reference	Reference	Reference	Reference	Reference	Reference	Reference	Reference	Reference	Reference	Reference	Reference	Reference
CONTACT TYPE OF NOTIFICATION	Mailout	Mailout	Mailout	Mailout	Mailout	Mailout	Mailout	Mailout	Mailout	Mailout	Mailout	Mailout	Mailout	Mailout	Mailout	Mailout
DATE INITIAL NOTIFICATION MAILED	24-Mar-14	24-Mar-14	24-Mar-14	24-Mar-14	26-Mar-14	26-Mar-14	24-Mar-14	24-Mar-14	24-Mar-14	26-Mar-14	24-Mar-14	24-Mar-14	24-Mar-14	26-Mar-14	24-Mar-14	24-Mar-14
LANDOWNER NAME LANDOWNER CONTACT LEGAL DESCRIPTION	PCL 2,1025 SEC TBF; PT LOCATION HM 156 CORRIGAL BEING THAT PT OF BLOCK ""B"" PT 2 55R5294; DISTRICT OF THUNDER BAY	PCL 21026 SEC TBF; PT BLK ""B"" PL M190 CORRIGAL & ALSO PT OF LOCATION HM-156 IN THE SAID TWP OF CORRIGAL PT 3 55R5294 5/T DEBTS IN F12280; DISTRICT OF THUNDER BAY	R RESORT LT 11 PL M190 CORRIGAL S/T DEBTS IN F15636; DISTRICT OF THUNDER BAY	PCL 13578 SEC TBF; SUMMER RESORT LT 10 PL M190 CORRIGAL; DISTRICT OF THUNDER BAY	PT LOCATION CL 16806 BEING PT BLK B IN FRONT OF LT 10 PL M190 CORRIGAL PT 2 SSR13473; SAVING, EXCEPTING & RESERVING ALL ORES, MINES OR MIN	PT LOCATION CL 16806 BEING PT BLK B IN FRONT OF LT 9 PL M190 CORRIGAL PT 3 SSR13473; SAVING, EXCEPTING & RESERVING ALL ORES, MINES OR MINERALS AS IN CROWN PATENT TY171439; DISTRICT OF THUNDER BAY	PCL 11983 SEC TBF; SUMMER RESORT LT 9 PL M190 CORRIGAL; DISTRICT OF THUNDER BAY	PCL 12471 SEC TBF; SUMMER RESORT LT 8 PL M190 CORRIGAL; DISTRICT OF THUNDER BAY	PCL 21201 SEC TBF; PT LOCATION HM 156 CORRIGAL BEING PT BLK ""B"" PT 4 55R5294; DISTRICT OF THUNDER BAY	PT LOCATION CL 16806 BEING PT BLK B IN FRONT OF LT 7 PL M190 CORRIGAL PT 4 SSR13473; SAVING, EXCEPTING & RESERVING ALL ORES, MINES OR MINES AS IN CROWN PATENT TY171444; DISTRICT OF THUNDER BAY	PCL 12283 SEC TBF; SUMMER RESORT LT 7 PL M190 CORRIGAL; DISTRICT OF THUNDER BAY	PCL 17690 SEC TBF; PT LT 6 PL M190 CORRIGAL PT 1 S5R2679; DISTRICT OF THUNDER BAY	PCL 11828 SEC TBF; PT SUMMER RESORT LT 6 PL M190 CORRIGAL PT 2 SSR2679; DISTRICT OF THUNDER BAY	PT LOCATION CL 16806 BEING PT BLK B IN FRONT OF LT 6 PL M190 CORRIGAL PT 6 55R13473; SAVING, EXCEPTING & RESERVING ALL ORES, MINES OR MINES OR MINES OR MINES AS IN CROWN PATENT TY171445; DISTRICT OF THUNDER BAY	PCL 21214 SEC TBF; PT LOCATION HM 156 CORRIGAL COMPOSED OF THAT PORTION OF BLK ""B"" PL M190 PT 5 55R5294; DISTRICT OF THUNDER BAY	PCL 11895 SEC TBF; SUMMER RESORT LT S PL M190 CORRIGAL; DISTRICT OF THUNDER BAY
NIA	624660018	624660016	624660015	624660014	624660029	624660030	624660025	624660012	624660013	624660031	624660011	624660010	624660009	624660032	624660008	624660007
CLIENTID	EWT7017	EWT7018	EWT7019	EWT7020	EWT7021	EWT7022	EWT7023	EWT7024	EWT7025	EWT7026	EWT7027	EWT7028	EWT7029	EWT7030	EWT7031	EWT7032

CLIENTID	PilN	LANDOWNER NAME LANDOWNER CONTACT LEGAL DESCRIPTION	DATE INITIAL NOTIFICATION MAILED	CONTACT TYPE OF NOTIFICATION	F ROUTE TYPE	INTEREST
EWT7033	624669501	PCL 11982 SEC TBF; SUMMER RESORT LT 4 PL M190 CORRIGAL; DISTRICT OF THUNDER BAY	24-Mar-14	Mailout	Reference	Adjacent
EWT7034	624660006	PCL 21268 SEC TBF; PT LOCATION HM 156 CORRIGAL BEING THAT PT OF BLK B PL M190 PT 6 55R5294; DISTRICT OF THUNDER BAY	24-Mar-14	Mailout	Reference	Adjacent
EWT7035	624669504	PCL 12182 SEC TBF; SUMMER RESORT LT 3 PL M190 CORRIGAL; DISTRICT OF THUNDER BAY	24-Mar-14	Mailout	Reference	Adjacent
EWT7036	624660004	PCL 21064 SEC TBF; PT LOCATION HM 156 CORRIGAL BEING THAT PT OF BLK B PL M-190 PT 7 55R5294; DISTRICT OF THUNDER BAY	24-Mar-14	Mailout	Reference	Adjacent
EWT7037	624669502	PCL 11982 SEC TBF; SUMMER RESORT LT 4 PL M190 CORRIGAL; DISTRICT OF THUNDER BAY	24-Mar-14	Mailout	Reference	Adjacent
EWT7038	624669503	PCL 12182 SEC TBF; SUMMER RESORT LT 3 PL M190 CORRIGAL; DISTRICT OF THUNDER BAY	24-Mar-14	Mailout	Reference	Adjacent
EWT7039	624660002	PCL 21117 SEC TBF; PT LOCATION HM 156 CORRIGAL BEING THAT PT OF BLK B PL M-190 PT 8 SSR5294; DISTRICT OF THUNDER BAY	24-Mar-14	Mailout	Reference	Adjacent
EWT7040	624660001	PCL 12513 SEC TBF; SUMMER RESORT LT 2 PL M190 CORRIGAL; DISTRICT OF THUNDER BAY	24-Mar-14	Mailout	Reference	Adjacent
EWT7041	624659506	PCL 11362 SEC TBF; MINING CLAIM TB 44258 PATIENCE AS IN PPA6579; DISTRICT OF THUNDER BAY	24-Mar-14	Mailout	Reference	Adjacent
EWT7042	624659504	PCL 11361 SEC TBF; MINING CLAIM TB 44257 PATIENCE AS IN PPA6578; DISTRICT OF THUNDER BAY	24-Mar-14	Mailout	Reference	Adjacent
EWT7043	624659507	PCL 11362 SEC TBF; MINING CLAIM TB 442S8 PATIENCE AS IN PPA6579; DISTRICT OF THUNDER BAY	24-Mar-14	Mailout	Reference	Adjacent
EWT7044	624659505	PCL 11361 SEC TBF; MINING CLAIM TB 44257 PATIENCE AS IN PPA6578; DISTRICT OF THUNDER BAY	24-Mar-14	Mailout	Reference	Adjacent
EWT 7045	624630033	PCL 14401 SEC TBF; LOCATION BJ204 MCALLISTER AS IN PPA7786; DISTRICT OF THUNDER BAY	24-Mar-14	Mailout	Reference	Adjacent
EWT7048	624610003	PCL 8701 SEC TBF, SUMMER RESORT LOCATION JK 26S YESNO; DISTRICT OF THUNDER BAY	24-Mar-14	Mailout	Reference	Adjacent
EWT7049	624590083	PCL 22016 SEC TBF; SUMMER RESORT LT 7 PL M266 KILLRAINE; DISTRICT OF THUNDER BAY	24-Mar-14	Mailout	Reference	Adjacent
EW17050	624590082	PCL 19223 SEC TBF; SUMMER RESORT LT 6 PL M266 KILLRAINE; DISTRICT OF THUNDER BAY	24-Mar-14	Mailout	Reference	Adjacent
EWT7051	624590081	PCL 20797 SEC TBF; SUMMER RESORT LT S PL M266 KILLRAINE; DISTRICT OF THUNDER BAY	24-Mar-14	Mailout	Reference	Adjacent

CLIENTID	Nid	LANDOWNER NAME LANDOWNER CONTACT LEGAL DESCRIPTION	DATE INITIAL NOTIFICATION MAILED	CONTACT TYPE OF NOTIFICATION	ROUTE TYPE	INTEREST TYPE
EWT7052	624590087	PCL 11033 SEC TBF; SUMMER RESORT LT 72 PL M94A KILLRAINE; DISTRICT OF THUNDER BAY	24-Mar-14	Mailout	Reference	Adjacent
EWT7053	624590107	PCL 22493 SECTBF; PT LOCATION HM 233 KILLRAINE; PT LT 73 PL M94A KILLRAINE; PT RDAL IN FRONT OF LT 73 PL M94A KILLRAINE PT 1.&. 2 55R6209; DISTRICT OF THUNDER BAY	24-Mar-14	Mailout	Reference	Adjacent
EWT7054	624590110	PCL 2250S SEC TBF; PT LOCATION HM 233 KILLRAINE; PT LT 73 PL M94A KILLRAINE; PT RDAL IN FRONT OF LT 73 PL M94A KILLRAINE PT 3 & 4 55R6209; DISTRICT OF THUNDER BAY	24-Mar-14	Mailout	Reference	Adjacent
EWT7055	624590108	PCL 22494 SEC TBF; PT LOCATION HM 233 KILLRAINE; PT RDAL IN FRONT OF LT 72 PL M94A KILLRAINE PT 5 5SR6209; DISTRICT OF THUNDER BAY	24-Mar-14	Mailout	Reference	Adjacent
EWT7056	624590109	PCL 22495 SEC TBF; PT LOCATION HM 233 KILLRAINE; PT RDAL IN FRONT OF LT 71 PL M94A KILLRAINE PT 6 5SR6209; DISTRICT OF THUNDER BAY	24-Mar-14	Mailout	Reference	Adjacent
EWT7057	624590086	PCL 9810 SEC TBF; SUMMER RESORT LT 71 PL M94A KILLRAINE; DISTRICT OF THUNDER BAY	24-Mar-14	Mailout	Reference	Adjacent
EWT7058	624590085	PCL 9992 SEC TBF; SUMMER RESORT LT 70 PL M94A KILLRAINE; DISTRICT OF THUNDER BAY	24-Mar-14	Mailout	Reference	Adjacent
EWT7059	624590111	PCL 22506 SEC TBF; PT LOCATION HM 233 KILLRAINE; PT RDAL IN FRONT OF LT 70 PL M94A KILLRAINE PT 7 55R6209; DISTRICT OF THUNDER BAY	24-Mar-14	Mailout	Reference	Adjacent
EWT7060	624590106	PCL 22446 SEC TBF; PT RDAL IN FRONT OF LT 69 PL M94A KILLRAINE; PT LOCATION HM 233 KILLRAINE PT 8 SSR6209; DISTRICT OF THUNDER BAY	24-Mar-14	Mailout	Reference	Adjacent
EWT7061	624590084	PCL 11692 SEC TBF; SUMMER RESORT LT 69 PL M94A KILLRAINE; DISTRICT OF THUNDER BAY	24-Mar-14	Mailout	Reference	Adjacent
EWT7063	624590103	PCL 27233 SEC TBF; LOCATION CL 12150 KILLRAINE PT 1, SSR11570; DISTRICT OF THUNDER BAY	24-Mar-14	Mailout	Reference	Adjacent
EWT7064	624580459	PCL 9599 SEC TBF; MINING CLAIM TB 13128 PRISKE (RECORDED AS TB 35349); EXCEPT MINING RIGHTS AS IN TY158542 TOWNSHIP OF SCHREIBER	15-Apr-14	Mailout	Reference	Adjacent
EWT7065	624579565	PCL 9996 SEC TBF; SCHEDULE "C" PT LOCATION JK 305 PRISKE/STREY; SCHEDULE "D" PT UNSURVEYED LANDS STREY LYING BTN LOCATION JK 306 AND LOCATION JK 315; SCHEDULE "E" PT LOCATION JK 307 STREY BEING PT OF THE LAND OF THE RIVER BED OF AGUASABON RIVER AS IN LPA4	24-Mar-14	Mailout	Reference	Adjacent
EWT7066	624571221	PT LOCATION JK 306 STREY S/T LPA43496 PARTIALLY RELEASED BY LT152053 TOWNSHIP OF TERRACE BAY	24-Mar-14	Mailout	Reference	Adjacent
EWT7068	624560027	PCL 10167 SEC TBF; SUMMER RESORT LOCATION TW19 SYINE ON JACKFISH LAKE AS IN PPA6030; DISTRICT OF THUNDER BAY	26-Mar-14	Mailout	Reference	Adjacent
EWT7069	624560028	PCL 11289 SEC TBF; SUMMER RESORT LOCATION PJ 56 SYINE ON JACKFISH LAKE AS IN PPA6550; DISTRICT OF THUNDER BAY	24-Mar-14	Mailout	Reference	Adjacent

INTEREST	Adjacent	Adjacent	Adjacent	Adjacent	Adjacent	Adjacent	Adjacent	Adjacent	Adjacent	Adjacent	Adjacent	Adjacent	Adjacent	Directly Affected	Directly Affected
ROUTE TYPE	Reference	Reference	Reference	Reference	Reference	Reference	Reference	Reference	Reference	Reference	Reference	Reference	Reference	Reference	Reference
CONTACT TYPE OF NOTIFICATION	Mailout	Mailout	Mailout	Mailout	Mailout	Mailout	Mailout	Mailout	Mailout	Mailout	Mailout	Mailout	Mailout	Mailout	Mailout
DATE INITIAL NOTIFICATION MAILED		24-Mar-14	24-Mar-14	24-Mar-14	24-Mar-14	24-Mar-14	24-Mar-14	24-Mar-14	24-Mar-14	24-Mar-14	24-Mar-14	24-Mar-14	24-Mar-14	24-Mar-14	24-Mar-14
LANDOWNER NAME LANDOWNER CONTACT LEGAL DESCRIPTION	PCL 11999 SEC TBF; SUMMER RESORT LOCATION PJ 85 SYINE AS IN PPA6818; DISTRICT OF THUNDER BAY	PCL 12715 SEC TBF; SUMMER RESORT LOCATION PJ 86 SYINE AS IN PPA7154; DISTRICT OF THUNDER BAY	PCL 13529 SEC TBF; SUMMER RESORT LOCATION P.J87 SYINE AS IN PPA7589; DISTRICT OF THUNDER BAY	PCL 22830 SEC TBF; PT LOCATION TW 258 SYINE PT 1 SSR6569; DISTRICT OF THUNDER BAY	PCL 11890 SEC TBF; SUMMER RESORT LOCATION PJ 88 SYINE AS IN PPA6772; DISTRICT OF THUNDER BAY	PCL 11278 SEC TBF; SUMMER RESORT LOCATION NM 2 SYINE ON JACKFISH LAKE AS IN PPA6545; DISTRICT OF THUNDER BAY	MINING LOCATION 35-E EAST OF JACK FISH BAY SYINE; DISTRICT OF THUNDER BAY	PCL 14399 SEC TBF; PT LOCATION BJ 202 SYINE AS IN PPA7784; DISTRICT OF THUNDER BAY	PCL 13333 SEC TBF; PT SUMMER RESORT LOCATION J.K288 SYINE AS IN PPA7545; DISTRICT OF THUNDER BAY	PCL 25287 SEC TBF; SUMMER RESORT LT 8 PL M344 TUURI SRO; PT LOCATION TW 296 TUURI COMPOSED OF THAT PT IN FRONT OF LT 8 PL M344, PT 8 55R7968; DISTRICT OF THUNDER BAY	PCL 24019 SEC TBF; PT LOCATION TW 296 TUURI COMPOSED OF THAT PT IN FRONT OF LT 7 PL M344, PT 7 55R7968; DISTRICT OF THUNDER BAY	PCL 19217 SEC TBF; SUMMER RESORT LT 7 PL M344 TUURI ON SANTOY LAKE; DISTRICT OF THUNDER BAY	PCL STREETS-1 SEC M344; SANTOY DR PL M344 TUUR!; DISTRICT OF THUNDER BAY	PCL 26303 SEC TBF; QUARRY CLAIM T.B. 1927 TUURI ON PRAIRIE RIVER SRO; DISTRICT OF THUNDER BAY	CANADIAN PACIFIC RAILWAY LANDS IN THE TOWNSHIP OF WALSH; DISTRICT OF THUNDER BAY
PIN LAN	624560030	624560031	624560032	624560033	624560034	624560035	624560118	624560036	624560037	624550008	624550015	624550007	624550021	624550028	624540015
CLIENTID	EWT7070	EWT7071	EWT7072	EWT7073	EWT7074	EWT7075	EWT7076	EWT7077	EWT7078	EWT7079	EWT7080	EWT7081	EWT7082	EWT8001	EWT8002

INTEREST TYPE	Directly Affected	Directly Affected	Directly Affected	Directly Affected	Directly Affected	Directly Affected	Directly Affected	Directly Affected
ROUTE TYPE	Reference	Reference	Reference	Reference	Reference	Reference	Reference	Reference
CONTACT TYPE OF NOTIFICATION	Mailout	Mailout	Mallout	Mailout	Mailout	Mailout	Mailout	Mailout
DATE INITIAL NOTIFICATION MAILED	24-Mar-14	24-Mar-14	24-Mar-14	24-Mar-14	24-Mar-14	24-Mar-14	24-Mar-14	24-Mar-14
LEGAL DESCRIPTION	MINING LOCATION 48-C WEST LITTLE PIC RIVER WALSH AS IN TBR163S99(TENTHLV); DISTRICT OF THUNDER BAY	MINING LOCATION 48-C WEST LITTLE PIC RIVER WALSH AS IN TBR163599(TENTHLY); DISTRICT OF THUNDER BAY	CANADIAN PACIFIC RAILWAY LANDS IN THE TOWNSHIP OF MCCOY; MARATHON	PCL 470 SEC MF; MINING CLAIM TB 1988 MCCOY SITUATE N OF THE TOWNSHIP OF PIC RESERVING THE SURFACE RIGHTS ON AND OVER A STRIP OF LAND ONE CHAIN IN PERPENDICULAR WIDTH ALONG THE SHORE OF LAKE SUPERIOR; DISTRICT OF THUNDER BAY	>PCL 469 SEC MF. MINING CLAIM TB 1986 MCCOY SITUATE N OF THE TOWNSHIP OF PIC RESERVING THE SURFACE RIGHTS ON AND OVER A STRIP OF LAND ONE CHAIN IN PERPENDICULAR WIDTH ALONG THE SHORE OF LAXE SUPERIOR; S/T LPA84479; EXCEPT MINING RIGHTS AS IN TY1S8542; DISTRICT OF THUNDER BAY>	>PCL 13643 SEC TBF; MINING CLAIM T.B103737 MCCOY BEING LAND AND LAND UNDER THE WATER OF PT OF ANSLER CREEK WITHIN THE LIMITS OF THIS MINING CLAIM SAVING AND EXCEPTING THEREOUT AND THEREFROM THE SURFACE RIGHTS ON AND OVER THE ROW OF THE TRANSMISSION LINE OF THE HYDRO-ELECTRIC POWER COMMISSION OF ONTARIO CROSSING THE SAID LANDS; EXCEPT MRO AS IN LT350400; S/T LPA84837; DISTRICT OF THUNDER BAY>	PCL 13642 SECTBF; MINING CLAIM T.B101718 MCCOY EXCEPT MRO AS IN LT1S0400; DISTRICT OF THUNDER BAY	PCL 13639 SEC TBF; MINING CLAIM T.B. 101715 MCCOY EXCEPT MRO AS IN LT150400; S/T LPA84837; DISTRICT OF THUNDER BAY
LANDOWNER NAME LANDOWNER CONTACT								
PIN	624549501	624549502	624510013	624510003	624510002	624510009	624510010	624510007
CLIENTID	EWT8003	EWT8004	EWT8005	EWT8006	EWT8007	EWT8008	EWT8009	EWT8010

INTEREST TYPE	Directly Affected	Directly Affected	Directly Affected	Directly Affected	Directly Affected	Directly Affected	Directly Affected	Adjacent	Adjacent	Adjacent
ROUTE TYPE	Reference	Reference	Reference	Reference	Reference	Reference	Reference	Reference	Reference	Reference
CONTACT TYPE OF NOTIFICATION	Mailout	Mailout	Mailout	Mailout	Mailout	Mailout	Mailout	Mailout	Mailout	Mailout
DATE INITIAL NOTIFICATION MAILED	24-Mar- <u>1</u> 4	24-Mar-14	24-Mar-14	24-Mar-14	24-Mar-14	24-Mar-14	24-Mar-14	24-Mar-14	24-Mar-14	24-Mar-14
R NAME LANDOWNER CONTACT LEGAL DESCRIPTION	PCL 13640 SEC TBF; MINING CLAIM T.B101716 MCCOY BEING LAND AND UNDER THE WATER OF A SMALL UNNAMED CREEK WITHIN THE LIMITS OF THIS MINING CLAIM EXCEPT MRO AS IN LT150400; S/T LPA84837; DISTRICT OF THUNDER BAY	PCL 14812 SEC TBF; LOCATION HY 92 PIC PT 1 PAR293; MARATHON	PCL 19933 SECTBF; PT LT 19 CON 10 PIC PT 2 & 11 MISC321; PT LT 20 CON 10 PIC PT 3 SSR5591, PT 3, 6, 7, 12, 13 MISC321; PT MINING CLAIM TB 7226 PIC 2	PCL 2432S SEC TBF; LOCATION TW 301 PIC PT 1 SSR8125 SRO; MARATHON	PCL 24873 SEC TBF; LOCATION CL 6964 PIC; PT LT 4 CON 6 PIC; PT LT 5 CON 6 PIC; PT LT 6 CON 6 PIC; PT LT 7 CON 6 PIC; PT LT 4 CON 7 PIC; PT LT 5 CON 7 PIC 2 PT LT 5 CON 7 PIC; PT LT 5 CON 7 PIC 2 PT LT 5 CON 7 PIC; PT LT 5 CON 7 PIC 2 PT LT 5 CON 7 PIC; PT LT 5 CON 7 PIC 2 PT LT 5 CON 7 PIC; PT LT 5 CON 7 PIC 2 PT LT 5 CON 7 PIC; PT LT 5 CON 7 PIC 2 PT LT 5 CON 7 PIC; PT LT 5 CON 7 PIC 2 PT LT 5 CON 7 PIC; PT LT 5 CON 7 PIC 3 PT LT 5 CON 7 PIC; PT LT 5 CON 7 PIC 3 PT LT 5 CON 7 PIC; PT LT 5 CON 7 PIC 3 PT LT 5 CON 7 PT LT 5 C	PCL 2929 SEC TBL; MINING LOCATION CLM 271 LECOURS BEING LAND AND LAND UNDER THE WATERS OF ROUS LAKE AND THE UNNAMED PONDS AND CREKS, PT 1, 2, 3, 4, 5, 6, 7, 8 5SR5683, COMPRISING MINING CLAIMS TB-667235, TB-667236, TB-667237, TB-674747, TB-674751, TB-687611, TB-687612, TB-687613, TB-687634, TB-687630, TB-674905, TB-675237, TB-675328, TB-687611, TB-687613, TB-687614, TB-687636, TB-687637, TB-687637, TB-687630, TB-687641 AS IN LT195176; DISTRICT OF THUNDER BAY	—>PCL 13040 SEC TBF, ALL THOSE PARCELS OR TRACTS OF LAND AND LAND COVERED WITH WATER BOMBY/BROTHERS BEING COMPOSED OF ALL THOSE PORTIONS OF LAND AND LAND COVERED WITH WATER COMPRISING THE RIGHT-OF-WAY, BALLAST PITS AND STATION GROUINDS REQUIRED FOR THE BRANKL LINE OF THE CANADIAN PACIFIC RAILWAY COMPANY, LOCATED ON CROWN LANDS, ONTARIO, AND EXTENDING FROM THE MAIN LINE OF THE CANADIAN PACIFIC RAILWAY, AT STRUTHERS, ON THE HERON BAY SUBDIVISION OF THE SAID RAILWAY IN GEOGRAPHIC TOWNSHIP OF BOMBY TO THE GEOGRAPHIC TOWNSHIP OF GEMMELL, IN THE IMPROVEMENT DISTRICT OF MANITOUWADGE AS SHOWN OUTLINED IN RED ON PL OF SURVEY 4565 WITHIN THE LIMITS OF THE TOWNSHIPS OF BOMBY & BROTHERS EXCEPT MRO PT 13 558787; DISTRICT OF THUNDER BAY —>	PCL 4737 SEC TBF; QUARRY CLAIM TB1928 TUURI ON PRAIRIE RIVER EXCEPT MRO AS IN F95052; DISTRICT OF THUNDER BAY	PCL 5958 SEC TBF; MINING CLAIM T.B. 3731 WALSH BEING PT MINING LOCATION C 47; DISTRICT OF THUNDER BAY	PCL 5847 SEC TBF; SUMMER RESORT LOCATION J.K. 165 COLDWELL; DISTRICT OF THUNDER BAY
PIN LANDOWNER NAME	624510008	624481492	624480383	624481786	624489521	624470010	624469508	624550029	624540005	624520003
CLIENT ID	EWT8011 6	EWT8012 6	EW78013 6	EWT8014 6	EWT8015 6	EWT8016 6	EW78017 6	EWT8018 6	EWT8019 6	EWT8020

INTEREST	Adjacent	Adjacent	Adjacent	Adjacent	Adjacent	Adjacent	Adjacent	Adjacent	Adjacent	Adjacent	Adjacent	Adjacent	Adjacent	Adjacent
ROUTE TYPE	Reference	Reference	Reference	Reference	Reference	Reference	Reference	Reference	Reference	Reference	Reference	Reference	Reference	Reference
CONTACT TYPE OF NOTIFICATION	Mailout	Mailout	Mailout	Mailout	Mailout	Mailout	Mailout	Mailout	Mailout	Mailout	Mailout	Mailout	Mailout	Mailout
DATE INITIAL NOTIFICATION MAILED	24-Mar-14	24-Mar-14	24-Mar-14	24-Mar-14	24-Mar-14	24-Mar-14	24-Mar-14	24-Mar-14	24-Mar-14	24-Mar-14	24-Mar-14	24-Mar-14	24-Mar-14	24-Mar-14
LANDOWNER NAME LANDOWNER CONTACT LEGAL DESCRIPTION	CANADIAN PACIFIC RAILWAY LANDS IN THE TOWNSHIP OF COLDWELL; DISTRICT OF THUNDER BAY	>PCL 468 SEC MF; MINING CLAIM TB 1385 MCCOY SITUATE N OF THE TOWNSHIP OF PIC RESERVING THE SURFACE RIGHTS ON AND OVER A STRIP OF LAND ONE CHAIN IN PERPENDICULAR WIDTH ALONG THE SHORE OF LAKE SUPERIOR; EXCEPT MINING RIGHTS AS IN TY158542; DISTRICT OF THUNDER BAY 24-Mar-14	PCL 9039 SEC TBF, MINING CLAIM T.B. 9272 MCCOY EXCEPT MRO AS IN LPA73444; DISTRICT OF THUNDER BAY	PCL 9035 SEC TBF; MINING CLAIM T.B. 9270 MCCOY EXCEPT MRO AS IN LPA73444; DISTRICT OF THUNDER BAY	PCL 8878 SEC TBF; MINING CLAIM TB 9271 MCCOY EXCEPT MRO AS IN LPA73444; S/T LPA54324; DISTRICT OF THUNDER BAY	PCL 9037 SEC TBF; PT BROKEN LT 21 CON 11 PIC BEING MINING CLAIM T. B. 9297 (RECORDED AS T. B. 28114) AS IN PPAS461; S/T LPAS4324; MARATHON	PCL 9038 SEC TBF; PT BROKEN LT 21 CON 11 PIC BEING MINING CLAIM T. B. 9296 (RECORDED AS T. B. 28117) AS IN PPAS462; MARATHON	PCL 9883 SEC TBF; FIRSTLY: PT LT 19 CON 11 PIC; SECONDLY: PT LT 20 CON 11 PIC AS PPASS81; MARATHON	PCL 24447 SEC TBF; LOCATION TW 309 PIC SRO PT 1 55R8150; MARATHON	LOCATION DR 50 PIC SRO PTS 1 & 2, 55R12570; MARATHON	PCL 23329 SEC TBF; PT LOCATION TW 263 PIC PT 1 SSR6636 EXCEPT SSM515; DISTRICT OF THUNDER BAY	PCL 2-1 SEC 55M515; LT 2 PL 55M515 PIC; MARATHON	PCL 24199 SEC TBF; LOCATION TW 307 PIC PT 1 55R8076; MARATHON	PCL 3-1 SEC SSM515; LT 3 PL SSM515 PIC, MARATHON
PIN	624520017	624510001	624510006	624510005	624510004	624489585	624480007	624480011	624481491	624482019	624489560	624481765	624481497	624481766
CLIENTID	EWT8021	EWT8022	EWT8023	EWT8024	EWT8025	EWT8026	EWT8027	EWT8028	EWT8029	EWT8036	EWT8039	EWT8040	EWT8041	EWT8042

CLIENT ID	NId	LANDOWNER NAME LANDOWNER CONTACT LEGAL DESCRIPTION	DATE INITIAL NOTIFICATION MAILED	CONTACT TYPE OF NOTIFICATION	F ROUTE TYPE	INTEREST TYPE
EWT8043	624481776	PCL 14-1 SEC SSM515; LT 14 PL SSM515 PIC; MARATHON	24-Mar-14	Mailout	Reference	Adjacent
EWT8044	624481780	PCL STREETS-1 SEC SSM515; INDUSTRIAL COURT PL SSM515 PIC; MARATHON	24-Mar-14	Mailout	Reference	Adjacent
EWT8045	624489561	PCL 23329 SEC TBF; PT LOCATION TW 263 PIC PT 1 55R6636 EXCEPT 55M515; DISTRICT OF THUNDER BAY	24-Mar-14	Mailout	Reference	Adjacent
EWT8046	624481767	PCL 4-1 SEC SSMS15, LT 4 PL SSMS15 PIC; MARATHON	24-Mar-14	Mailout	Reference	Adjacent
EWT8047	624481768	PCL 5-1 SEC 55M515, LT 5 PL 55M515 PIC; MARATHON	24-Mar-14	Mailout	Reference	Adjacent
EWT8054	624481787	PCL 9297 SEC TBF; PT TWP OF PIC AS IN PPASS9S (SECONDLY (3)) EXCEPT OLD HERON BAY RD PL SSM51S; MARATHON	24-Mar-14	Mailout	Reference	Adjacent
EWT8055	624481782	PCL 21517 SEC TBF, LOCATION F.D. 95 PIC AS IN LT193474; MARATHON	24-Mar-14	Mailout	Reference	Adjacent
EWT8056	624481783	PCL 11018 SEC TBF; SUMMER RESORT LOCATION WG 95 PIC AS IN PPA643S; MARATHON	26-Mar-14	Mailout	Reference	Adjacent
EWT8057	624489555	PCL 25516 SEC TBF; PT LOCATION CL 8709 PIC SRO PT 1, 2, 4 & 5 SSR9779; MARATHON	24-Mar-14	Mailout	Reference	Adjacent
EWT8058	624489554	PCL 25516 SEC TBF; PT LOCATION CL 8709 PIC SRO PT 1, 2, 4 & 5 55R9779; MARATHON	24-Mar-14	Mailout	Reference	Adjacent
EWT8059	624489556	PCL 25516 SEC TBF; PT LOCATION CL 8709 PIC SRO PT 1, 2, 4 & 5 55R9779; MARATHON	24-Mar-14	Mailout	Reference	Adjacent
EWT8060	624489553	PCL 25516 SEC TBF; PT LOCATION CL 8709 PIC SRO PT 1, 2, 4 & 5 55R9779; MARATHON	24-Mar-14	Mailout	Reference	Adjacent
EWT8061	624481574	PCL 26941 SEC TBF; PT S 1/2 LT 8 CON 8 PIC AS IN LPA45739, PLAN ATTACHED TO LPA45738; DISTRICT OF THUNDER BAY	26-Mar-14	Mailout	Reference	Adjacent
EWT8062	624489514	PCL 4433 SEC TBF; S 1/2 LT 8 CON 8 PIC EXCEPT LPA45738; DISTRICT OF THUNDER BAY	24-Mar-14	Mailout	Reference	Adjacent

ROUTE TYPE INTEREST	ice Adjacent	ice Adjacent	rce Adjacent	ice Adjacent	ice Adjacent	rce Adjacent	ice Adjacent	ice Adjacent	ce Adjacent
	Reference	Reference	Reference	Reference	Reference	Reference	Reference	Reference	Reference
CONTACT TYPE OF NOTIFICATION	Mailout	Mailout	Mailout	Mailout	Mailout	Mailout	Mailout	Mailout	Mailout
DATE INITIAL NOTIFICATION MAILED	24-Mar-14	24-Mar-14	24-Mar-14	30-May-14	24-Mar-14	24-Mar-14	24-Mar-14	24-Mar-14	24-Mar-14
LEGAL DESCRIPTION	PCL 4059 SEC TBF: S PT BROKEN LT 5 CON 8 PIC AS IN PPA2306 T/W PT 4, 6 TO 8, 10, 12, 13, 16, 17, 19 TO 22, 25, 26 55R8979 AS IN F49442, T/W PT 1, 4, 5 55R8980 AS IN F49443; DISTRICT OF THUNDER BAY	PCL 26881 SEC TBF; PT BROKEN LT 5 CON 7 PIC AS IN LPA46079, PLAN ATTACHED TO LPA46078; DISTRICT OF THUNDER BAY	PCL 24874 SEC TBF; PT LT 5 CON 6 PIC; PT LT 5 CON 7 PIC; PT LT 6 CON 6 PIC BEING PT L; BEING PT LOCATION CL 6965 PIC PT 1, 4, 5 SSR8980; DISTRICT OF THUNDER BAY	PCL 3535 SEC TBF; PT BROKEN LT 5 CON 7 PIC AS IN PPA2023 EXCEPT LPA46079, LPA47306 T/W PT 4, 6 TO 8, 10, 12, 13, 16, 17, 19 TO 22, 25, 26 55R8979 AS IN F49442, T/W PT 1, 4, 5 55R8980 AS IN F49443; DISTRICT OF THUNDER BAY	PCL 24873 SEC TBF; LOCATION CL 6964 PIC; PT LT 4 CON 6 PIC; PT LT 5 CON 6 PIC; PT LT 6 CON 6 PIC; PT LT 7 CON 6 PIC; PT LT 4 CON 7 PIC; PT LT 5 CON 7 PIC 24-Mar-14 PT 1 TO 26 55R8979; DISTRICT OF THUNDER BAY	PCL 4584 SEC TBF; S 1/2 LT 1 CON 8 PIC; DISTRICT OF THUNDER BAY	PCL 4584 SEC TBF; S 1/2 LT 1 CON 8 PIC; DISTRICT OF THUNDER BAY	PCL 4584 SEC TBF; S 1/2 LT 1 CON 8 PIC; DISTRICT OF THUNDER BAY	PCL 1547 SEC TBF; S 1/2 BROKEN LT 1 CON 7 PIC AS IN PPA1140 EXCEPT LPA45580; DISTRICT OF THUNDER BAY
LANDOWNER CONTACT									
LANDOWNER NAME									
PIN	624481575	624481581	624489524	624489507	624489522	624489501	624489502	624489503	624489504
CLIENTID	EWT8063	EWT8064	EWT8065	EWT8066	EWT8067	EWT8068	EWT8069	EWT8070	EWT8071

INTEREST TYPE	Adjacent	Adjacent	Adjacent	Adjacent	Adjacent	Adjacent	Adjacent	Adjacent	Adjacent	Adjacent
ROUTE TYPE	Reference	Reference	Reference	Reference	Reference	Reference	Reference	Reference	Reference	Reference
CONTACT TYPE OF NOTIFICATION	Mailout	Mailout	Mailout	Mailout	Mailout	Mailout	Mailout	Mailout	Mailout	Mailout
DATE INITIAL NOTIFICATION MAILED	24-Mar-14	24-Mar-14	24-Mar-14	24-Mar-14	24-Mar-14	24-Mar-14	24-Mar-14	24-Mar-14	24-Mar-14	24-Mar-14
LEGAL DESCRIPTION	HE WATER OF OR AN UNMANDE LAKE TO THE MINING CLAIM TB-320S BOMBY; THIRDLY: MINING CLAIM TB-320S BOMBY BEING LAND AND LAND COVERED WITH THE WATER OF AN UNMANDE LAKE TO THE MINING CLAIM TB-321SB BOMBY; EFFHY: MINING CLAIM TB-321SB BOMBY; BEING LAWD AND LAND COVERED WITH THE WATER OF TO FAX UNMANDE LAKE THE LIMITS OF THE MINING CLAIM. TB-321SB BOMBY; EFFHY: MINING CLAIM TB-321SB BOMBY; BEING LAWD AND LAND COVERED WITH THE WATER OF TO FAX UNDAND LAND CLAIM. TB-321SB BOMBY; ELEVENTH: MINING CLAIM TB-321SB BOMBY; EING FOR AN UNDAND CALON COVERED WITH THE WATER OF TO FAX UNDAND LAND LAND CLAIM TB-321SB BOMBY; EING FOR TB-321SB BOMBY; EINB BOMBY; COMPOSED OF LAND AND LAND UNDER WATER BOMBY; COMPESSED OF THE MINING CLAIM TB-321SB FOR TB-321SB PT-321SB PT-321SB PT-321SB PT-321SB BOMBY; COMPOSED OF LAND AND LAND UNDER THE WATERS OF TP-4. A LAKE WITHIN THE LUMITS OF THE SAID MINING CLAIM TB-321SB BOMBY PT-1, 1, 2, 15 SSESSES, EINTHY: MINING CLAIM TB-321SB BOMBY PT-1, 1, 2, 15 SSESSES, EINTHY: MINING CLAIM TB-321SB BOMBY PT-1, 1, 2, 15 SSESSES, EINTHY: MINING CLAIM TB-321SB BOMBY PT-1, 1, 2, 15 SSESSES, EINTHY: MINING CLAIM TB-321SB BOMBY PT-1, 2, 1, 3, 2 SSESSES, EINTHY: MINING CLAIM TB-321SB BOMBY PT-1, 2, 1, 3, 2 SSESSES, EINTHY: MINING CLAIM TB-321SB BOMBY PT-1, 2, 1, 3, 2 SSESSES, EINTHY: MINING CLAIM TB-321SB BOMBY PT-1, 2, 3, 3, 3 SSESSES, EINTHY: MINING CLAIM TB-321SB BOMBY PT-1, 2, 3, 3, 3 SSESSES, EINTHY: MINING CLAIM TB-321SB BOMBY PT-1, 2, 3, 3 SSESSES, EINTHY: MINING CLAIM TB-332SB BOMBY PT-1, 2, 3, 3 SSESSES, EINTHY: MINING CLAIM TB-332SB BOMBY PT-1, 2, 3, 3, 3 SSESSES, EINTHY: MINING CLAIM TB-332SB BOMBY PT-1, 3, 3, 3, 3, 3, 3 SSESSES, EINTHY: MINING CLAIM TB-332SB BOMBY PT-1, 3, 3, 3, 3, 3, 3, 3, 3, 3, 3, 3, 3, 3,	PT CLM275 BOMBY MINING CLAIM 656688 BEING PT 1 55R13083; DISTRICT OF THUNDER BAY	PCL 20956 SEC TBF; LOCATION RK 848 BOMBY AS IN LT181869; DISTRICT OF THUNDER BAY	PCL 21843 SEC TBF; PT LOCATION CL 3894 BOMBY PT 1 SSRS689; DISTRICT OF THUNDER BAY	PCL 13040 SEC TBF; ALL THOSE PARCELS OR TRACTS OF LAND AND LAND COVERED WITH WATER UNSURVEYED TERRITORY BEING COMPOSED OF ALL THOSE PORTIONS OF LAND AND LAND COVERED WITH WATER COMPRISING THE RIGHT-OF-WAY, BALLAST PITS AND STATION GROUNDS REQUIRED FOR THE BRANCH LINE OF THE CANADIAN PACHEL CANADIAN AND CHOINE CANADIAN AND STRUTHERS, ON THE HERON BAY SUBDIVISION OF THE SAID RAILWAY IN GEOGRAPHIC TOWNSHIP OF BOMBY TO THE GEOGRAPHIC TOWNSHIP OF BOMBY TO THE GEOGRAPHIC TOWNSHIP OF GEMMELL, IN THE IMPROVEMENT DISTRICT OF MANITOUWADGE AS SHOWN OUTLINED IN RED ON PLOF SURVEY 4565 & 4565-1 BTN SLIMIT OF TOWNSHIP OF LESLIE AND N LIMIT OF TOWNSHIP OF BROTHERS, DISTRICT OF THUNDER BAY	PCL 20585 SEC TBF; LOCATION HM-148 UNSURVEYED TERRITORY N OF THE TWP OF LABERGE, PT 1, 55R5002; DISTRICT OF THUNDER BAY	PCL 17433 SEC TBF SRO; LOCATION PJ 119 UNSURVEYED TERRITORY N OF THE TWP OF LABERGE, AS IN LT120297; DISTRICT OF THUNDER BAY	PCL 22524 1/2 SEC TBF; LOCATION RW 283 UNSURVEYED TERRITORY PT 1, S5R5991; DISTRICT OF THUNDER BAY	PCL 22932 SEC TBF; PT LOCATION CL-4745 UNSURVEYED TERRITORY PT 1, SSR6632, BEING PT N OF TWP OF LABERGE; DISTRICT OF THUNDER BAY	PCL 20189 SEC TBF; LOCATION RK 847 UNSURVEYED TERRITORY N OF TWP OF LABERGE, AS IN LT119619; DISTRICT OF THUNDER BAY
LANDOWNER CONTACT										
LANDOWNER NAME										
Nid	624469501	624460038	624460022	624460021	625030021	625030324	625030323	625030322	625030327	625030326
CLIENTID	EWT8072	EWT8073	EWT8074	EWT8075	EWT8077	EWT8078	EWT8079	EWT8080	EWT8081	EWT8082

INTEREST	Adjacent	Adjacent	Adjacent	Adjacent	Adjacent	Adjacent	Adjacent	Adjacent	Adjacent	Directly Affected	Directly Affected
ROUTE TYPE	Reference	Reference	Reference	Reference	Alternate	Alternate	Alternate	Alternate	Alternate	Alternate	Alternate
CONTACT TYPE OF NOTIFICATION	Mailout	Mailout	Mailout	Mailout	Mailout	Mailout	Mailout	Mailout	Mailout	Mailout	Mailout
DATE INITIAL NOTIFICATION MAILED		24-Mar-14	24-Mar-14	24-Mar-14	30-May-14		30-May-14	30-May-14	30-May-14	30-May-14	
LANDOWNER NAME LANDOWNER CONTACT LEGAL DESCRIPTION	PCI 22932 SEC TBF; PT LOCATION CL-4745 UNSURVEYED TERRITORY PT 2, 55R6632, BEING PT N OF TWP OF LABERGE; DISTRICT OF THUNDER BAY	PCL STREET-1 SEC M414; BLK A PL M414 UNSURVEYED TERRITORY; DISTRICT OF THUNDER BAY	PCL STREETS-1 SEC M415; BLK A, B PL M415 UNSURVEYED TERRITORY; DISTRICT OF THUNDER BAY	PCL STREET-1 SEC M416; BLK A PL M416 UNSURVEYED TERRITORY; DISTRICT OF THUNDER BAY	PCL 2565 SEC TBF; PT BROKEN LT 11 CON 6 PIC; PT BROKEN LT 12 CON 6 PIC AS IN PPA1530 EXCEPT PT 1 55R5388 & LPA51631 AMENDED BY LT148945; MARATHON	CANADIAN PACIFIC RAILWAY LANDS IN THE TOWNSHIP OF PIC BTN N LIMIT MINING LOCATION 5 PIC & S LIMIT LT 1.1 CON 6 PIC; C.P.R. HERON BAY STATION 30-May-14 GROUNDS BEING PT OF MINING LOCATIONS 8 & 3C PIC EXCEPT PT 3, SSR2614, SRO PT 4, 5, SSR2614; DISTRICT OF THUNDER BAY	PCL 11892 SEC TBF; PT MINING LOCATION 8 PIC AS IN LPAS8277; DISTRICT OF THUNDER BAY	>PCL 9463 SEC TBE; PT MINING LOCATION 3-C PIC WALSH SURVEY; PT MINING LOCATION 12 PIC WILSON'S SURVEY, & THE 1 CH RDAL IN FRONT THEREOF; MINING LOCATION 11 PIC WILSON'S SURVEY, T/W THE 1 CH ROAD ALLOWANCES ALONG THE ELY BANK OF THE PIC RIVER & ALONG THE WALY BANK OF THE BLACK RIVER; PT MINING LOCATION 10 PIC WILSON'S SURVEY, T/W THE 1 CH RDAL ALONG THE BANKS OF THE BLACK RIVER; WATER LOT WG 19 PIC SITUATE IN THE PIC RIVER, W OF MINING LOCATION 11 PIC AS IN PPAS681 EXCEPT LPAS1762, LPAS5709, LPAS3661, LPA70547, PT 4, 5, 7 TO 9 SSR3261, PT 1 S5R3729 T/W PT 4, 6 TO 8, 10, 12, 13, 16, 17, 19 TO 22, 25, 26 5SR8979 AS IN F49442, T/W PT 1, 4, 5 5SR8980 AS IN F49443; DISTRICT OF THUNDER BAY -	>PCL 9463 SEC TBF, PT MINING LOCATION 3-C PIC WALSH SURVEY, PT MINING LOCATION 12 PIC WILSON'S SURVEY, & THE 1 CH RDAL IN FRONT THEREOF. MINING LOCATION 11 PIC WILSON'S SURVEY, T/W THE 1 CH ROAD ALLOWANCES ALONG THE ELY BANK OF THE PIC RIVER, & ALONG THE WLY BANK OF THE BLACK RIVER, PT MINING LOCATION 10 PIC WILSON'S SURVEY, T/W THE 1 CH RDAL ALONG THE BANKS OF THE BLACK RIVER; WATER LOT WG 19 PIC SITUATE IN THE PIC RIVER, W OF MINING LOCATION 11 PIC AS IN PPAS681 EXCEPT LPAS1762, LPAS5709, LPAS3661, LPA70547, PT 4, 5, 7 TO 9 SSR3261, PT 1 SSR3729 T/W PT 4, 6 TO 8, 10, 12, 13, 16, 17, 19 TO 22, 25, 26 SSR8979 AS IN F49442, T/W PT 1, 4, 5 SSR8980 AS IN F49443; DISTRICT OF THUNDER BAY -	PCL 3408 SEC TBF; N 1/2 LT 7 CON 3 PIC T/W PT 4, 6 TO 8, 10, 12, 13, 16, 17, 19 TO 22, 25, 26 SSR8979 AS IN F49442, T/W PT 1, 4, 5 SSR8980 AS IN F49443; S/T LPA85528; DISTRICT OF THUNDER BAY	PCL 1972 SEC TBF; S 1/2 LT 6 CON 2 PIC T/W PT 4, 6 TO 8, 10, 12, 13, 16, 17, 19 TO 22, 25, 26 SSR8979 AS IN F49442, T/W PT 1, 4, 5 SSR8980 AS IN F49443; 30-May-14 S/T LPA85528; DISTRICT OF THUNDER BAY
PIN LANE	625030328	625030251	625030252	625030253	624489546	624481853	624489544	624489551	624489552	624481586	624481589
CLIENT ID	EWT8083	EWT8084	EWT8085	EWT8086	EWT8087 (EWT8088	EWT8089	EWT8090	EWT8091	EWT8092	EWT8093

INTEREST	Directly Affected	Adjacent	Directly Affected	Adjacent	Directly Affected	Directly Affected	Adjacent	Directly Affected	Directly Affected	Directly Affected
ROUTE TYPE										
	Alternate	Alternate	Alternate	Reference	Alternate	Alternate	Reference	Reference	Reference	Reference
CONTACT TYPE OF NOTIFICATION	Mailout	Mailout	Mailout	Mailout	Mailout	Mailout	Mailout	Mailout	Mailout	Mailout
DATE INITIAL NOTIFICATION MAILED	30-May-14	30-May-14	30-May-14	24-Mar-14	30-May-14	30-May-14	24-Mar-14	24-Mar-14	24-Mar-14	24-Mar-14
LANDOWNER NAME LANDOWNER CONTACT LEGAL DESCRIPTION	PCL 4695 SEC TBF; S 1/2 LT 5 CON 1 PIC T/W PT 4, 6 TO 8, 10, 12, 13, 16, 17, 19 TO 22, 25, 26 SSR8979 AS IN F49442, T/W PT 1, 4, 5 SSR8980 AS IN F49443; S/T LPA85528; DISTRICT OF THUNDER BAY	PCL 7041 SEC TBE; S PT BROKEN LT 3 CON 1 PIC SRO AS IN LPA23954 T/W PT 4, 6 TO 8, 10, 12, 13, 16, 17, 19 TO 22, 25, 26 55R8979 AS IN F49442, T/W PT 1, 4, 5 55R8980 AS IN F49443; DISTRICT OF THUNDER BAY	PT PCL 18491 SEC TBF; PT PUKASKWA NATIONAL PARK UNSURVEYED TERRITORY; DISTRICT OF THUNDER BAY	PCL 26882 SEC TBF; PT BROKEN LT 5 CON 7 PIC BEING PT OF THE S PT AS IN LPA47306; DISTRICT OF THUNDER BAY	CANADIAN PACIFIC RAILWAY LANDS IN THE TOWNSHIP OF PIC BTN S LIMIT LT 1.1 CON 6 PIC & E LIMIT LT 1.1 CON 6 PIC, MARATHON	CANADIAN PACIFIC RAILWAY LANDS IN THE TOWNSHIP OF PICE OF W LIMIT LT 10 CON 6 PIC; DISTRICT OF THUNDER BAY	PCL 12-1 SEC 55M515; LT 12 PL 55M515 PIC; MARATHON	SRO; LOCATION TW126 HUNT PT 1 1R2032 EXCEPT PT 1, 1R12381 SUBJECT TO AN EASEMENT AS IN AL114910 TOWNSHIP OF WHITE RIVER	RAILWAY THROUGH TWP OF HUNT AS IN T250196 (19THLY) AS SHOWN ON CPRIY LYING N OF WHITE RIVER STATION GROUNDS CANADIAN PACIFIC	PCI. 23 SEC ACRI; TWP OF KEATING EXCEPT ANY PORTION OF THE FOLLOWING SEVENTEEN MINING CLAIMS Y-310 TO Y-326 WHICH MAY LIE WITHIN THE SAID TWP, ALL OF WHICH IS SHOWN ON INDEX PLACR 1; S/T LT68364; DISTRICT OF ALGOMA
Pin	624481592	624481593	625020008	624489512	624481854	624481855	624481775	310820782	310820767	311340001
CLIENT ID	EWT8094 (EWT8095	EWT8096	EWT8097	EWT8098 (EWT8099	EWT8100 (EWT9001	EWT9002	EWT9003

INTEREST	Directly Affected	Directly Affected	Directly Affected	Directly Affected	Directly Affected	Directly Affected	Directly Affected	Directly Affected
ROUTE TYPE	Reference	Reference	Reference	Reference	Reference	Reference	Reference	Reference
CONTACT TYPE OF NOTIFICATION	Mailout	Mailout	Mailout	Mailout	Mailout	Mailout	Mailout	Mailout
DATE INITIAL CONTINUE CONTINUED		24-Mar-14 N	24-Mar-14 N	24-Mar-14 N	24-Mar-14	24-Mar-14 A	24-Mar-14 N	24-Mar-14 n
LANDOWNER NAME LANDOWNER CONTACT LEGAL DESCRIPTION	PCL 4 SEC ACRL; TWP OF LEGARDE ALL OF WHICH IS SHOWN ON INDEX PL ACR 10; S/T LT68364; S/T LT233078; DISTRICT OF ALGOMA	PCL S SEC ACRL; TWP OF LEVESQUE ALL OF WHICH IS SHOWN ON INDEX PL ACR 11; S/T LT68364; S/T LT233078; DISTRICT OF ALGOMA	PCL 370 SEC MICH; LOCATION BY36 UNSURVEYED TERRITORY BEING PT GROS CAP INDIAN RESERVE 49; MICHIPICOTEN	PCL 368 SEC MICH; PT GROS CAP INDIAN RESERVE 49 UNSURVEYED TERRITORY BEING A STRIP OF LAND 99 FT IN PERPENDICULAR WIDTH AS IN A8215;	PCL 369 SEC MICH; LOCATION BY37 UNSURVEYED TERRITORY BEING PT GROS CAP INDIAN RESERVE 49; MICHIPICOTEN	PCL 373 SEC MICH; PT LOCATION BYG UNSURVEYED TERRITORY BEING PT GROS CAP INDIAN RESERVE 49 AS IN A8216; S/T LT64847; MICHIPICOTEN	PCL 11089 SEC AWS SRO, PT LOCATION CL3430 LENDRUM PT 2 1R5890; MICHIPICOTEN	PCL 11089 SEC AWS SRO; PT LOCATION CL3430 LENDRUM PT 1 & 7 1R5890; MICHIPICOTEN
Nid.	311530001	311520001	311700166	311700012	311700165	311700169	311700108	311700107
CLIENT ID	EWT9004	EWT9005	EWT9006	EWT9007	EWT9008	EWT9009	EWT9010	EWT9011

INTEREST	Directly Affected	Directly Affected	Directly Affected	Directly Affected	Directly Affected	Directly Affected	Directly Affected	Directly Affected
ROUTE TYPE	Reference	Reference	Reference	Reference	Reference	Reference	Reference	Reference
CONTACT TYPE OF NOTIFICATION	Mailout	Mailout	Mailout	Mailout	Mailout	Mailout	Mailout	Mailout
DATE INITIAL NOTIFICATION MAILED	24-Mar-14		24-Mar-14	24-Mar-14	24-Mar-14		24-Mar-14	
TACT	PCL 11258 SEC AWS, LOCATION CL822 LENDRUM PT 1 AR391; MICHIPICOTEN	PCL 12 SEC ACRL; PT TWP OF NAVEAU AS IN LT23853 AMENDED BY LT58721 ALL OF WHICH IS SHOWN ON INDEX PL ACR25 EXCEPT PT 1, 2 & 3, 1R9587; S/T 24-Mar-14 LT68364; S/T LT113588; S/T LT218245, LT233079; MICHIPICOTEN	PCL 12 SEC ACRL; PT TWP OF NAVEAU AS IN 1723853 AMENDED BY LTS8721 ALL OF WHICH IS SHOWN ON INDEX PL ACR25 EXCEPT PT 1, 2 & 3, 1R9587; 5/7 LT68364; 5/7 LT113588; 5/7 LT218245, LT233079; MICHIPICOTEN	PCL 2251 SEC AWS; MINING CLAIM SSM4105 NAVEAU (RECORDED AS SSM7414) EXCEPT MRO AS IN LT69219; S/T A4501; MICHIPICOTEN	PCL 2028 SEC AWS; WATER POWER LOCATION JC332 NAVEAU S/T INTEREST IN LT20807; T/W PT 45 & 46 AR639 AS IN LT66709; T/W PT 2-44 AR639 AS IN LT66710; MICHIPICOTEN	PCL 12 SEC ACRL; PT TWP OF NAVEAU AS IN LT23833 AMENDED BY LT58721 ALL OF WHICH IS SHOWN ON INDEX PL ACR25 EXCEPT PT 1, 2 & 3, 1R9587; S/T 24-Mar-14 LT68364; S/T LT113588; S/T LT218245, LT233079; MICHIPICOTEN	>PCL 37 SEC ACRL; PT TWP OF NEBONAIONQUET AS IN L123892 ALL OF WHICH IS SHOWN ON INDEX PL ACR 26 & ACR 27 AMENDED BY LT58721 & L758729 EXCEPT PT 1, 1R10584, PT 1, 1R10535, PT 1, 1R8955, PT 1, 1R8955, PT 1, 1R8955, PT 2, 1R10584, ST 1 1 1 1 2 2, RA481, ST 1 1 8, 2, AR481, ST 1 1 1 1 2 2, ST 1 1 1 1 1 1 2 2, ST 1 1 1 1 1 1 2 2, ST 1 1 1 1 1 1 2 2 2, ST 1 1 1 1 1 2 2 2 2 2 2 2 2 2 2 2 2 2 2	PCL 5271 SEC AWS SRO; FIRSTLY: PT TWP OF NEBONAIONQUET PT 1 & 2 AR428; SECONDLY: PT TWP OF NEBONAIONQUET PT 1 & 2 AR481; EXCEPT ROW OF 24-Mar-14 THE MAIN LINE OF THE ALGOMA CENTRAL AND HUDSON BAY RAILWAY RUNNING THROUGH SAID TOWNSHIP; S/T LT26454; DISTRICT OF ALGOMA —>
LANDOWNER NAME LANDOWNER CONTACT								
NI.	311700116	311769507	311769510	311760007	311760024	311769511	311779507	311770007
CLIENT ID	EWT9012	EWT9013	EWT9014	EWT9015	EWT9016	EWT9017	EWT9018	EWT9019

INTEREST	Adjacent	Adjacent	Adjacent	Adjacent	Adjacent	Adjacent	Adjacent	Adjacent	Adjacent	Adjacent	Directly Affected	Directly Affected
ROUTE TYPE	Alternate	Alternate	Alternate	Altemate	Alternate	Alternate	Alternate	Alternate	Alternate	Alternate	Alternate	Alternate
CONTACT TYPE OF NOTIFICATION	Mailout	Mailout	Mailout	Mailout	Mailout	Mailout	Mailout	Mailout	Mailout	Mailout	Mailout	Mailout
DATE INITIAL CC NOTIFICATION MAILED			30-May-14 Ma	30-May-14 Ma	30-May-14 Ma	30-May-14 Ma	30-May-14 Ma	30-May-14 Ma	30-May-14 Ma	30-May-14 Ma	30-May-14 Ma	30-May-14 Ma
LEGAL DESCRIPTION	PCL 7 SEC ACRL; TWP OF MACASKILL ALL OF WHICH IS SHOWN ON INDEX PL ACR 12; S/T LT68364; DISTRICT OF ALGOMA	PCL 6 SEC ACRL; TWP OF MENZIES AS SHOWN ON INDEX PLACR 13 EXCEPT PT 1, 1R9510 & SRO IN LT34120 AMENDED BY LT41849 & LT49239; SRO IN LT37948 AMENDED BY LT41843; SRO IN LT37959 AMENDED BY LT41844 & LT49239; SRO IN LT37954 AMENDED BY LT41845; SRO IN LT40748 AMENDED BY LT41845; SRO IN LT40748 AMENDED BY LT41846 & LT49239; S/T LT68364; DISTRICT OF ALGOMA>	PCL 10640 SEC AWS; SUMMER RESORT LOCATION EQ169 BAILLOQUET; S/T LT1S6S85; MICHIPICOTEN	PCL 4281 SEC AWS; SUMMER RESORT LT 9 PL M188 BAILLOQUET; MICHIPICOTEN	PCL 4660 SEC AWS; SUMMER RESORT LT 8 PL M188 BAILLOQUET; MICHIPICOTEN	PCL 4474 SEC AWS; SUMMER RESORT LT 69 PL M184 BAILLOQUET; MICHIPICOTEN	PCL 86 SEC MICH; PT LOCATION CK148 AND PT LOCATION CK147 LENDRUM PTS 1 TO 9 1R11689; MICHIPICOTEN	PCL 11847 SEC AWS; PT LOCATION CK147 LENDRUM PT 1 1R8033; MICHIPICOTEN	PCL 86 SEC MICH; PT LOCATION CK148 AND PT LOCATION CK147 LENDRUM PTS 1 TO 9 1R11689; MICHIPICOTEN	PCL 11847 SEC AWS; PT LOCATION CK148 LENDRUM PT 7 1R8033; MICHIPICOTEN	PT OF THE 99 FT ROW OF THE ALGOMA CENTRAL AND HUDSON BAY RAILWAY BEING PTS 1, 2, 3 & 4 1R10685, TOWNSHIP LENDRUM, MICHIPICOTEN, 30-M.	PCL 86 SEC MICH; PT LOCATION CK148 AND PT LOCATION CK147 LENDRUM PTS 1 TO 9 1R11689; MICHIPICOTEN
LANDOWNER NAME	701	001	128)10	119)16	316	125	515	126	999	514
NI-ID PIN	21 311510601	311500001	311570028	311570010	311570019	311570016	311709516	30 311700125	31 311709515	32 311700126	33 311700666	311709514
CLIENTID	EWT9021	EWT9022	EWT9023	EWT9024	EWT9025	EWT9026	EWT9029	EWT9030	EWT9031	EWT9032	EWT9033	EWT9034

CLIENTID	NII	LANDOWNER NAME LEGAL DESCRIPTION	DATE INITIAL NOTIFICATION MAILED		CONTACT TYPE OF NOTIFICATION	ROUTE TYPE	INTEREST TYPE
EWT9035	311709513	PCL 86 SEC MICH; PT LOCATION CK148 AND PT LOCATION CK147 LENDRUM PTS 1 TO 9 1R11689; MICHIPICOTEN	30-May-14	Mailout	ut	Alternate	Directly Affected
EWT9036	311700183	PCL 1280 SEC MICH; PT LOCATION CK147 LENDRUM PT 1 TO 4 1R8220; MICHIPICOTEN	30-May-14	Mailout	ut	Alternate	Directly Affected
EWT9041	311700191	PCL 2904 SEC AWS; MINING CLAIM SSM4646 LENDRUM AS IN A504S; S/T LT17263S; MICHIPICOTEN	24-Mar-14	Mailout	ut	Reference	Adjacent
EWT9042	311700192	PCL 1908 SEC AWS; PT TWP OF LENDRUM AS IN A4146; MICHIPICOTEN	24-Mar-14	Mailout	ut.	Reference	Adjacent
EWT9043	311700105	PCL 10952 SEC AWS; LOCATION JC486 LENDRUM; MICHIPICOTEN	24-Mar-14	Mailout	ut	Reference	Adjacent
EWT9044	311700103	PCL 10428 SEC AWS; LOCATION CL2565 LENDRUM PT 1-5, 1R4225; T/W PT 1-3, 1R4184 AS IN LT115349; MICHIPICOTEN	24-Mar-14	Mailout	ut	Reference	Adjacent
EWT9045	311700109	PCL 11089 SEC AWS SRO; PT LOCATION CL3430 LENDRUM PT 9 1R5890; MICHIPICOTEN	24-Mar-14	Mailout	ut	Reference	Adjacent
EWT9046	311700095	PCL 6155 SEC AWS; LOCATION WLSS LENDRUM T/W PT 1 & 2 1R4816 AS IN LT119302; MICHIPICOTEN	24-Mar-14	Mailout	ut	Reference	Adjacent
EWT9047	311700104	PCL 10609 SEC AWS SRO; PT MISSION RD LENDRUM PT 1 & 2 1R4816; S/T LT119302; MICHIPICOTEN	24-Mar-14	Mailout	ut	Reference	Adjacent
EWT9048	311700050	PCL 1977 SEC AWS; MINING CLAIM SSM5722 LENDRUM; MINING CLAIM SSM5723 LENDRUM; MINING CLAIM SSM5727 LENDRUM EXCEPT MRO IN LT31362, MRO IN LT33330, LT37950, LT57835, MICHIPICOTEN	24-Mar-14	Mailout	ıt.	Reference	Adjacent
EWT9049	311690324	PCL 1977 SEC AWS; MINING CLAIM SSM5724 MCMURRAY; MINING CLAIM SSM5725 MCMURRAY; MINING CLAIM SSM5726 MCMURRAY EXCEPT THE MRO IN LT31362; MICHIPICOTEN	E MRO 24-Mar-14	Mailout	ut	Reference	Adjacent
EWT9050	311750015	PCL 3324 SEC AWS; MINING CLAIM SSM7966 RABAZO (RECORDED AS SSM14059); S/T DEBTS OF DECEASED IN LT79514; S/T LT184921; MICHIPICOTEN	N 24-Mar-14	Mailout	rt.	Reference	Adjacent
EWT9051	311750095	PCL 12664 SEC AWS SRO; LOCATION CL12834 RABAZO PT 1 1R10551; DISTRICT OF ALGOMA	24-Mar-14	Mailout	ŭ	Reference	Adjacent
EWT9052	311760005	PCL 246 SEC AWS SRO; MINING CLAIM BY70 NAVEAU; MICHIPICOTEN	24-Mar-14	Mailout	ut	Reference	Adjacent
EWT9054	311760008	PCL 2309 SEC AWS; MINING CLAIM SSM4106 NAVEAU (RECORDED AS SSM7415) EXCEPT MRO AS IN LT69219; S/T A4577; MICHIPICOTEN	24-Mar-14	Mailout	ut	Reference	Adjacent

	PIN LANDOWNER NAME	LANDOWNER CONTACT	LEGAL DESCRIPTION	DATE INITIAL NOTIFICATION MAILED	CONTACT TYPE OF NOTIFICATION	ROUTE TYPE	INTEREST
1117	311770004		PCL 1 SEC MICH; RAILWAY LANDS TWP OF NEBONAIONQUET BEING THE 99 FT ROW OF THE ALGOMA CENTRAL AND HUDSON BAY RAILWAY COMPANY AS IN LT30301; DISTRICT OF ALGOMA	24-M	Mailout	Reference	Adjacent
=	311779506		->PCL 37 SEC ACRL; PT TWP OF NEBONAJONQUET AS IN 1723892 ALL OF WHICH IS SHOWN ON INDEX PLACR 26 & ACR 27 AMENDED BY LTS8721 & LTS8729 EXCEPT PT 1, IR10584, PT 1, IR10355, PT 1, IR8955, PT 0, IR8957, SRO AS IN PT 1 & 2, AR428, SRO AS IN PT 1 & 2, AR481; 5/T LT63361; 5/T LT6454; 5/T LT113588; 5/T LT233078; DISTRICT OF ALGOMA SUBJECT TO AN EASEMENT OVER PTS 1, 2, 3, 5 & 6 IR12346 IN FAVOUR OF PIN 21403-0082 AS IN AL119356>	24-Mar-14	Mailout	Reference	Adjacent
덮	311570031		PCI 1170S SEC AWS; LOCATION WNSS BAILLOQUET PT 1 1RS131; MICHIPICOTEN	30-May-14	Mailout	Alternate	Directly Affected
- - 1	311570026		PCI 6393 SEC AWS, PT LOCATION EQ171 BAILLOQUET AS IN LT83292; MICHIPICOTEN	30-May-14	Mailout	Alternate	Directly Affected
- ⊟ 1	311570025		PCL 6392 SEC AWS; PT LOCATION WN25 BAILLOQUET PT 1 AR861; MICHIPICOTEN SUBJECT TO AN EASEMENT IN GROSS OVER PT 1 1R11841 AS IN AL80459 30-May-14	30-May-14	Mailout	Alternate	Directly Affected
	311576040		PCI 1255 SEC MICH; PT LOCATION CL4427 BAILLOQUET PT 1 1R6487; MICHIPICOTEN SUBJECT TO AN EASEMENT IN GROSS OVER PT 2 1R11841 AS IN AL80459	30-May-14	Mailout	Alternate	Directly Affected
핕	311700121		PCL 11600 SEC AWS; LOCATION EQ168 LENDRUM; MICHIPICOTEN	30-May-14	Mailout	Alternate	Directly Affected

EB-2011-0140 Upper Canada Transmission, Inc. (NextBridge) Monthly Report June 20, 2014

Attachments to NextBridge Monthly Report

Schedule B

Consolidated bundle of Notification Materials provided to landowners in commencing negotiations or discussions per Milestone 12



November 6, 2013

[Address Block]

RE: Proposed NextBridge Infrastructure New East West Tie Transmission Project

Dear [FirstName LastName],

A new electric power transmission line, anticipated to generally parallel the existing East West Tie between Thunder Bay and Wawa, Ontario, is being developed to maintain a reliable, long-term supply of electricity in northwestern Ontario.

NextBridge Infrastructure (NextBridge), a partnership between NextEra Energy Canada, Enbridge Inc., and Borealis Infrastructure, has initiated the Terms of Reference for the Environmental Assessment for a new 400 kilometre, double-circuit 230 kilovolt transmission line from Thunder Bay to Wawa, Ontario. The new East West Tie is anticipated to generally parallel the existing East West Tie with possible alternatives to avoid potentially sensitive features.

The enclosed notice and newsletter provide additional information about the project. We ask that you review this information, visit the project web site at www.nextbridge.ca, and consider attending one of our upcoming Open Houses to get more information about the project. We are committed to engaging community members and stakeholders throughout the process and invite you to contact us if you have questions, comments, require further information, or have information that would be helpful for project planning. Information about the Open Houses is included in the attached newsletter and notice.

You are receiving this letter because you have been identified as a potentially impacted resident, occupant, landowner, or other stakeholder located on or near the proposed project. If your land has been identified as potentially impacted by the proposed project, a NextBridge representative will be contacting you within the next few weeks to further discuss this project. If you would like to contact us directly, please do so at the number or email below.

We Want to Hear From You

We would like to thank you for participating in our consultation program for this project. Your input is important to us. If you have any questions or concerns, or if you require further information regarding this project, please call our toll-free phone line at 1-888-767-3006 or email info@nextbridge.ca and leave your contact information or visit our project web site at www.nextbridge.ca.

Sincerely,

Cindy Tindell, Director NextBridge Infrastructure

Cindy Tindell

Si vous désirez ces informations en français, s'il vous plaît contactez René C. Viau à 647-700-3028 ou renev@standardland.com.

Members of the community, public, landowners, stakeholder groups, government agencies, and other interested persons are encouraged to participate in the planning process. The two key areas that NextBridge is currently focusing on are route identification and the development of the Terms of Reference. Meetings will be held with various interested groups and persons along the proposed routes. In addition, Open Houses will be held throughout the planning process.

The first round of Open Houses will be held at following locations from 4pm to 8pm:

- THUNDER BAY December 2: Current River Community Centre
- NIPIGON December 3: Nipigon Legion Branch #32
- MARATHON December 4: Marathon High School
- WAWA *December 5:* Michipicoten Memorial Community Centre
- WHITE RIVER December 10: Royal Canadian Legion Branch
- TERRACE BAY December 11: Terrace Bay Cultural Centre

Information presented at the Open Houses will be available on the project web site at www.nextbridge.ca

First Nations and Métis Consultation

A dedicated consultation process has been established for First Nation and Métis communities located in proximity to the project. Members of First Nations and Métis communities are also welcome to attend the Open Houses listed above.

Getting Involved

We would like to thank you for your ongoing participation in our consultation program for this project. Your input is important to us. If you have any questions or concerns, or if you require further information regarding this project, please contact:

Oliver Romaniuk, Project Manager NextBridge Infrastructure 390 Bay Street, Suite 1720 Toronto, ON M5H 2Y2

Email: info@nextbridge.ca

Fax: 416-364-2533

Project Hotline: 1-888-767-3006

CURRENT PROJECT SCHEDULE

PAST	
2010	Government of Ontario identifies the project as a Priority Project
2011	Minister of Energy asks the Ontario Energy Board (OEB) to undertak a designation process to select a transmitter to develop the project
2012	OEB directs bidders to the reference corridor and a proposed inservice date
Aug 2013	NextBridge selected as the designated transmitter to complete development work related to the project

CURRENT	AND UPCOMING
Nov 2013	Notice of Commencement of Terms of Reference (TOR)
Dec 2013	Open Houses Round One
Feb 2014	Submission of TOR
July 2014	Anticipated TOR Approval and Environmental Assessment (EA) Commencement
July 2014	Open Houses Round Two
Oct 2014	Open Houses Round Three
Jan 2015	EA submission to Ministry of the Environment (MOE)
Jan 2015	Submit Leave to Construct Application to OEB
Dec 2015	MOE Decision on EA

Additional Resources

We encourage you to become as informed as possible about this project. Please visit the web sites below for additional information about energy and environmental decision making in Ontario and about the new Fast-West Tie.

Ontario Energy Board

www.ontarioenergyboard.ca

Ontario Power Authority

www.powerauthority.on.ca

Independent Electricity System Operator

www.ieso.ca

Ministry of the Environment

www.ene.gov.on.ca

Ministry of Energy

www.energy.gov.on.ca

For more information on the new East-West Tie visit www.nextbridge.ca

If you received this newsletter directly from NextBridge you are on our contact list for this project and we will continue sending you project information.

Issue 1 - November 2013

Newsletter EAST-WEST TIE TRANSMISSION PROJECT

Connecting Ontario's Northwest



NextBridge Infrastructure wants to Connect the North with a New East-West Tie Transmission Line

The new East-West Tie was identified as a priority electric power transmission project by the Government of Ontario. The new line is anticipated to generally parallel the existing East-West Tie between Thunder Bay and Wawa, Ontario.

NextBridge Infrastructure (NextBridge), the proponent for the project, is committed to consulting with all interested community members and stakeholders in a clear and mutually respectful manner throughout the life of the project.

This is the first of several newsletters that will be distributed during the course of the project. We invite you to review the information contained within and contact us if

have comments or questions, or have information that is important for project planning.

you require further information,

We look forward to hearing from you and meeting you at one of the Open Houses planned for the project.

Who We Are

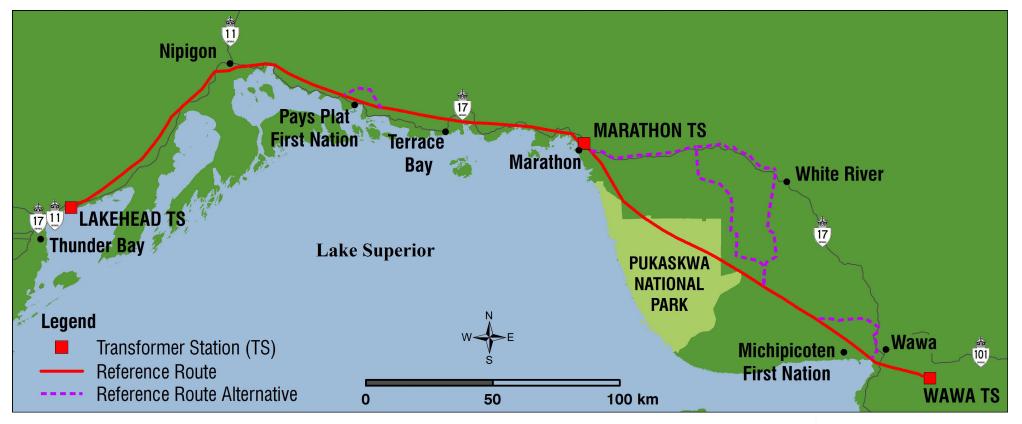
NextBridge draws on the experience and resources of three infrastructure leaders -NextEra Energy Canada, Enbridge Inc., and Borealis

What's Inside?

- Need for Supply in Northwestern Ontario
- Project Details
- Environmental Assessment Process
- Other Approvals
- Easements and Access to Land
- Consultation Activities
- Getting Involved
- Current Project Schedule
- Additional Resources

Infrastructure – in our plan for development, financing, construction, operation, and maintenance of the project, together with a well-aligned interest in owning and operating the new East-West Tie over the course of its useful life. NextBridge is committed to increasing the competiveness and cost effectiveness of providing transmission service to the ratepayers of Ontario.



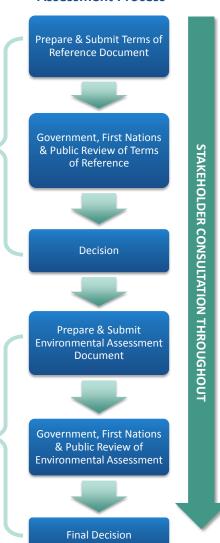


The Environmental Assessment Process

NextBridge has initiated the Terms of Reference (TOR) for the Environmental Assessment (EA) in accordance with Ontario's Environmental Assessment Act. During the EA, NextBridge will conduct environmental studies, and meet with agencies, community representatives, First Nations and Métis communities, and members of the public to determine the potential positive and negative impacts of the project on the people, places, businesses, economy and natural environment in the study area.

The first step in the EA process is the preparation of a TOR. The TOR outlines the work plan NextBridge will follow to address the requirements of the *Environmental Assessment Act*. If approved by the Minister of the Environment, the TOR will provide the framework for the second step in the process, the preparation of the EA.

Overview of Environmental Assessment Process



The Need for Supply in Northwestern Ontario

The Ontario Power Authority (OPA), the agency responsible for long-term electricity planning in the province, has recommended the new East-West Tie to ensure the long-term reliability of the electricity supply in northwestern Ontario, and has specified the timing and scope of this project.

Industrial activities in northwestern Ontario, particularly in the mining sector, are expected to drive strong electricity demand growth in the coming decade. Coupled with a decrease in supply in the area, the OPA forecasts a need for around 500 megawatts (MW) of new supply in northwestern Ontario by 2018.

The identified supply needs can be met with additional transmission or generation. The OPA analyzed these alternatives and recommended expansion of the East-West Tie based on technical, economic, and other considerations.

Other Approvals

In advance of construction, the project will also require:

- Leave to Construct approval from the Ontario Energy Board.
- Permits from provincial agencies, conservation authorities and municipalities.
- Federal review and/or permits may be required in some areas where federal lands may be impacted.

Project Details

The project will consist of an approximately 400 km double-circuit 230 kilovolt (kV) transmission line generally paralleling the existing double-circuit 230 kV transmission corridor connecting the Wawa Transformer Station (TS) to the Lakehead TS near Thunder Bay. The project will also require new and improved access roads and temporary laydown and work areas. The targeted inservice date is the first half of 2018.

A Reference Route has been identified along with possible alternatives to avoid potentially sensitive features. NextBridge will endeavour to select the route with the least overall impacts. To identify the final route, we will be considering the valuable feedback from all potentially affected community members, stakeholders, landowners, tenants, First Nations and Métis communities along all proposed routes. During the route selection process, we will consider factors such as hunting, trap lines, gathering activities, bird nesting sites, waterways, tourism, agricultural operations, environmental features, and impacts to residents and businesses. It is important to note that all routes are considered viable options at this time; however, only one transmission line will be built.

Easements and Access to Land

NextBridge will require easement interests to accommodate the approximately 56 metre (184 foot) permanent right-of-way required for the installation of the new line. The majority of activity will be contained within the permanent right-of-way however, in some instances, additional work space and access may be required for construction.

If your land has been identified as potentially impacted by the proposed project, a NextBridge representative will be contacting you within the next few weeks to further discuss this project. In order to properly assess potential impacts of the project, our team will need to conduct surveys and studies, and access to individual properties may be required. Access to land will be discussed with landowners along the potential routes to conduct these studies. If access to your property is required for study purposes, we will be contacting you. Please note that no property will be accessed without prior notice.

STEP 2

Study

Environmental

Assessment

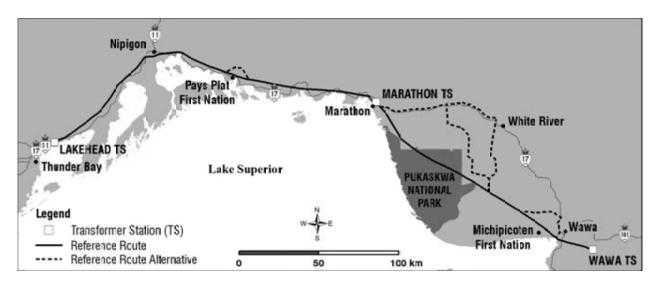
We would be pleased to discuss the project with any interested stakeholders and encourage you to contact us if you have any questions or concerns.



Notice of Commencement of Terms of Reference and Open Houses New East West Tie Transmission Project NextBridge Infrastructure

Nextoriage initiastructure

NextBridge Infrastructure (NextBridge) – a partnership between NextEra Energy Canada, Enbridge Inc., and Borealis Infrastructure – has initiated the Terms of Reference for the Environmental Assessment under the *Environmental Assessment Act* to construct an approximately 400 km long, double-circuit 230 kilovolt electric power transmission line from the Lakehead Transformer Station (TS) near Thunder Bay to the Wawa TS near Wawa, Ontario. The line is anticipated to generally parallel the existing double-circuit 230 kV transmission line between these two points with possible alternatives to avoid potentially sensitive features.



The Ontario Power Authority (OPA), the provincial agency responsible for long-term electricity planning, identified the expansion of the transmission system between Wawa and Thunder Bay in order to maintain a reliable, long-term supply of electricity to northwestern Ontario. The new East West Tie was recommended based on forecasted electricity demand and changes to the electricity supply in the area, as well as technical, economic, and other considerations. The new East West Tie was included as a priority project in the Government of Ontario's 2010 Long Term Energy Plan.

NextBridge will require easement interests to accommodate the approximately 56 metre (184 foot) permanent right-of-way required for the installation of the new line and will endeavour to select the route with the least overall impacts. The majority of activity will be contained within the permanent right-of-way, however, in some instances, additional work space and access may be required for construction. To identify the final route, NextBridge will be considering the valuable feedback from potentially affected stakeholders along the proposed routes. During the route selection process, factors such as hunting, trap lines, gathering activities, bird nesting sites, waterways, tourism, agricultural operations, environmental features, and impacts to residents and businesses will be considered. It is important to note that all routes are considered viable alternatives at this time; however, only one transmission line will be built.

The Process

This study will be carried out in accordance with the requirements of the *Environmental Assessment Act*. The first step in the process is the preparation of a Terms of Reference (TOR). The TOR outlines the work plan NextBridge will follow to address the requirements of the *Environmental Assessment Act*. If approved by the Minister of the Environment, the TOR will provide the framework for the second step of the process, the preparation of the Environmental Assessment (EA). Submission of the TOR is anticipated in early 2014 and the EA in early 2015. The target in-service date is the first half of 2018.

Consultation

Members of the community, public, agencies, First Nations and Métis communities, and other interested persons are encouraged to actively participate in the planning process by contacting project staff with questions, comments and by attending Open Houses for the project. Consultation opportunities, such as Open Houses, will be held throughout the planning process and will be advertised through mailings, newspaper notices, and through postings at www.nextbridge.ca.

The first round of Open Houses will provide an opportunity to learn about and provide input on the proposed project, EA process, development of the TOR, studies to be undertaken and route options. A NextBridge project team will be available to discuss the project and answer questions. Additional rounds of Open Houses will be held as the project moves forward.

The first round of Open Houses will be held as follows:

December 3 December 2 December 4 December 5 Thunder Bay Marathon Nipigon Wawa Nipigon Legion Michipicoten Memorial **Current River** Marathon Community Centre Branch #32 High School **Community Centre** 450 Dewe Avenue 102 Fifth Street 14 Hemlo Drive 3 Chris Simon Drive 4pm to 8pm 4pm to 8pm 4pm to 8pm 4pm to 8pm

Information presented at the Open Houses will be made available at www.nextbridge.ca for review and comment.

For further information on the proposed project please contact: Oliver Romaniuk, Project Manager, NextBridge Infrastructure 390 Bay Street, Suite 1720, Toronto, ON, M5H 2Y2

Phone: 1-888-767-3006 Email: <u>info@nextbridge.ca</u> Fax: 416-364-2533 www.nextbridge.ca



All personal information included in a submission – such as name, address, telephone number and property location – is collected, maintained and disclosed by the Ministry of the Environment for the purpose of transparency and consultation. The information is collected under the authority of the Environmental Assessment Act or is collected and maintained for the purpose of creating a record that is available to the general public as described in s.37 of the Freedom of Information and Protection of Privacy Act (FIPPA). Personal information you submit will become part of a public record that is available to the general public unless you request that your personal information remain confidential. For more information, please contact the Ministry of the Environment's Freedom of Information and Privacy Coordinator at (416) 327-1434.



January 10, 2014

RE: Proposed NextBridge Infrastructure East-West Tie Transmission Project – Draft Terms of Reference Available for Review

Following our consultation activities this past fall, NextBridge Infrastructure (NextBridge) is pleased to provide a draft of the Terms of Reference for the Environmental Assessment for your review and comment. This draft Terms of Reference provides information on the work that will be undertaken to confirm a preferred route and study potential effects of the proposed East-West Tie.

The proposed new East-West Tie is a new high voltage electric power transmission line, anticipated to generally parallel the existing 230 kilovolt transmission line between Thunder Bay and Wawa, Ontario with possible alternatives and minor local refinements to avoid potentially sensitive features. The proposed new 400 kilometre, double-circuit 230 kilovolt transmission line is needed to maintain a reliable, long-term supply of electricity in northwestern Ontario.

The draft Terms of Reference is available for review on the project web site at www.nextbridge.ca. Please provide any comments you may have by February 10, 2014. Comments can be submitted by mail or email to info@nextbridge.ca.

Input received will be considered for inclusion in the final Terms of Reference document which will be submitted to the Ministry of the Environment for formal review. The formal review process will include an opportunity for public and agency review of the final Terms of Reference.

We would like to thank you for your continued participation in our consultation program for this project. Your input is important to us. If you have any questions or concerns, or if you require further information regarding this project, please call our toll-free phone line at 1-888-767-3006 or email info@nextbridge.ca and leave your contact information or visit our project web site at www.nextbridge.ca.

Sincerely,

Cindy Tindell, Director NextBridge Infrastructure

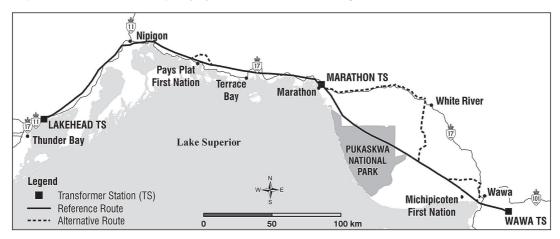
Cindy Tindell

Si vous désirez ces informations en français, s'il vous plaît contactez René C. Viau à 647-700-3028 ou renev@standardland.com.

Notice of Submission of the Terms of Reference New East-West Tie Transmission Project NextBridge Infrastructure

NextBridge Infrastructure (NextBridge) – a partnership between NextEra Energy Canada, Enbridge Inc., and Borealis Infrastructure – has prepared a Terms of Reference for an Individual Environmental Assessment for the new East-West Tie Transmission Project. NextBridge is submitting the Terms of Reference to the Ministry of the Environment as required by the Environmental Assessment Act. As part of the submission process, the public, landowners, other stakeholders and First Nations and Métis are encouraged to review the Terms of Reference and submit comments to the Ministry of the Environment.

NextBridge proposes to construct approximately 400 km of new transmission line. The Project will consist of a double-circuit 230 kilovolt (kV) transmission line generally paralleling the existing double-circuit 230 kV transmission corridor connecting the Wawa Transformer Station (TS) to the Lakehead TS near Thunder Bay. Alternative Routes have been identified around federal lands, including two First Nation reserves and Pukaskwa National Park. The Project will also require new and improved access roads and temporary laydown and work areas. The targeted in-service date is the first half of 2018.



Project Rationale

The Ontario Power Authority (OPA), the provincial agency responsible for long-term electricity planning, identified the expansion of the transmission system between Wawa and Thunder Bay in order to maintain a reliable, long-term supply of electricity to northwestern Ontario. The East-West Tie was recommended based on forecasted electricity demand and changes to the electricity supply in the area, as well as technical, economic, and other considerations. The East-West Tie was included as a priority project in the Government of Ontario's 2010 Long Term Energy Plan. The target in-service date is the first half of 2018.

The Environmental Assessment Process

The first step in the Environmental Assessment process is the preparation of a Terms of Reference (ToR). The ToR outlines the work plan NextBridge will follow to address the requirements of the *Environmental Assessment Act*. If approved by the Minister of the Environment, the ToR will provide the framework for the second step of the process, the preparation of the Environmental Assessment (EA).

Terms of Reference Review

The proposed ToR will be available for review beginning February 28, 2014 for a period of 31 days.

The ToR may be accessed on the Project web site at www.nextbridge.ca, and hard copies will available for review at the following locations in communities throughout the study area:

Municipal Offices

Township of Dorion – 170 Dorion Loop Rd., Dorion Township of Dorion – 52 Front St., Nipigon Town of Marathon – 4 Hemlo Dr., Marathon Township of Red Rock – 42 Salls St., Red Rock Township of Schreiber – 204 Alberta St., Schreiber Municipality of Shuniah – 420 Leslie Ave., Thunder Bay Township of Terrace Bay – 1 Selkirk Ave., Terrace Bay City of Thunder Bay – 500 Donald St. E., Thunder Bay Municipality of Wawa – 40 Broadway Ave., Wawa Township of White River – 102 Durham St., White River

Ministry of the Environment Offices

Environmental Approvals Branch – 2 St. Clair Ave. W., Floor 12A, Toronto Thunder Bay District Office – 435 James St. S., Suite 331, Thunder Bay

Public Libraries

Brodie Resource Library (TBPL), 216 Brodie St. S., Thunder Bay County Park Branch (TBPL), 1020 Dawson Rd., Thunder Bay Dorion Public Library, 170 Dorion Loop Rd., Dorion Nipigon Public Library, 52 Front St., Nipigon Red Rock Public Library, 42 Salls St., Red Rock Schreiber Public Library, 314 Scotia St., Schreiber Terrace Bay Public Library, 13 Selkirk Ave., Terrace Bay Marathon Public Library, 22 Peninsula Rd., Marathon Wawa Public Library, 40 Broadway Ave., Wawa White River Public Library, 123 Superior St., White River

Proponent's Office

NextBridge Infrastructure, 390 Bay St., Suite 1720, Toronto

Submitting Your Comments

Written comments about the Terms of Reference must be submitted by March 31, 2014 to the Ministry of the Environment:

Dave Bell Special Project Officer Ministry of the Environment Environmental Approvals Branch 2 St. Clair Ave. W., Floor 12A Toronto, ON M4V 1L5 Tel: 416-314-8001

Fax: 416-314-8452

Email: dave.jr.bell@ontario.ca

Comments submitted to the Ministry of the Environment will be forwarded to NextBridge.

For further information on the proposed project please contact:

Michael Power, Project Director, NextBridge Infrastructure 390 Bay St., Suite 1720, Toronto, ON M5H 2Y2

Phone: 1-888-767-3006 Email: info@nextbridge.ca Fax: 416-364-2533 www.nextbridge.ca

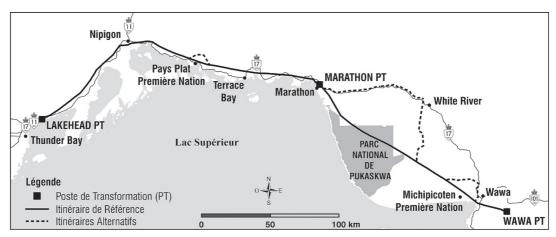
All personal information included in a submission – such as name, address, telephone number and property location – is collected, maintained and disclosed by the Ministry of the Environment for the purpose of transparency and consultation. The information is collected under the authority of the Environmental Assessment Act or is collected and maintained for the purpose of creating a record that is available to the general public as described in s.37 of the Freedom of Information and Protection of Privacy Act. Personal information you submit will become part of a public record that is available to the general public unless you request that your personal information remain confidential. For more information, please contact the Project Officer or the Ministry of the Environment's Freedom of Information and Privacy Coordinator at (416) 327-1434.



Avis de présentation du mandat Projet de transmission sur la nouvelle ligne d'interconnexion Est-Ouest **NextBridge Infrastructure**

NextBridge Infrastructure (NextBridge), issu d'un partenariat entre NextEra Energy Canada, Enbridge Inc. et Borealis Infrastructure, a préparé le mandat d'une évaluation environnementale individuelle pour le projet de transmission sur la nouvelle ligne d'interconnexion Est-Ouest. Conformément à la Loi sur les évaluations environnementales, NextBridge présente le mandat au ministère de l'Environnement. Dans le cadre du processus de présentation, le public, les propriétaires fonciers, les autres intervenants, ainsi que les Premières Nations et les Métis sont encouragés à examiner le mandat et à envoyer leurs commentaires au ministère de l'Environnement.

NextBridge a l'intention de construire une nouvelle ligne de transport d'environ 400 km. Le projet consistera en une ligne de transport à double circuit de 230 kilovolts qui, en général, sera comparable à la ligne de transport à double circuit de 230 kilovolts qui relie actuellement le poste de transformation de Wawa à celui de Lakehead, près de Thunder Bay. D'autres itinéraires contournant les territoires domaniaux, notamment deux réserves des Premières Nations et le parc national du Canada Pukaskwa, ont été définis. De nouvelles routes d'accès améliorées ainsi que des aires de travail et de dépôt de l'équipement seront nécessaires dans le cadre du projet. La date de mise en service prévue se situe dans le premier semestre de 2018.



Justification du projet

Ontario Power Authority (OPA), l'organisme provincial chargé de la planification à long terme de l'électricité, a déterminé que l'expansion du système de transport d'électricité entre Wawa et Thunder Bay était nécessaire pour maintenir un approvisionnement en électricité à long terme stable vers le nord-ouest de l'Ontario. La ligne d'interconnexion Est-Ouest a été recommandée en se basant sur la demande en électricité prévue et sur les changements à l'approvisionnement en électricité dans la région, ainsi que sur des facteurs techniques, économiques et d'autre nature. La ligne d'interconnexion Est-Ouest a été incluse comme projet prioritaire dans le Plan énergétique à long terme du gouvernement de l'Ontario pour 2010. La mise en service pourrait avoir lieu lors du premier semestre de 2018.

Processus d'évaluation environnementale

La première étape du processus d'évaluation environnementale consiste en la préparation d'un mandat. Ce dernier précise le plan de travail qui sera suivi par NextBridge pour respecter les exigences de la Loi sur les évaluations environnementales. S'il est approuvé par le ministre de l'Environnement, le mandat fournira le cadre requis pour la deuxième étape du processus, à savoir la préparation de l'évaluation environnementale (EE).

Examen du mandat

Le mandat proposé pourra être examiné pendant une période de 31 jours, à compter du 28 février 2014.

Le mandat peut être consulté sur le site Web du projet, à l'adresse www.nextbridge.ca; des copies papier seront mises à disposition aux fins d'examen dans les collectivités de la zone étudiée, aux endroits suivants :

Bureaux municipaux Canton de Dorion – 170, route Dorion Loop, Dorion Canton de Nipigon - 52, rue Front, Nipigon Ville de Marathon - 4, chemin Hemlo, Marathon Canton de Red Rock – 42, rue Salls, Red Rock Canton de Schreiber – 204, rue Alberta, Schreiber Municipalité de Shuniah - 420, avenue Leslie, Thunder Bay Canton de Terrace Bay - 1, avenue Selkirk, Terrace Bay Ville de Thunder Bay - 500, rue Donald Est, Thunder Bay Municipalité de Wawa - 40, avenue Broadway, Wawa Canton de White River – 102, rue Durham, White River

Bureaux du ministère de l'Environnement

Division de la planification environnementale - 2, avenue St. Clair Ouest, étage 12A, Toronto

Bureau de district de Thunder Bay - 435, rue James Sud, bureau 331, Thunder Bay

Bibliothèques publiques

Dibliothèque Brodie (TBPL), 216, rue Brodie Sud, Thunder Bay Division de County Park (TBPL), 1020, route Dawson, Thunder Bay Bibliothèque publique de Dorion, 170, route Dorion Loop, Dorion Bibliothèque publique de Nipigon, 52, rue Front, Nipigon Bibliothèque publique de Red Rock, 42, rue Salls, Red Rock Bibliothèque publique de Schreiber, 314, rue Scotia, Schreiber Bibliothèque publique de Terrace Bay, 13, avenue Selkirk, Terrace Bay Bibliothèque publique de Marathon, 22, route Peninsula, Marathon Bibliothèque publique de Wawa, 40, avenue Broadway, Wawa Bibliothèque publique de White River, 123, rue Superior, White River

Bureau du promoteur du projet

NextBridge Infrastructure, 390, rue Bay, bureau 1720, Toronto

Envoi de vos commentaires

Les commentaires écrits concernant le mandat doivent être envoyés au plus tard le 31 mars 2014 au ministère de l'Environnement :

Dave Bell

Agent des projets spéciaux Ministère de l'Environnement Division de la planification environnementale 2, avenue St. Clair Ouest, étage 12A Toronto (Ontario) M4V 1L5 Téléphone: 416 314-8001 Télécopieur: 416 314-8452

Courriel: dave.jr.bell@ontario.ca Les commentaires envoyés au ministère de l'Environnement seront transmis à NextBridge.

Pour obtenir de plus amples renseignements sur la proposition de

projet, veuillez prendre contact avec : Michael Power, directeur de projet, NextBridge Infrastructure

390, rue Bay, bureau 1720, Toronto (Ontario) M5H 2Y2 Téléphone : 1 888 767-3006

Courriel: info@nextbridge.ca Télécopieur: 416 364-2533 www.nextbridge.ca

Tous les renseignements personnels inclus dans une soumission, tels que le nom, l'adresse, le numéro de téléphone et l'emplacement de la propriété, sont recueillis, conservés et divulgués par le ministère de l'Environnement à des fins de transparence et de consultation. Ces renseignements sont recueillis en vertu de la Loi sur les évaluations environnementales ou sont recueillis et conservés en vue de créer un dossier qui sera mis à la disposition du grand public, tel que le décrit l'article 37 de la Loi sur l'accès à l'information et la protection de la vie privée. Les renseignements personnels feront partie d'un dossier public qui sera à la disposition du grand public, sauf si vous demandez qu'ils soient tenus confidentiels. Pour obtenir de plus amples informations, veuillez prendre contact avec l'agent de projet ou le coordonnateur de l'accès à l'information et de la protection de la vie privée au 416 327-1434.





March 24, 2014

RE: Proposed NextBridge Infrastructure East-West Tie 230 kV Double Circuit Transmission Line Project

Hello,

A new electric power transmission line, anticipated to generally parallel the existing East West Tie between Thunder Bay and Wawa, Ontario, is being developed to maintain a reliable, long-term supply of electricity in northwestern Ontario.

NextBridge Infrastructure (NextBridge), a partnership between NextEra Energy Canada, Enbridge Inc., and Borealis Infrastructure, has submitted Terms of Reference for Environmental Assessment for a new 400 kilometre, double-circuit 230 kilovolt transmission line that generally parallels an existing double-circuit, 230 kV transmission line corridor connecting the Wawa Transformer Station (TS) to the Lakehead TS near Thunder Bay (with a connection at Marathon TS). You are receiving this letter because you have been identified as a potentially directly affected or adjacent landowner located near the proposed Project.

We have discovered that during our initial identification of potentially impacted parcels that you may not have received our original correspondence, which included;

- 1. November 2013 Mailing Project letter, newsletter, and Notice of Commencement,
- 2. January 2014 Mailing Project letter notifying stakeholders that Draft Terms of Reference were available for review,
- 3. February 2014 Mailing Project letter and Notice of Submission of the Terms of Reference to the Ontario Ministry of Environment (MOE).

– all of which are enclosed for your review. In the event that you have not previously received this correspondence, we apologize for any inconvenience that this may have caused. We emphasize that we are still in the Project planning and development phase and are interested in your views and input. We would be pleased to hear from you with any questions or concerns you may have with regard to the Project. You will be included in future Project update mailings.

We would also like to take this opportunity to provide you with notice that Terms of Reference for the Environmental Assessment are available for your review and comment. The Terms of Reference outline the anticipated work plan that will be undertaken to confirm a preferred route and study potential effects of the proposed East-West Tie Project. The Terms of Reference are available for review on the Project web site at www.nextbridge.ca. **Please provide any comments you may have by March 31, 2014**. Comments can be submitted by mail or email to;

Dave Bell
Special Project Officer
Ministry of the Environment
Environmental Approvals Branch
2 St. Clair Ave. W., Floor 12A
Toronto, ON M4V 1L5

Tel: 416-314-8001 Fax: 416-314-8452

Email: dave.jr.bell@ontario.ca



Comments received during the review period and the responses provided by NextBridge will be considered by the Minister of the Environment when making a decision about the proposed Terms of Reference.

Please bear in mind that we are still very early in the development phase of the Project, and comments or questions that NextBridge receives *after* March 31, 2014, will still be considered. There will also be further opportunities to actively participate in our consultation program throughout the development phase of the Project, including Open Houses that are planned for later in 2014. The locations, dates and times of these Open Houses are yet to be determined, and will be publically advertised closer to the time.

Additionally, a public Town Hall Meeting will take place in the Township of Dorion at the Dorion Community Centre, located on Dorion Loop Road, on March 31, 2014 at 7:00pm. NextBridge representatives will be in attendance at this meeting to answer questions and receive comments regarding the proposed Project should you be interested in attending.

We would like to thank you for your participation in our consultation program for this Project. Your input is important to us. If you have any questions or concerns, or if you require further information regarding this Project, please call our toll-free phone line at 1-888-767-3006 or email info@nextbridge.ca and leave your contact information or visit our Project web site at www.nextbridge.ca.

Sincerely,

Michael Power, P.Eng.

Project Director – East-West Tie Transmission Project

NextBridge Infrastructure

Attachments

Si vous désirez ces informations en français, s'il vous plaît contactez NextBridge au 1-800-767-3006 ou info@nextbridge.ca.



May 27, 2014

RE: Proposed NextBridge Infrastructure East-West Tie 230 kV Double Circuit Transmission Line Project

Hello,

A new electric power transmission line, anticipated to generally parallel the existing East West Tie between Thunder Bay and Wawa, Ontario, is being developed to maintain a reliable, long-term supply of electricity in northwestern Ontario.

NextBridge Infrastructure (NextBridge), a partnership between NextEra Energy Canada, Enbridge Inc., and Borealis Infrastructure, has submitted Terms of Reference for Environmental Assessment for a new 400 kilometre, double-circuit 230 kilovolt transmission line that generally parallels an existing double-circuit, 230 kV transmission line corridor connecting the Wawa Transformer Station (TS) to the Lakehead TS near Thunder Bay (with a connection at Marathon TS). You are receiving this letter because you have been identified as a potentially directly affected or adjacent landowner located near the proposed Project.

We have discovered that during our initial identification of potentially impacted parcels that you may not have received our original correspondence, which included;

- 1. November 2013 Mailing Project letter, newsletter, and Notice of Commencement,
- 2. January 2014 Mailing Project letter notifying stakeholders that Draft Terms of Reference were available for review,
- 3. February 2014 Mailing Project letter and Notice of Submission of the Terms of Reference to the Ontario Ministry of Environment (MOE).

– all of which are enclosed for your review. In the event that you have not previously received this correspondence, we apologize for any inconvenience that this may have caused. We emphasize that we are still in the Project planning and development phase and are interested in your views and input. We would be pleased to hear from you with any questions or concerns you may have with regard to the Project. You will be included in future Project update mailings. There will also be further opportunities to actively participate in our consultation program throughout the development phase of the Project, including Open Houses that are planned for later in 2014. The locations, dates and times of these Open Houses are yet to be determined, and will be publically advertised closer to the time.

We would like to thank you for your participation in our consultation program for this Project. Your input is important to us. If you have any questions or concerns, or if you require further information regarding this Project, please call our toll-free phone line at 1-888-767-3006 or email info@nextbridge.ca and leave your contact information or visit our Project web site at www.nextbridge.ca.

Sincerely,

Michael Power, P.Eng.

Project Director – East-West Tie Transmission Project

NextBridge Infrastructure

Attachments

Si vous désirez ces informations en français, s'il vous plaît contactez NextBridge au 1-800-767-3006 ou info@nextbridge.ca.