

- Preliminary Preferred Route
- Study Area
- No Potential (Disturbed)
- No Potential (Low and Wet)
- Potential (Requires Stage 2 Test-pit Survey at a
- 5m Interval)
- Major Road
- Minor Road
- Watercourse Waterbody

Coordinate System: NAD 1983 UTM Zone 17N
 Base features produced under license with the Ontario Ministry of Natural Resources and Forestry @ Queen's Printer for Ontario, 2018,
 Orthoimagery @ MNRF, 2015. Imagery Date, 2015.

mes no responsibility for data supplied in electronic format. The recipient accepts full responsibility for verifying the accuracy and completeness of the data. The recipient releases Stantec, its officers, employees, consultants and agents, from any and all claims arising in any way from the content or provision of the data. imer: Stantec as

Filed: 2019-05-01, EB-2018-0263, OEB 15, Attachment 1, Page 1 of 78

200 metres 1:5,000 (At original document size of 11x17)

100

0



EPCOR

Project Location Counties Of Bruce, Grey and Huron

160950831 REVA Prepared by SPE on 2018-12-17 Technical Review by BCC on 2018-06-13

Client/Project EPCOR UTILITIES INC. NATURAL GAS SERVICE KINCARDINE STAGE 1 ARCHAEOLOGICAL ASSESSMENT Figure No.

5-1 Title



Notes

Legend

- Preliminary Preferred Route
- Study Area
- No Potential (Disturbed)
- Potential (Requires Stage 2 Test-pit Survey at a
 - 5m Interval)
- Previously Assessed, SJAI 2016
- Major Road
- Minor Road Watercourse
- Waterbody

Coordinate System: NAD 1983 UTM Zone 17N
 Base features praduced under license with the Ontario Ministry of Natural Resources and Forestry @ Queen's Printer for Ontario, 2018.
 Orthoimagery @ MNRF, 2015. Imagery Date, 2015.

aimer: Stantec assumes no responsibility for data supplied in electronic format. The recipient accepts full responsibility for verifying the accuracy and completeness of the data. The recipient releases Stantec, its officers, employees, consultants and agents, from any and all claims arising in any way from the content or provision of the data.

100 1:5,000 (At original document size of 11x17)

0

Filed: 2019-05-01, EB-2018-0263, OEB 15, Attachment 1, Page 2 of 78

200 💻 metres



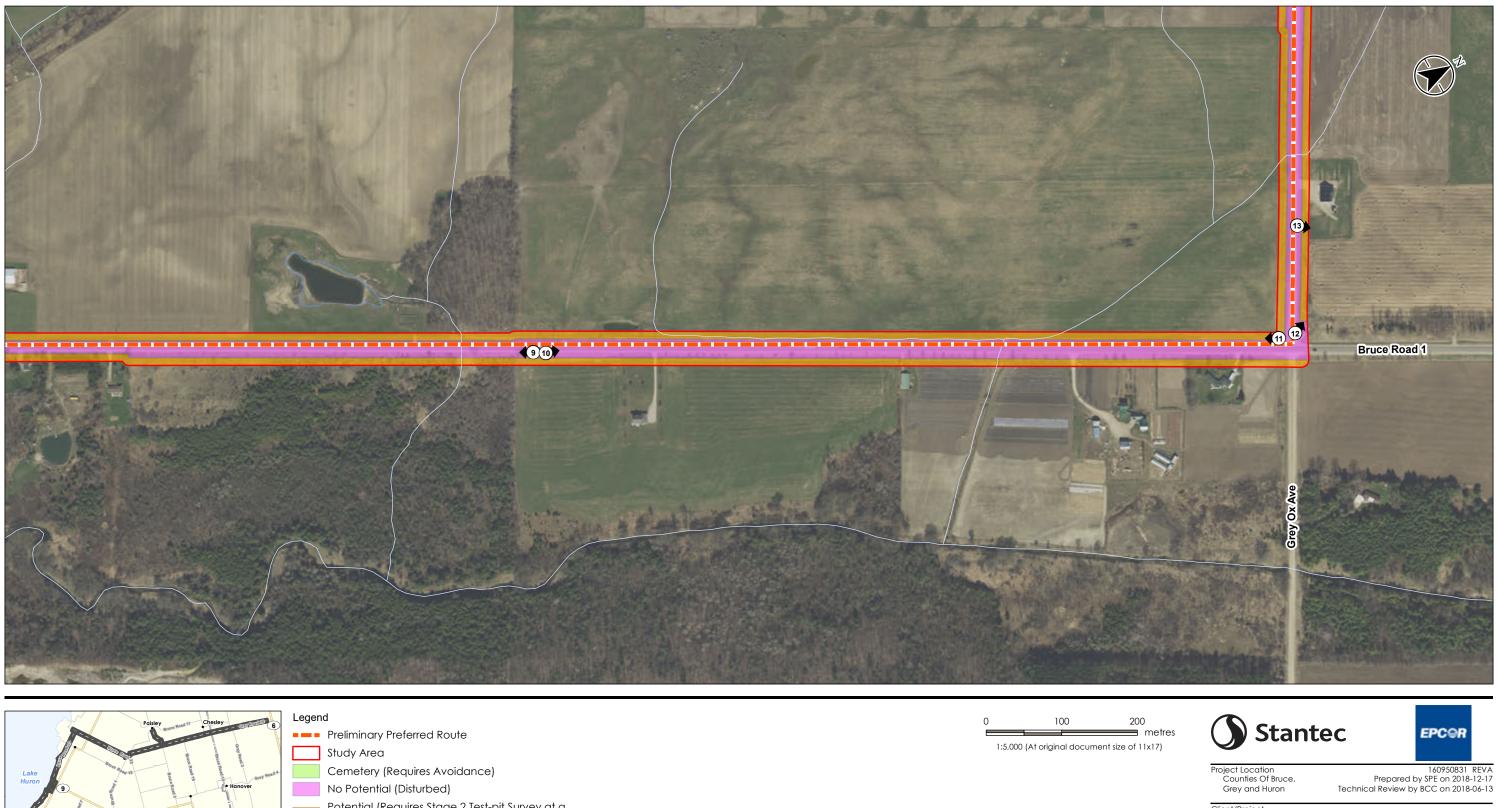
EPCOR

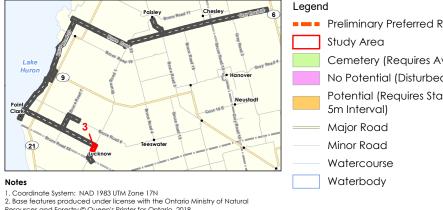
Project Location Counties Of Bruce, Grey and Huron

160950831 REVA Prepared by SPE on 2018-12-17 Technical Review by BCC on 2018-06-13

Client/Project EPCOR UTILITIES INC. NATURAL GAS SERVICE KINCARDINE STAGE 1 ARCHAEOLOGICAL ASSESSMENT Figure No.

5-2 Title





- Potential (Requires Stage 2 Test-pit Survey at a

Coordinate System: NAD 1983 UTM Zone 17N
 Bose features produced under license with the Ontario Ministry of Natural Resources and Forestry © Queen's Printer for Ontario, 2018.
 Orthoimagery © MNRF, 2015. Imagery Date, 2015.

laimer: Stantec assumes no responsibility for data supplied in electronic format. The recipient accepts full responsibility for verifying the accuracy and completeness of the data. The recipient releases Stantec, its officers, employees, consultants and agents, from any and all claims arising in any way from the content or provision of the data.

Filed: 2019-05-01, EB-2018-0263, OEB 15, Attachment 1, Page 3 of 78

Client/Project EPCOR UTILITIES INC. NATURAL GAS SERVICE KINCARDINE STAGE 1 ARCHAEOLOGICAL ASSESSMENT

Figure No. 5-3



- Preliminary Preferred Route
- Study Area
- No Potential (Disturbed)
- Potential (Requires Stage 2 Test-pit Survey at a
- 5m Interval)
- Minor Road
- Watercourse

0 100

1:5,000 (At original document size of 11x17)

Notes 1. Coordinate System: NAD 1983 UTM Zone 17N 2. Base features produced under license with the Ontario Ministry of Natural Resources and Forestry © Queen's Printer for Ontario, 2018. 3. Orthoimagery © MNRF, 2015. Imagery Date, 2015.

Disclaimer: Stantec assumes no responsibility for data supplied in electronic format. The recipient accepts full responsibility for verifying the accuracy and completeness of the data. The recipient releases Stantec, its officers, employees, consultants and agents, from any and all claims arising in any way from the content or provision of the data.

Filed: 2019-05-01, EB-2018-0263, OEB 15, Attachment 1, Page 4 of 78

200 metres e of 11x17)

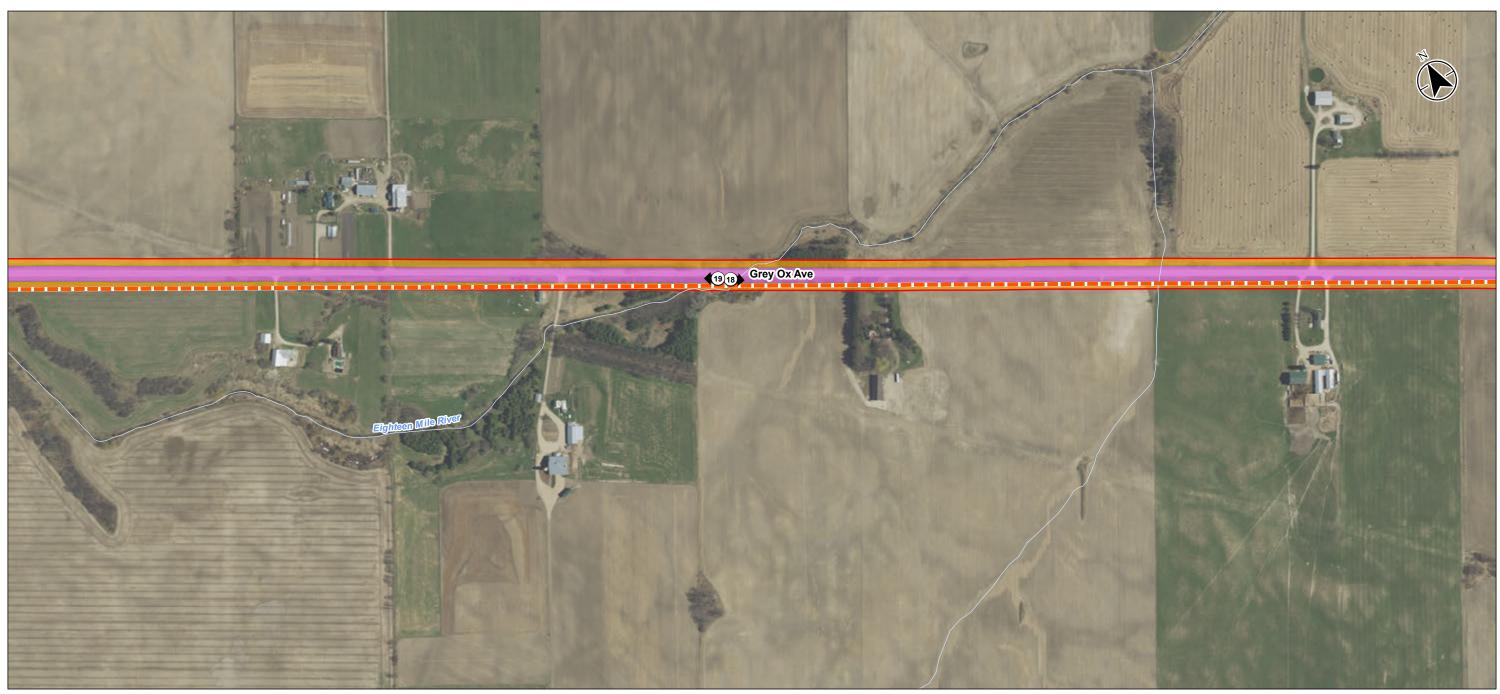




Project Location Counties Of Bruce, Grey and Huron 160950831 REVA Prepared by SPE on 2018-12-17 Technical Review by BCC on 2018-06-13

Client/Project EPCOR UTILITIES INC. NATURAL GAS SERVICE KINCARDINE STAGE 1 ARCHAEOLOGICAL ASSESSMENT Figure No.

5-4



- Preliminary Preferred Route
- Study Area
- No Potential (Disturbed)
- Potential (Requires Stage 2 Test-pit Survey at a
- 5m Interval)
- Minor Road
- Watercourse

0 100

1:5,000 (At original document size of 11x17)

Notes 1. Coordinate System: NAD 1983 UTM Zone 17N 2. Base features produced under license with the Ontario Ministry of Natural Resources and Forestry @ Queen's Printer for Ontario, 2018. 3. Orthoimagery @ MNRF, 2015. Imagery Date, 2015.

Disclaimer: Stantec assumes no responsibility for data supplied in electronic format. The recipient accepts full responsibility for verifying the accuracy and completeness of the data. The recipient releases Stantec, its officers, employees, consultants and agents, from any and all claims arising in any way from the content or provision of the data.

Filed: 2019-05-01, EB-2018-0263, OEB 15, Attachment 1, Page 5 of 78

200 metres e of 11x17)

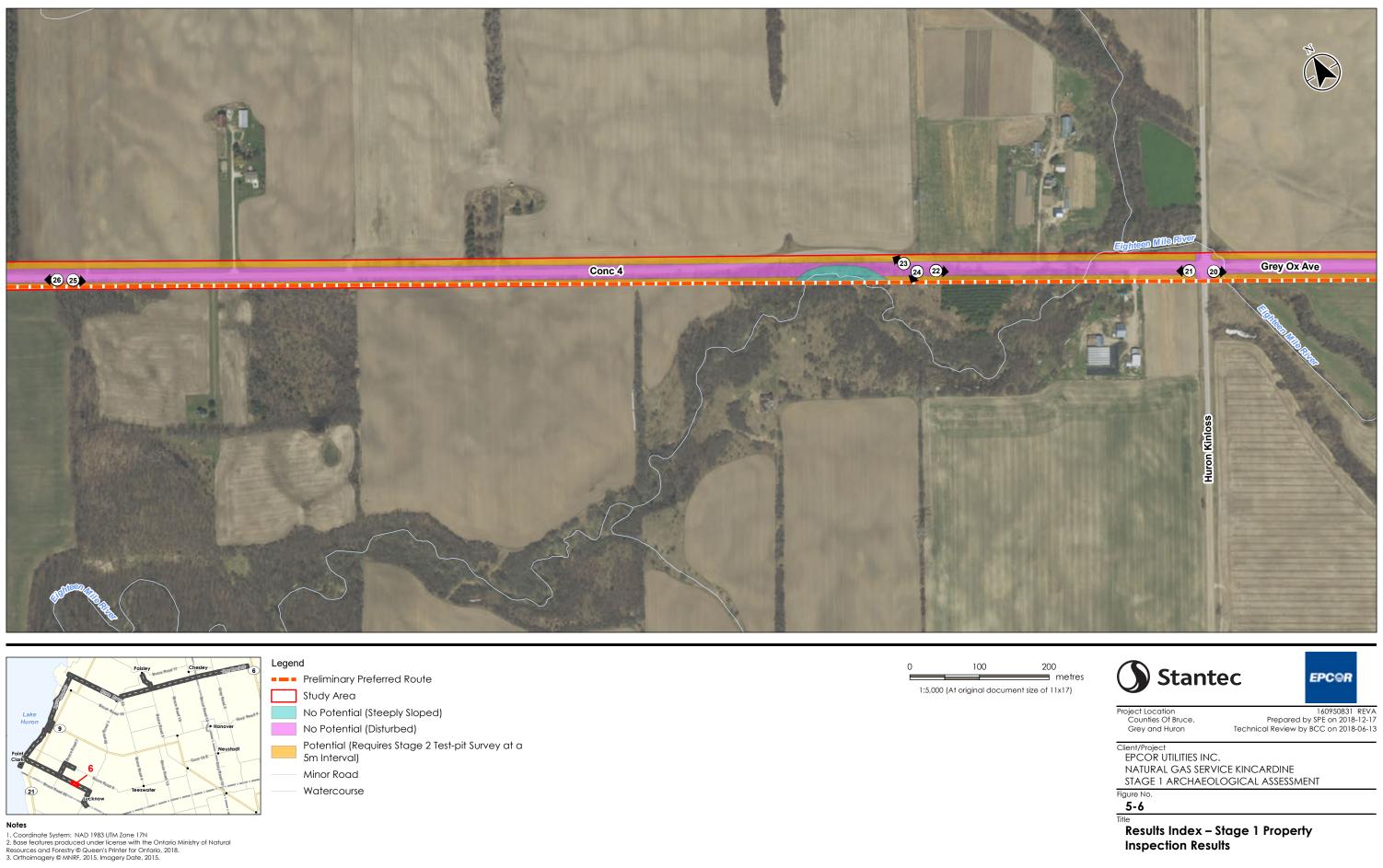




Project Location Counties Of Bruce, Grey and Huron 160950831 REVA Prepared by SPE on 2018-12-17 Technical Review by BCC on 2018-06-13

Client/Project EPCOR UTILITIES INC. NATURAL GAS SERVICE KINCARDINE STAGE 1 ARCHAEOLOGICAL ASSESSMENT Figure No.

5-5



laimer: Stantec assumes no responsibility for data supplied in electronic format. The recipient accepts full responsibility for verifying the accuracy and completeness of the data. The recipient releases Stantec, its officers, employees, consultants and agents, from any and all claims arising in any way from the content or provision of the data.

Filed: 2019-05-01, EB-2018-0263, OEB 15, Attachment 1, Page 6 of 78



- No Potential (Disturbed)
- Potential (Requires Stage 2 Test-pit Survey at a
- 5m Interval)
- Minor Road
- Watercourse

Notes Coordinate System: NAD 1983 UTM Zone 17N
 Base features praduced under license with the Ontario Ministry of Natural Resources and Forestry @ Queen's Printer for Ontario, 2018.
 Orthoimagery @ MNRF, 2015. Imagery Date, 2015.

isclaimer; Stantec assumes no responsibility for data supplied in electronic format. The recipient accepts full responsibility for verifying the accuracy and completeness of the data. The recipient releases Stantec, its officers, employees, consultants and agents, from any and all claims arising in any way from the content or provision of the data.

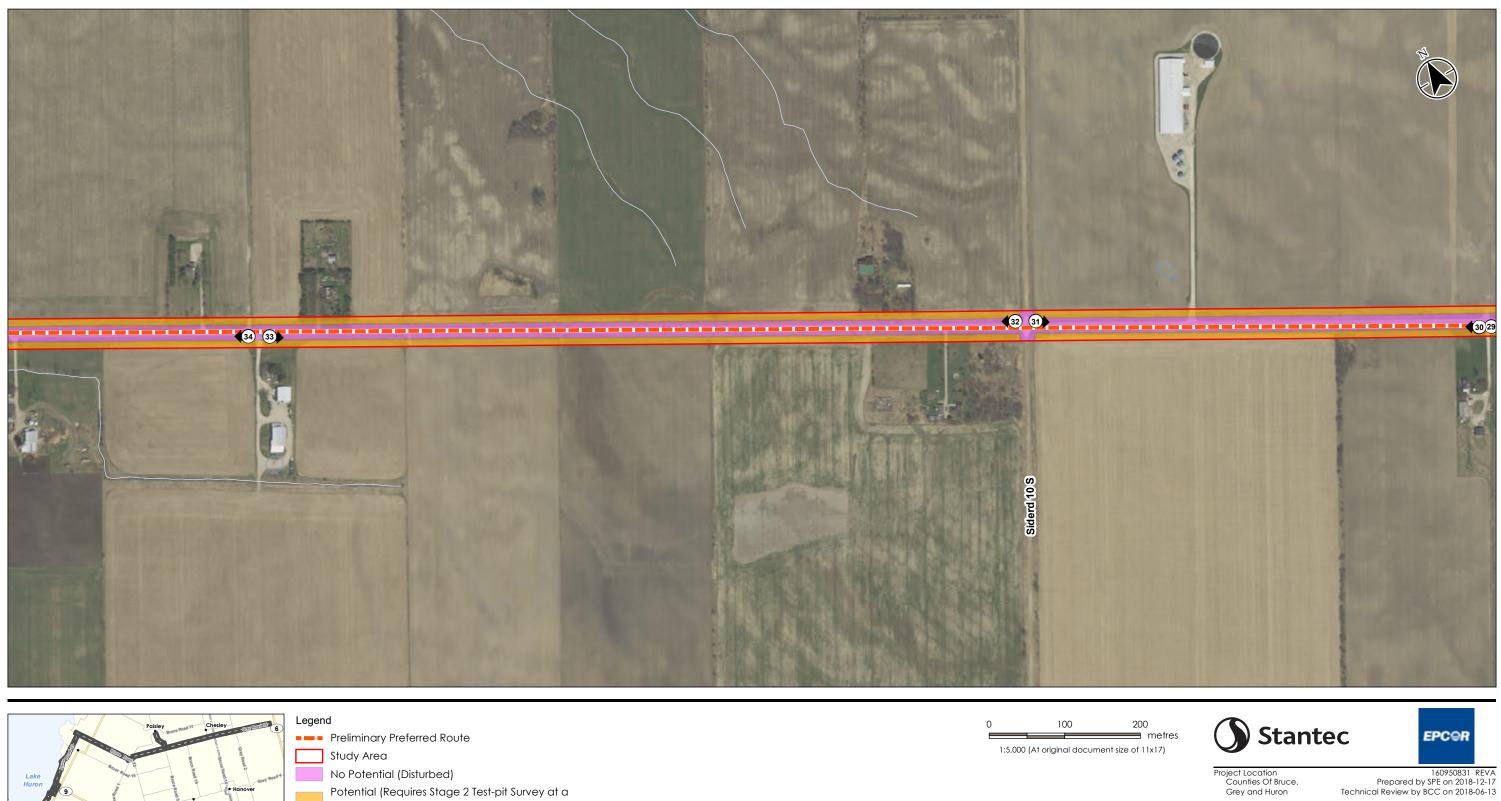
Filed: 2019-05-01, EB-2018-0263, OEB 15, Attachment 1, Page 7 of 78

Project Location Counties Of Bruce, Grey and Huron

160950831 REVA Prepared by SPE on 2018-12-17 Technical Review by BCC on 2018-06-13

Client/Project EPCOR UTILITIES INC. NATURAL GAS SERVICE KINCARDINE STAGE 1 ARCHAEOLOGICAL ASSESSMENT Figure No.

5-7 Title



- 5m Interval)
- Minor Road
- Watercourse
- Waterbody

Notes Coordinate System: NAD 1983 UTM Zone 17N
 Base features praduced under license with the Ontario Ministry of Natural Resources and Forestry @ Queen's Printer for Ontario, 2018.
 Orthoimagery @ MNRF, 2015. Imagery Date, 2015.

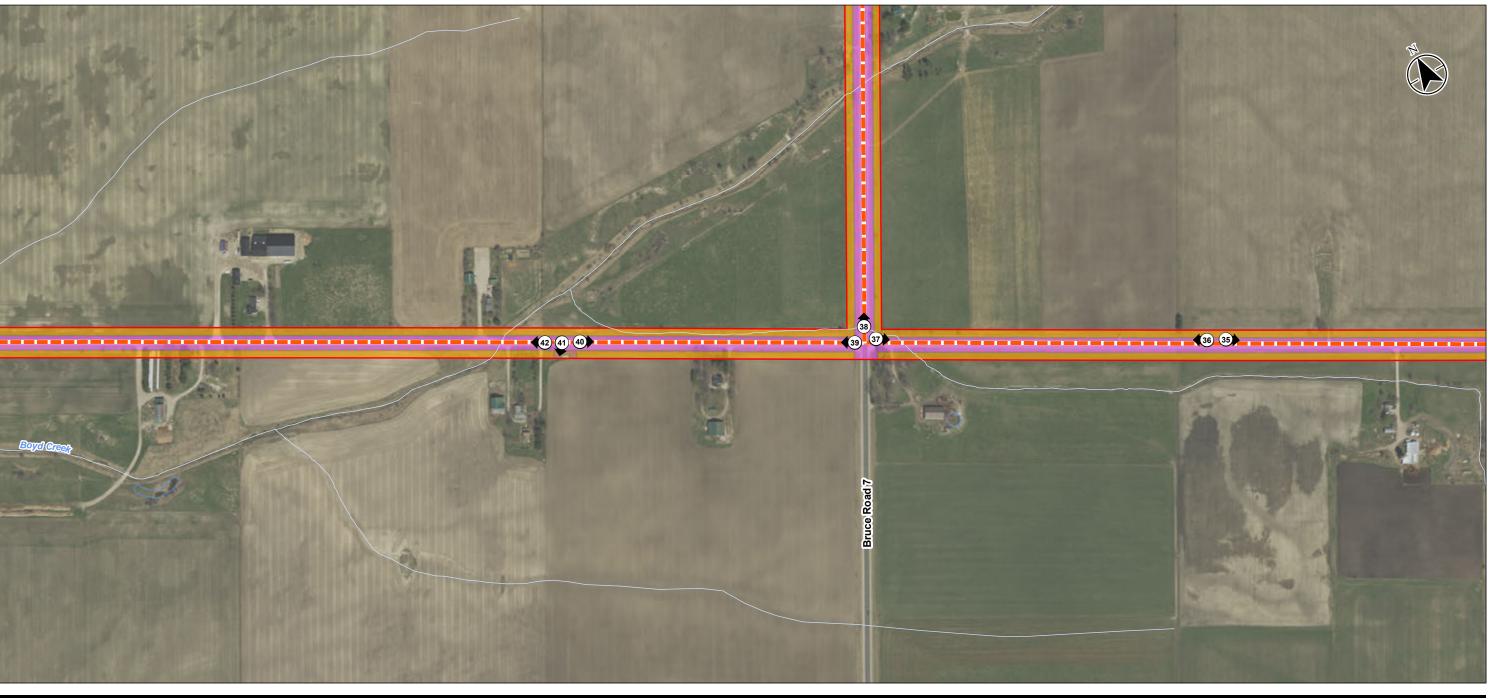
claimer: Stantec assumes no responsibility for data supplied in electronic format. The recipient accepts full responsibility for verifying the accuracy and completeness of the data. The recipient releases Stantec, its officers, employees, consultants and agents, from any and all claims arising in any way from the content or provision of the data.

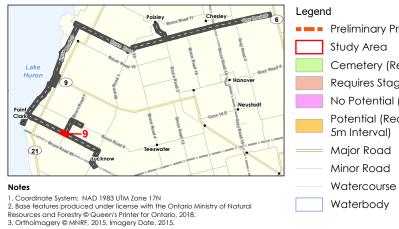
Filed: 2019-05-01, EB-2018-0263, OEB 15, Attachment 1, Page 8 of 78

Client/Project EPCOR UTILITIES INC. NATURAL GAS SERVICE KINCARDINE STAGE 1 ARCHAEOLOGICAL ASSESSMENT Figure No.

5-8 Title







Preliminary Preferred Route

- Cemetery (Requires Avoidance)
- Requires Stage 3 Cemetery Investigation
- No Potential (Disturbed)
- Potential (Requires Stage 2 Test-pit Survey at a

laimer: Stantec assumes no responsibility for data supplied in electronic format. The recipient accepts full responsibility for verifying the accuracy and completeness of the data. The recipient releases Stantec, its officers, employees, consultants and agents, from any and all claims arising in any way from the content or provision of the data.

Filed: 2019-05-01, EB-2018-0263, OEB 15, Attachment 1, Page 9 of 78

200 💻 metres 1:5,000 (At original document size of 11x17)

100

_

0



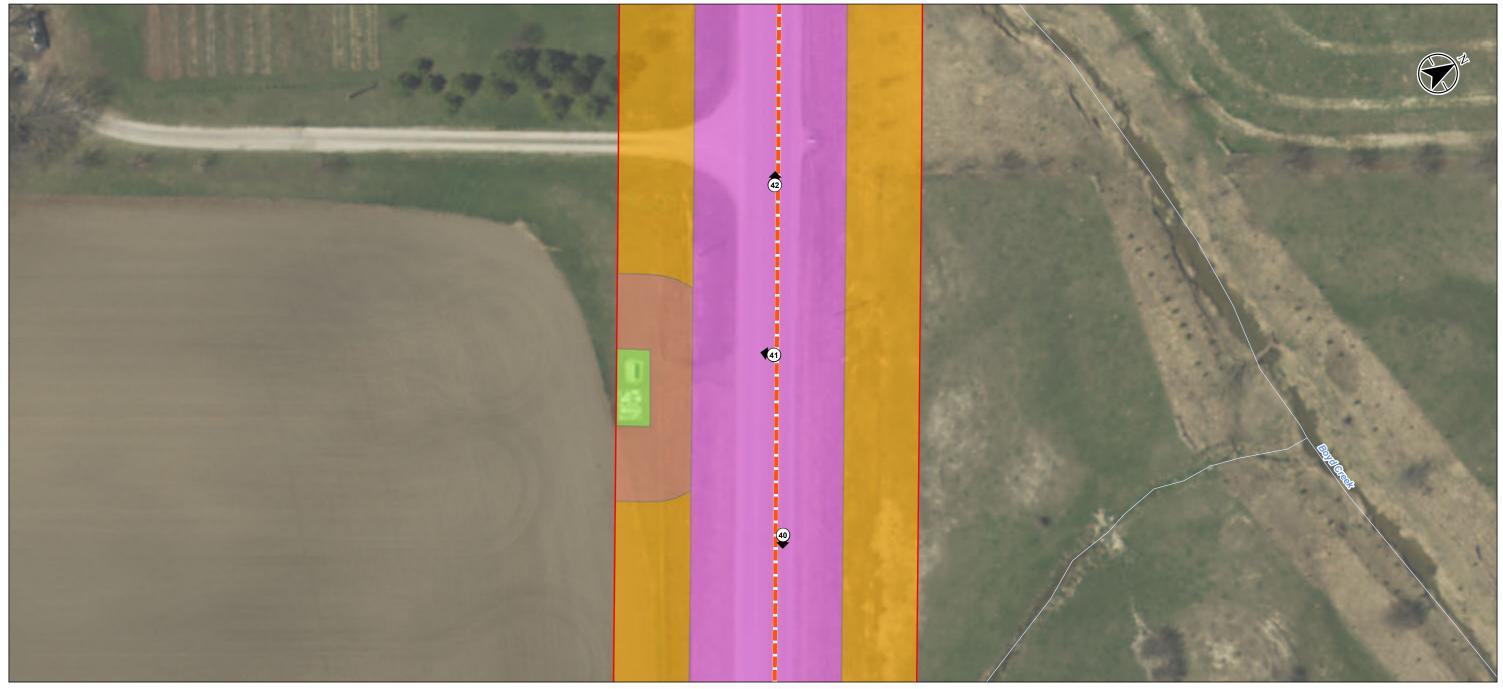
EPCOR

Project Location Counties Of Bruce, Grey and Huron

160950831 REVA Prepared by SPE on 2018-12-17 Technical Review by BCC on 2018-06-13

Client/Project EPCOR UTILITIES INC. NATURAL GAS SERVICE KINCARDINE STAGE 1 ARCHAEOLOGICAL ASSESSMENT Figure No.

5-9



- Preliminary Preferred Route
- Study Area
- Cemetery (Requires Avoidance)
- Requires Stage 3 Cemetery Investigation
- No Potential (Disturbed)
- Potential (Requires Stage 2 Test-pit Survey at a
- 5m Interval)
- Minor Road
- Watercourse

Notes Coordinate System: NAD 1983 UTM Zone 17N
 Base features praduced under license with the Ontario Ministry of Natural Resources and Forestry @ Queen's Printer for Ontario, 2018.
 Orthoimagery @ MNRF, 2015. Imagery Date, 2015. claimer: Stantec assumes no responsibility for data supplied in electronic format. The recipient accepts full responsibility for verifying the accuracy and completeness of the data. The recipient releases Stantec, its officers, employees, consultants and agents, from any and all claims arising in any way from the content or provision of the data.

0 10 1:500 (At original document size of 11x17)

Filed: 2019-05-01, EB-2018-0263, OEB 15, Attachment 1, Page 10 of 78

20 metres



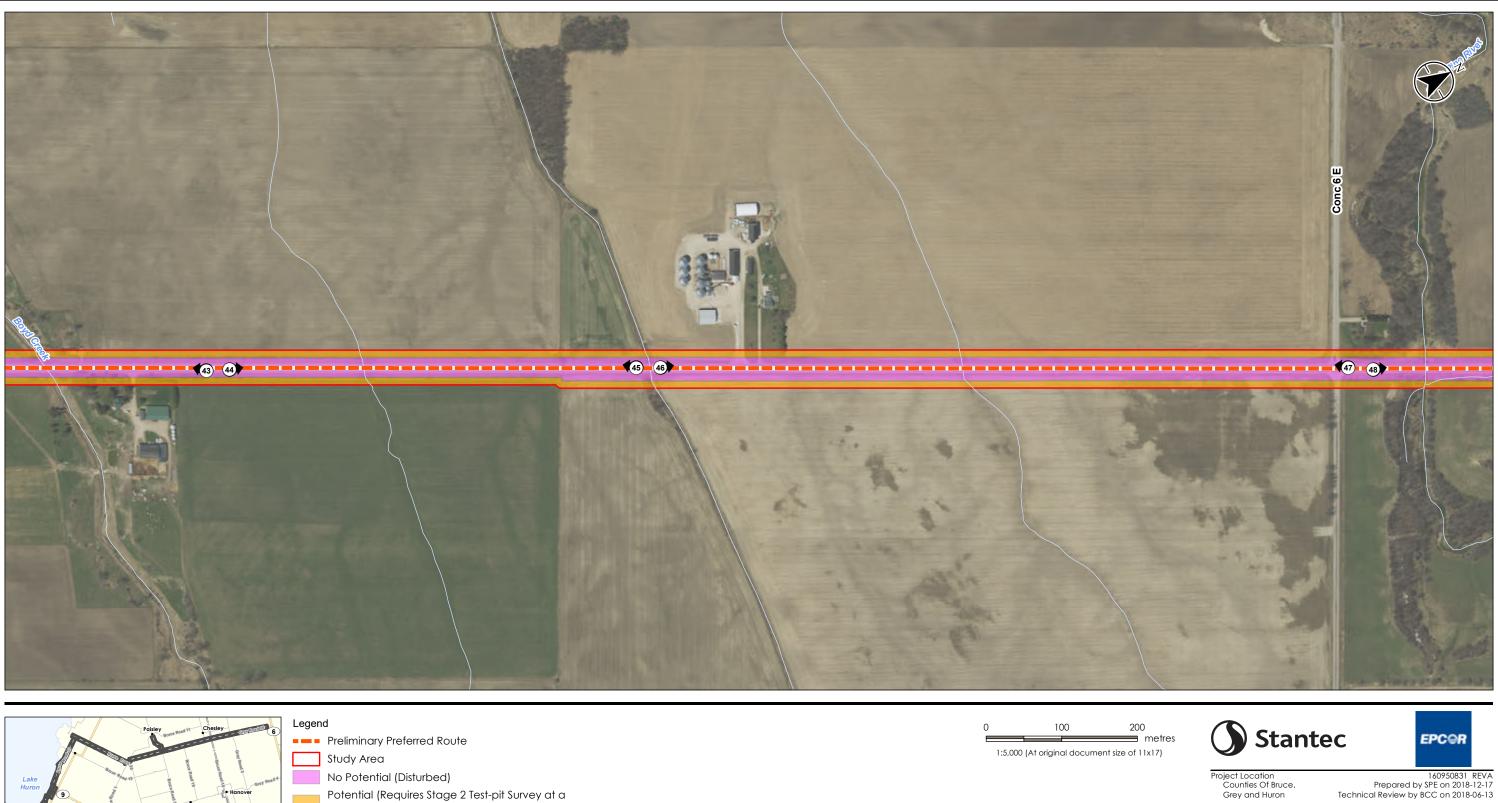
EPCOR

Project Location Counties Of Bruce, Grey and Huron

160950831 REVA Prepared by SPE on 2018-12-17 Technical Review by BCC on 2018-06-13

Client/Project EPCOR UTILITIES INC. NATURAL GAS SERVICE KINCARDINE STAGE 1 ARCHAEOLOGICAL ASSESSMENT Figure No.

5-10







- 5m Interval)
- Major Road
- Minor Road
- Watercourse

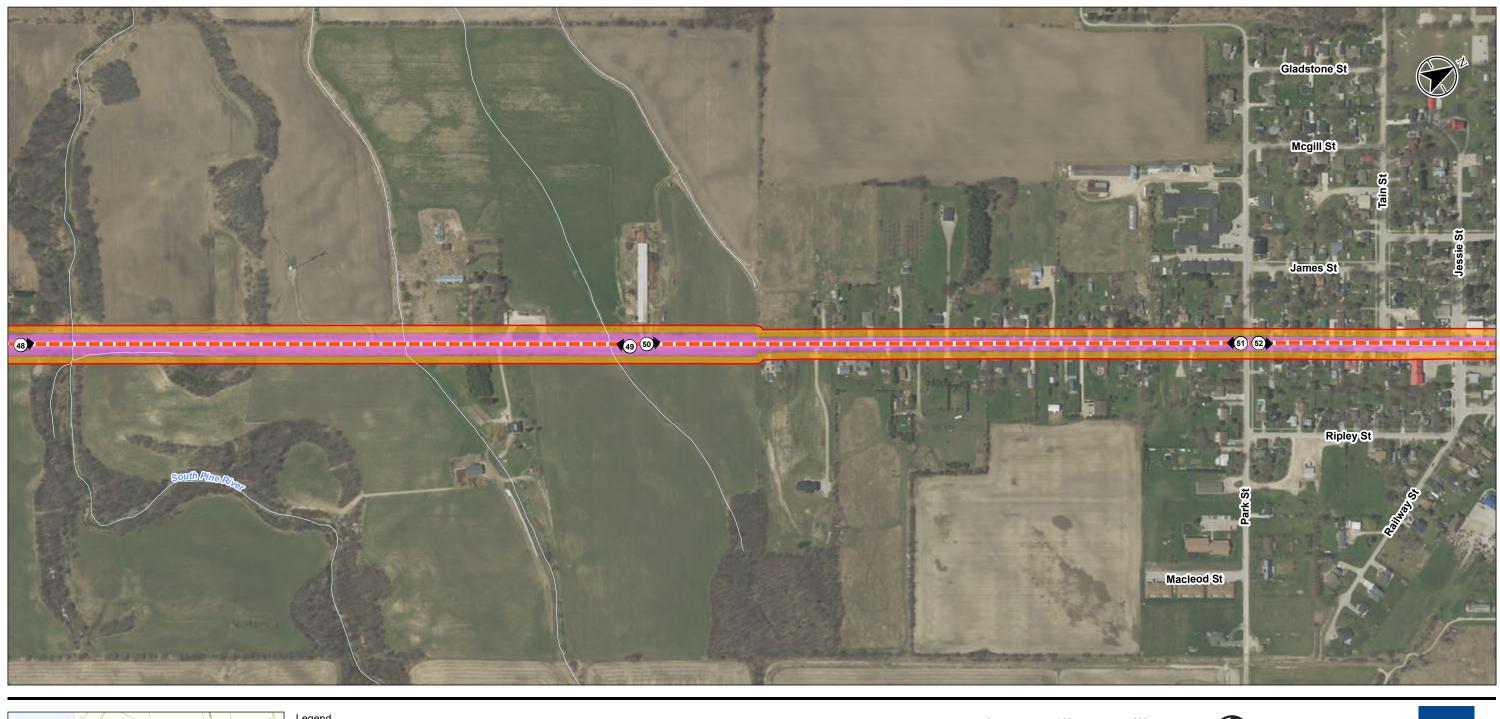
Notes Coordinate System: NAD 1983 UTM Zone 17N
 Base features praduced under license with the Ontario Ministry of Natural Resources and Forestry @ Queen's Printer for Ontario, 2018.
 Orthoimagery @ MNRF, 2015. Imagery Date, 2015.

laimer: Stantec assumes no responsibility for data supplied in electronic format. The recipient accepts full responsibility for verifying the accuracy and completeness of the data. The recipient releases Stantec, its officers, employees, consultants and agents, from any and all claims arising in any way from the content or provision of the data.

Filed: 2019-05-01, EB-2018-0263, OEB 15, Attachment 1, Page 11 of 78

Client/Project EPCOR UTILITIES INC. NATURAL GAS SERVICE KINCARDINE STAGE 1 ARCHAEOLOGICAL ASSESSMENT Figure No.

5-11 Title





- Preliminary Preferred Route
- Study Area
- No Potential (Disturbed)
- Potential (Requires Stage 2 Test-pit Survey at a
- 5m Interval)
- Major Road
- Minor Road
- Watercourse

0 100

1:5,000 (At original document size of 11x17)

Notes Coordinate System: NAD 1983 UTM Zone 17N
 Base features praduced under license with the Ontario Ministry of Natural Resources and Forestry @ Queen's Printer for Ontario, 2018.
 Orthoimagery @ MNRF, 2015. Imagery Date, 2015.

laimer: Stantec assumes no responsibility for data supplied in electronic format. The recipient accepts full responsibility for verifying the accuracy and completeness of the data. The recipient releases Stantec, its officers, employees, consultants and agents, from any and all claims arising in any way from the content or provision of the data.

Filed: 2019-05-01, EB-2018-0263, OEB 15, Attachment 1, Page 12 of 78

200 metres



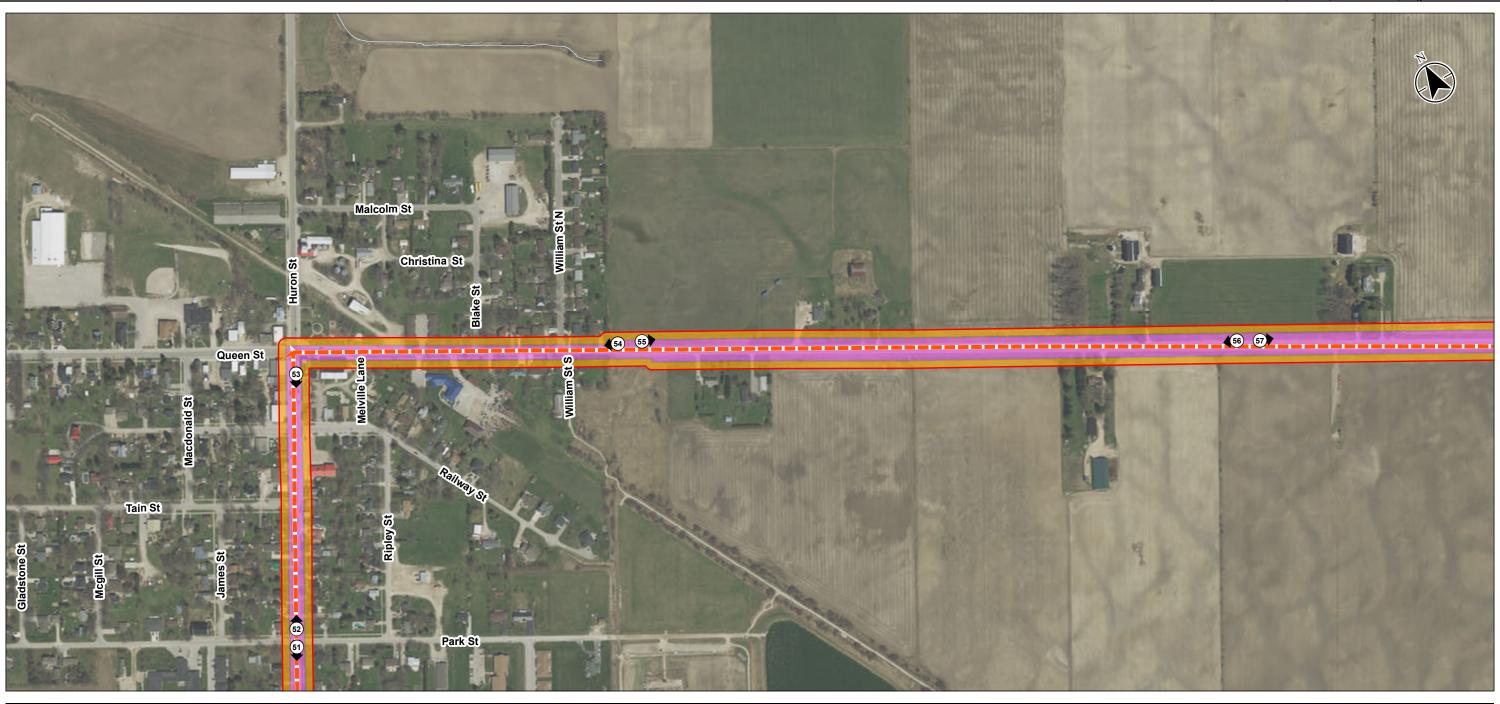


Project Location Counties Of Bruce, Grey and Huron

160950831 REVA Prepared by SPE on 2018-12-17 Technical Review by BCC on 2018-06-13

Client/Project EPCOR UTILITIES INC. NATURAL GAS SERVICE KINCARDINE STAGE 1 ARCHAEOLOGICAL ASSESSMENT Figure No.

5-12



- Preliminary Preferred Route
- Study Area
- No Potential (Disturbed)
- Potential (Requires Stage 2 Test-pit Survey at a
- 5m Interval)
- Major Road
- Minor Road
- Watercourse

Notes Coordinate System: NAD 1983 UTM Zone 17N
 Base features praduced under license with the Ontario Ministry of Natural Resources and Forestry @ Queen's Printer for Ontario, 2018.
 Orthoimagery @ MNRF, 2015. Imagery Date, 2015. 0 100

1:5,000 (At original document size of 11x17)

Filed: 2019-05-01, EB-2018-0263, OEB 15, Attachment 1, Page 13 of 78

200 metres





Project Location Counties Of Bruce, Grey and Huron

160950831 REVA Prepared by SPE on 2018-12-17 Technical Review by BCC on 2018-06-13

Client/Project EPCOR UTILITIES INC. NATURAL GAS SERVICE KINCARDINE STAGE 1 ARCHAEOLOGICAL ASSESSMENT Figure No.

5-13



- Preliminary Preferred Route
- Study Area
- No Potential (Disturbed)
- Potential (Requires Stage 2 Test-pit Survey at a
- 5m Interval)
- Major Road
- Minor Road
- Watercourse

 Notes

 1. Coordinate System: NAD 1983 UTM Zone 17N

 2. Base features produced under license with the Ontario Ministry of Natural Resources and Forestry © Queen's Printer for Ontario, 2018.

 3. Orthoimagery © MNRF, 2015. Imagery Date, 2015.

0 100

1:5,000 (At original document size of 11x17)

claimer: Stantec assumes no responsibility for data supplied in electronic format. The recipient accepts full responsibility for verifying the accuracy and completeness of the data. The recipient releases Stantec, its officers, employees, consultants and agents, from any and all claims arising in any way from the content or provision of the data.

Filed: 2019-05-01, EB-2018-0263, OEB 15, Attachment 1, Page 14 of 78

200 metres e of 11x17)





Project Location Counties Of Bruce, Grey and Huron 160950831 REVA Prepared by SPE on 2018-12-17 Technical Review by BCC on 2018-06-13

Client/Project EPCOR UTILITIES INC. NATURAL GAS SERVICE KINCARDINE STAGE 1 ARCHAEOLOGICAL ASSESSMENT Figure No.

5-14 Title



- Preliminary Preferred Route
- Study Area
- No Potential (Disturbed)
- Potential (Requires Stage 2 Test-pit Survey at a
- 5m Interval)
- Minor Road
- Watercourse
- Waterbody

0 100 200 🔲 metres 1:5,000 (At original document size of 11x17)

Notes Coordinate System: NAD 1983 UTM Zone 17N
 Bose features produced under license with the Ontario Ministry of Natural Resources and Forestry © Queen's Printer for Ontario, 2018.
 Orthoimagery © MNRF, 2015. Imagery Date, 2015.

sclaimer: Stantec assumes no responsibility for data supplied in electronic format. The recipient accepts full responsibility for verifying the accuracy and completeness of the data. The recipient releases Stantec, its officers, employees, consultants and agents, from any and all claims arising in any way from the content or provision of the data.

Filed: 2019-05-01, EB-2018-0263, OEB 15, Attachment 1, Page 15 of 78



EPCOR

Project Location Counties Of Bruce, Grey and Huron

160950831 REVA Prepared by SPE on 2018-12-17 Technical Review by BCC on 2018-06-13

Client/Project EPCOR UTILITIES INC. NATURAL GAS SERVICE KINCARDINE STAGE 1 ARCHAEOLOGICAL ASSESSMENT Figure No.

5-15



- Study Area
- No Potential (Disturbed)
- Potential (Requires Stage 2 Test-pit Survey at a
- 5m Interval)
- Minor Road
- Watercourse

Notes Coordinate System: NAD 1983 UTM Zone 17N
 Bose features produced under license with the Ontario Ministry of Natural Resources and Forestry @ Queen's Printer for Ontario, 2018.
 Orthoimagery @ MNRF, 2015. Imagery Date, 2015.

isclaimer: Stantec assumes no responsibility for data supplied in electronic format. The recipient accepts full responsibility for verifying the accuracy and completeness of the data. The recipient releases Stantec, its officers, employees, consultants and agents, from any and all claims arising in any way from the content or provision of the data.

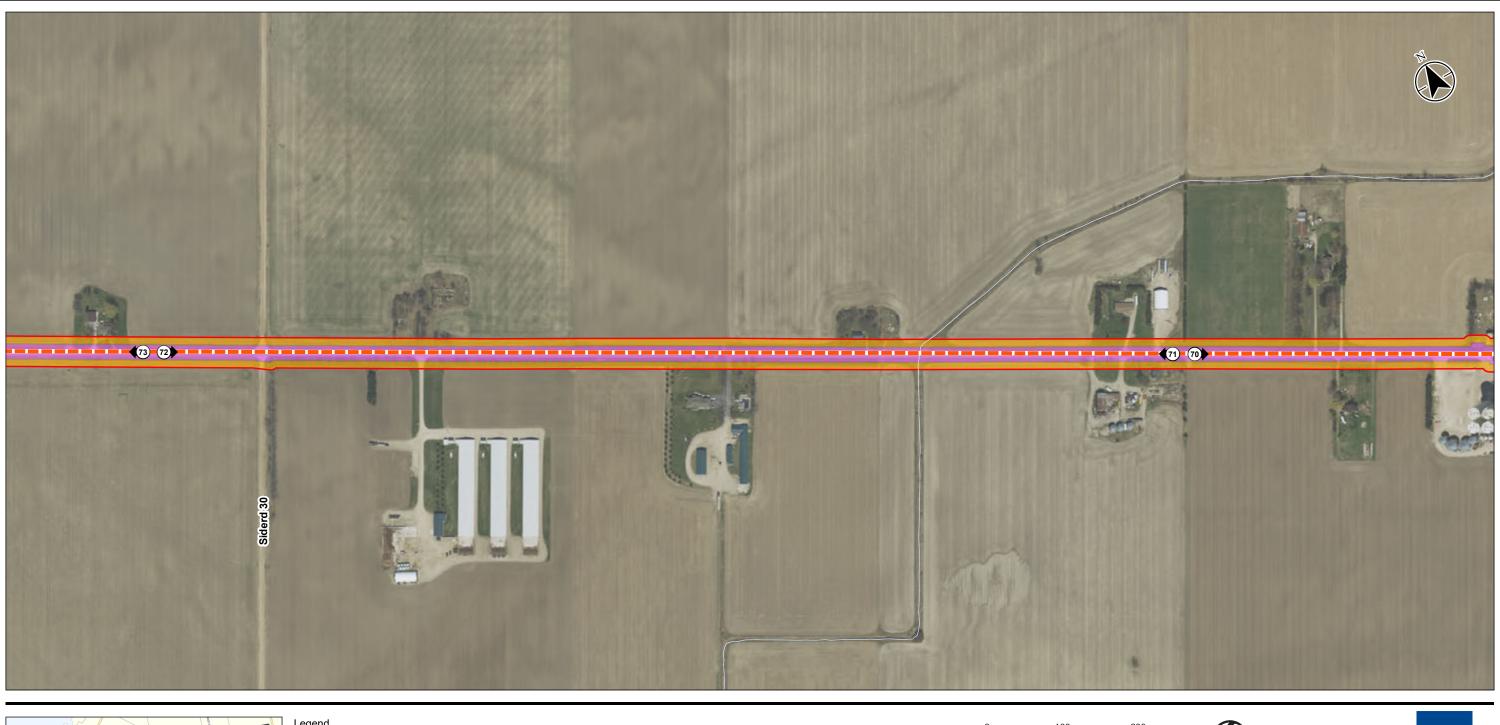
Filed: 2019-05-01, EB-2018-0263, OEB 15, Attachment 1, Page 16 of 78

Project Location Counties Of Bruce, Grey and Huron

160950831 REVA Prepared by SPE on 2018-12-17 Technical Review by BCC on 2018-06-13

Client/Project EPCOR UTILITIES INC. NATURAL GAS SERVICE KINCARDINE STAGE 1 ARCHAEOLOGICAL ASSESSMENT Figure No.

5-16





- Preliminary Preferred Route
- Study Area
- No Potential (Disturbed)
- Potential (Requires Stage 2 Test-pit Survey at a
- 5m Interval)
- Minor Road
- Watercourse

100 0 _

1:5,000 (At original document size of 11x17)

Notes Coordinate System: NAD 1983 UTM Zone 17N
 Bose features produced under license with the Ontario Ministry of Natural Resources and Forestry @ Queen's Printer for Ontario, 2018.
 Orthoimagery @ MNRF, 2015. Imagery Date, 2015.

isclaimer; Stantec assumes no responsibility for data supplied in electronic format. The recipient accepts full responsibility for verifying the accuracy and completeness of the data. The recipient releases Stantec, its officers, employees, consultants and agents, from any and all claims arising in any way from the content or provision of the data.

Filed: 2019-05-01, EB-2018-0263, OEB 15, Attachment 1, Page 17 of 78

200 metres



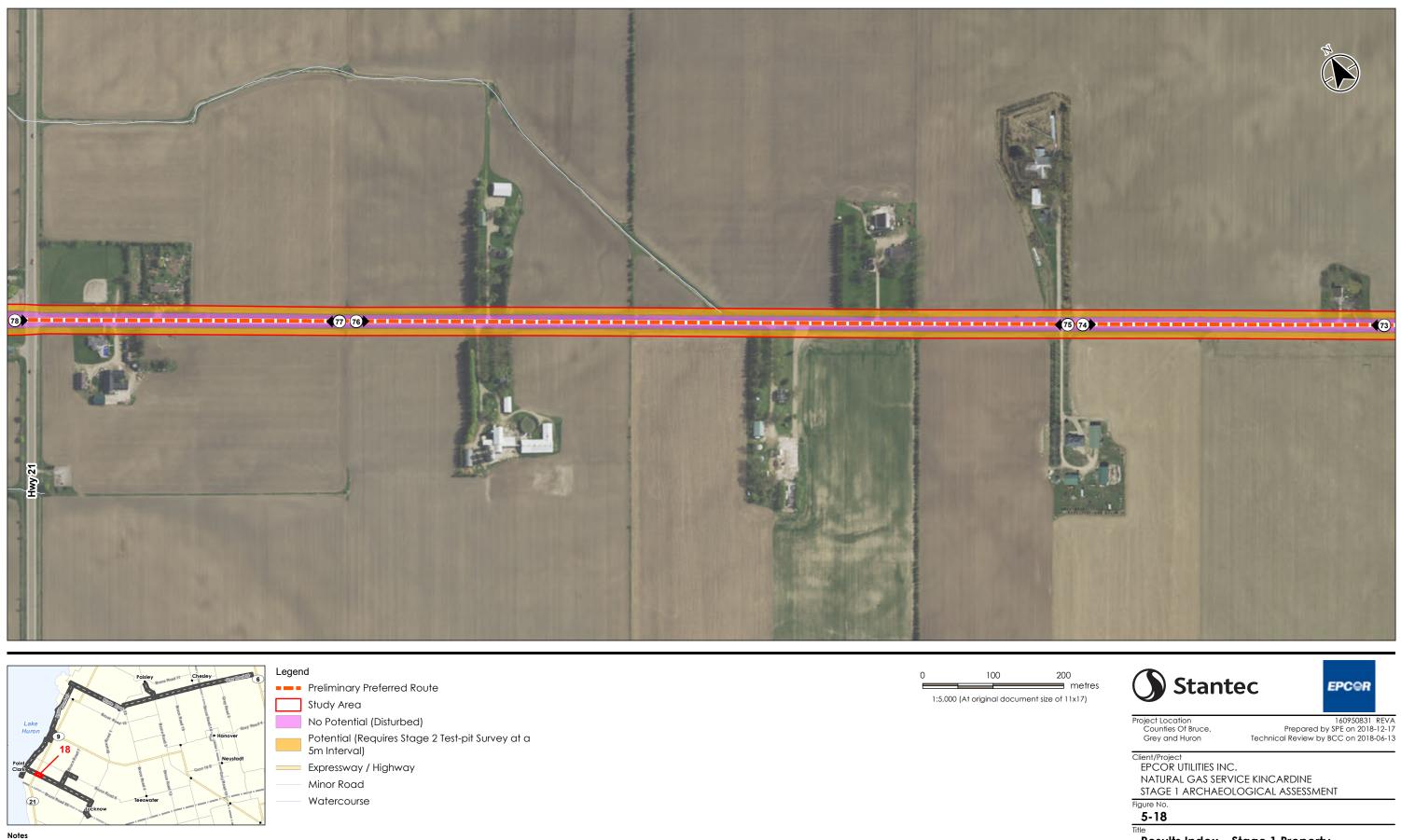
EPCOR

Project Location Counties Of Bruce, Grey and Huron

160950831 REVA Prepared by SPE on 2018-12-17 Technical Review by BCC on 2018-06-13

Client/Project EPCOR UTILITIES INC. NATURAL GAS SERVICE KINCARDINE STAGE 1 ARCHAEOLOGICAL ASSESSMENT Figure No.

5-17



Coordinate System: NAD 1983 UTM Zone 17N
 Bose features produced under license with the Ontario Ministry of Natural Resources and Forestry @ Queen's Printer for Ontario, 2018.
 Orthoimagery @ MNRF, 2015. Imagery Date, 2015.

laimer: Stantec assumes no responsibility for data supplied in electronic format. The recipient accepts full responsibility for verifying the accuracy and completeness of the data. The recipient releases Stantec, its officers, employees, consultants and agents, from any and all claims arising in any way from the content or provision of the data.

Filed: 2019-05-01, EB-2018-0263, OEB 15, Attachment 1, Page 18 of 78





- Preliminary Preferred Route
- Study Area
- No Potential (Disturbed)
- Potential (Requires Stage 2 Test-pit Survey at a 5m Interval)
- Expressway / Highway
- Minor Road
- Watercourse

0 100

1:5,000 (At original document size of 11x17)

Notes Coordinate System: NAD 1983 UTM Zone 17N
 Bose features produced under license with the Ontario Ministry of Natural Resources and Forestry © Queen's Printer for Ontario, 2018.
 Orthoimagery © MNRF, 2015. Imagery Date, 2015.

laimer: Stantec assumes no responsibility for data supplied in electronic format. The recipient accepts full responsibility for verifying the accuracy and completeness of the data. The recipient releases Stantec, its officers, employees, consultants and agents, from any and all claims arising in any way from the content or provision of the data.

Filed: 2019-05-01, EB-2018-0263, OEB 15, Attachment 1, Page 19 of 78

🔲 metres



EPCOR

Project Location Counties Of Bruce, Grey and Huron

160950831 REVA Prepared by SPE on 2018-12-17 Technical Review by BCC on 2018-06-13

Client/Project EPCOR UTILITIES INC. NATURAL GAS SERVICE KINCARDINE STAGE 1 ARCHAEOLOGICAL ASSESSMENT Figure No.

5-19



- Preliminary Preferred Route
- Study Area
- Deep Potential on account of Sand Dunes (Requires Stage 2 deep-testing)
- No Potential (Disturbed)
- Potential (Requires Stage 2 Test-pit Survey at a
- 5m Interval)
- Minor Road
- Watercourse
- Waterbody

Notes Coordinate System: NAD 1983 UTM Zone 17N
 Bose features produced under license with the Ontario Ministry of Natural Resources and Forestry © Queen's Printer for Ontario, 2018.
 Orthoimagery © MNRF, 2015. Imagery Date, 2015.

claimer: Stantec assumes no responsibility for data supplied in electronic format. The recipient accepts full responsibility for verifying the accuracy and completeness of the data. The recipient releases Stantec, its officers, employees, consultants and agents, from any and all claims arising in any way from the content or provision of the data.

Filed: 2019-05-01, EB-2018-0263, OEB 15, Attachment 1, Page 20 of 78

200 💻 metres 1:5,000 (At original document size of 11x17)

100

0



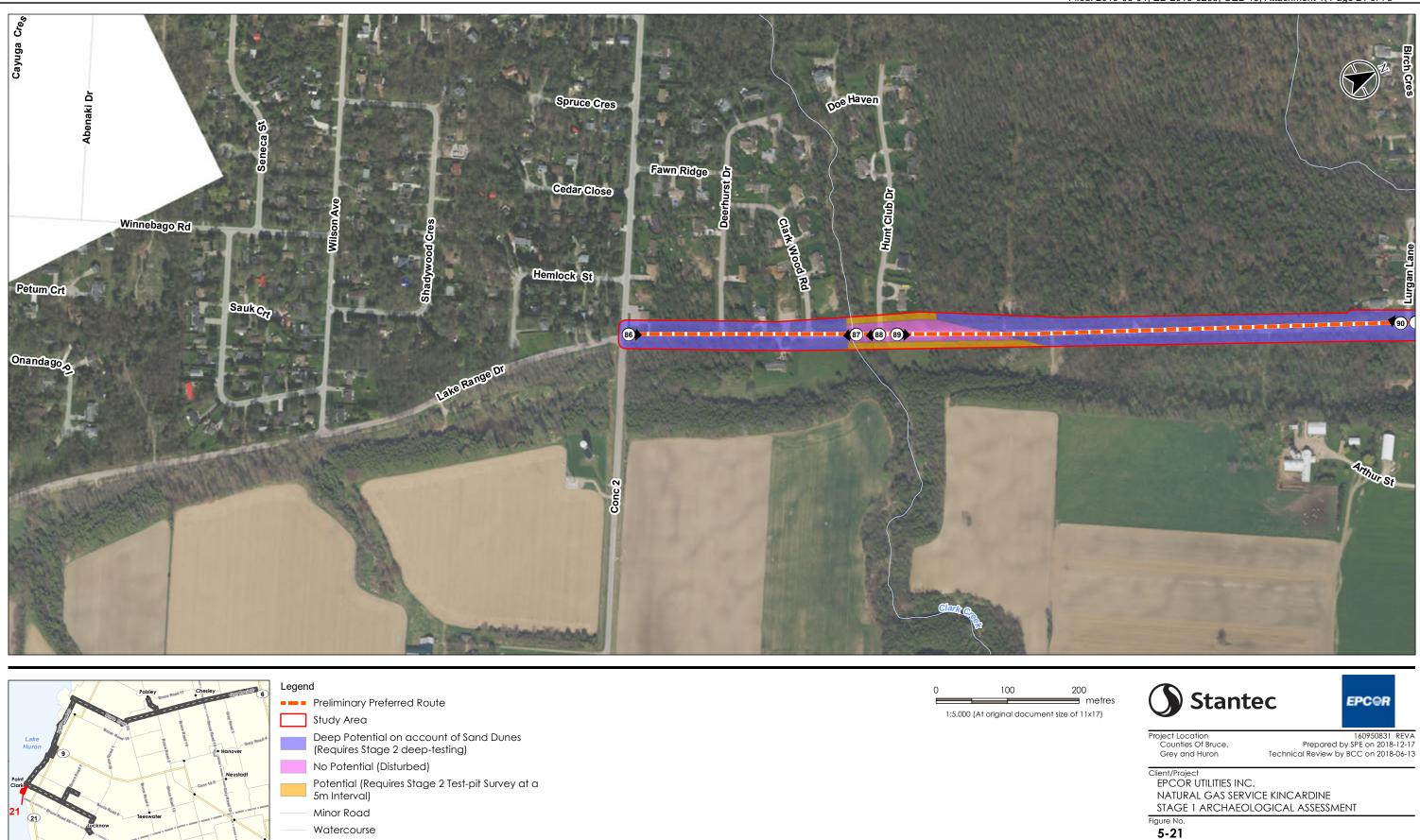


Project Location Counties Of Bruce, Grey and Huron

160950831 REVA Prepared by SPE on 2018-12-17 Technical Review by BCC on 2018-06-13

Client/Project EPCOR UTILITIES INC. NATURAL GAS SERVICE KINCARDINE STAGE 1 ARCHAEOLOGICAL ASSESSMENT Figure No.

5-20 Title

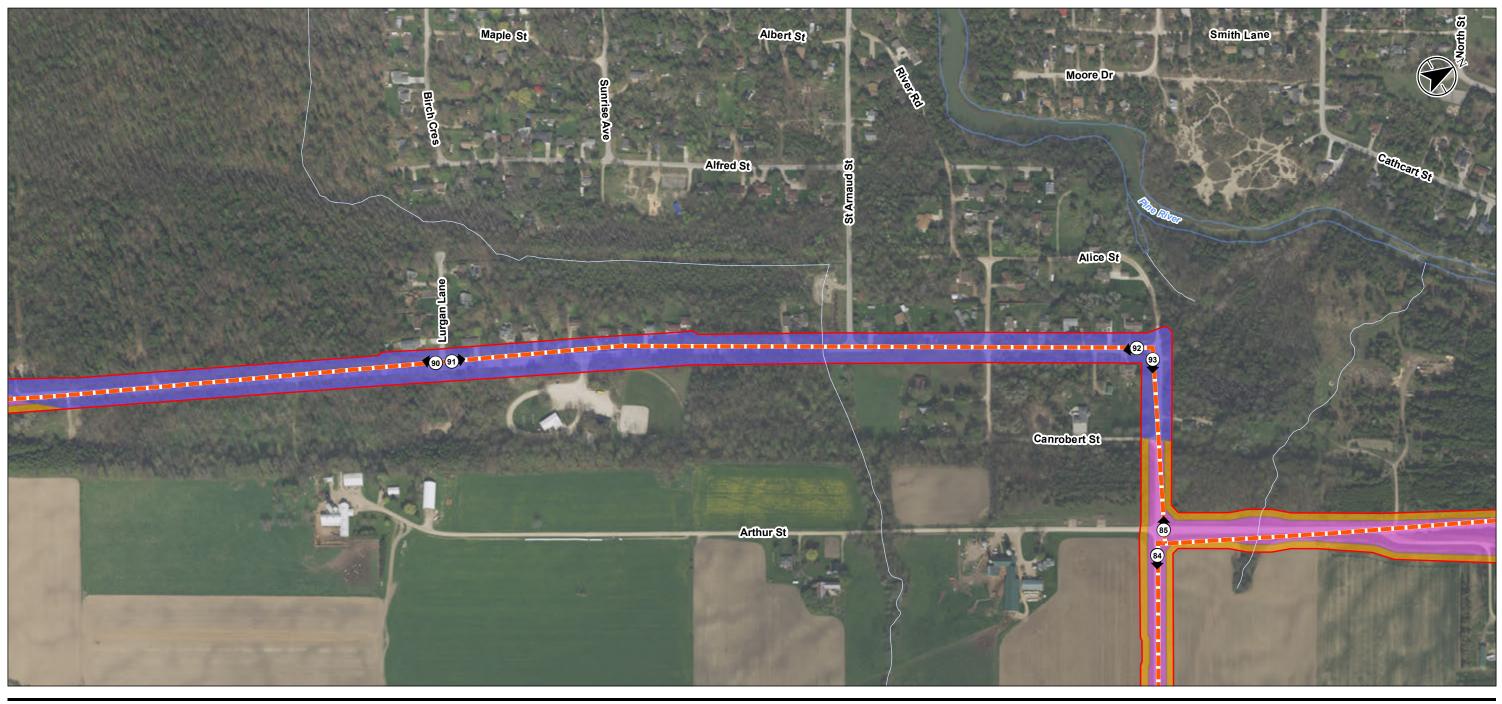


Notes

Coordinate System: NAD 1983 UTM Zone 17N
 Base features praduced under license with the Ontario Ministry of Natural Resources and Forestry @ Queen's Printer for Ontario, 2018.
 Orthoimagery @ MNRF, 2015. Imagery Date, 2015.

mes no responsibility for data supplied in electronic format. The recipient accepts full responsibility for verifying the accuracy and completeness of the data. The recipient releases Stantec, its officers, employees, consultants and agents, from any and all claims arising in any way from the content or provision of the data. aimer: Stantec as

Filed: 2019-05-01, EB-2018-0263, OEB 15, Attachment 1, Page 21 of 78





- Preliminary Preferred Route
- Study Area
- Deep Potential on account of Sand Dunes (Requires Stage 2 deep-testing)
- No Potential (Disturbed)
- Potential (Requires Stage 2 Test-pit Survey at a
- 5m Interval)
- Minor Road
- Watercourse Waterbody

Coordinate System: NAD 1983 UTM Zone 17N Bose features produced under license with the Ontario Ministry of Natural Resources and Forestry © Queen's Printer for Ontario, 2018. Orthoimagery © MNRF, 2015. Imagery Date, 2015.

aimer: Stantec assumes no responsibility for data supplied in electronic format. The recipient accepts full responsibility for verifying the accuracy and completeness of the data. The recipient releases Stantec, its officers, employees, consultants and agents, from any and all claims arising in any way from the content or provision of the data.

Filed: 2019-05-01, EB-2018-0263, OEB 15, Attachment 1, Page 22 of 78

200 🔳 metres 1:5,000 (At original document size of 11x17)

100

0

_



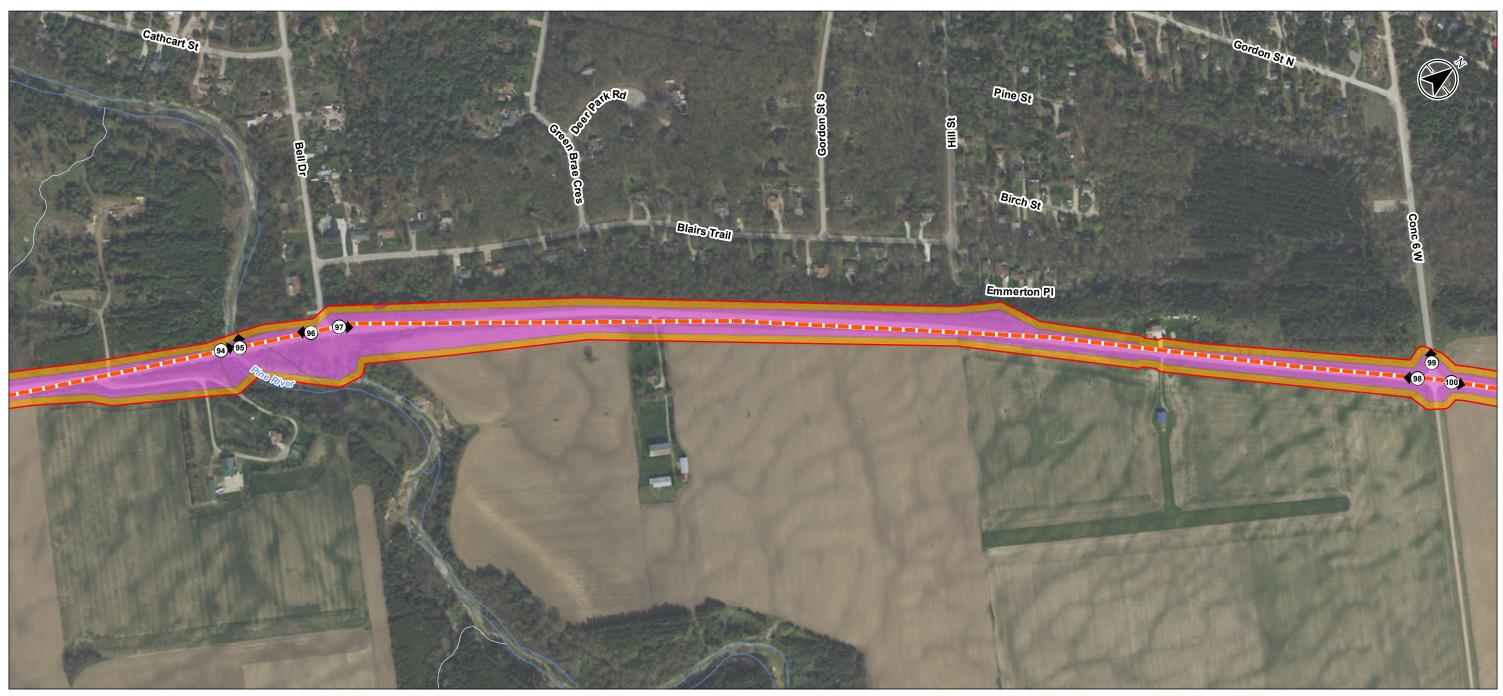


Project Location Counties Of Bruce, Grey and Huron

160950831 REVA Prepared by SPE on 2018-12-17 Technical Review by BCC on 2018-06-13

Client/Project EPCOR UTILITIES INC. NATURAL GAS SERVICE KINCARDINE STAGE 1 ARCHAEOLOGICAL ASSESSMENT Figure No.

5-22 Title





- Preliminary Preferred Route
- Study Area
- Potential for near-surface capped topsoil (Requires Stage 2 Test-pit survey at a 5m interval within ROW)
- No Potential (Disturbed)
- Potential (Requires Stage 2 Test-pit Survey at a
- 5m Interval)
- Minor Road
- Watercourse
- Waterbody

laimer: Stantec assumes no responsibility for data supplied in electronic format. The recipient accepts full responsibility for verifying the accuracy and completeness of the data. The recipient releases Stantec, its officers, employees, consultants and agents, from any and all claims arising in any way from the content or provision of the data.

Filed: 2019-05-01, EB-2018-0263, OEB 15, Attachment 1, Page 23 of 78

200 🔳 metres 1:5,000 (At original document size of 11x17)

100

0





Project Location Counties Of Bruce, Grey and Huron

160950831 REVA Prepared by SPE on 2018-12-17 Technical Review by BCC on 2018-06-13

Client/Project EPCOR UTILITIES INC. NATURAL GAS SERVICE KINCARDINE STAGE 1 ARCHAEOLOGICAL ASSESSMENT Figure No.

5-23 Title



Lake Huron

Legend

- Preliminary Preferred Route
- Study Area
- No Potential (Disturbed)
- Potential (Requires Stage 2 Test-pit Survey at a
- 5m Interval)
- Minor Road
- Watercourse
- Waterbody

0 100

1:5,000 (At original document size of 11x17)

Notes 1. Coordinate System: NAD 1983 UTM Zone 17N 2. Base features produced under license with the Ontario Ministry of Natural Resources and Forestry © Queen's Printer for Ontario, 2018. 3. Orthoimagery © MNRF, 2015. Imagery Date, 2015.

Disclaimer: Stantec assumes no responsibility for data supplied in electronic format. The recipient accepts full responsibility for verifying the accuracy and completeness of the data. The recipient releases Stantec, its officers, employees, consultants and agents, from any and all claims arising in any way from the content or provision of the data.

Filed: 2019-05-01, EB-2018-0263, OEB 15, Attachment 1, Page 24 of 78

200 metres of 11x17)





Project Location Counties Of Bruce, Grey and Huron 160950831 REVA Prepared by SPE on 2018-12-17 Technical Review by BCC on 2018-06-13

Client/Project EPCOR UTILITIES INC. NATURAL GAS SERVICE KINCARDINE STAGE 1 ARCHAEOLOGICAL ASSESSMENT Figure No.

5-24





- Potential (Requires Stage 2 Test-pit Survey at a

0 100

1:5,000 (At original document size of 11x17)

Coordinate System: NAD 1983 UTM Zone 17N
 Base features praduced under license with the Ontario Ministry of Natural Resources and Forestry @ Queen's Printer for Ontario, 2018.
 Orthoimagery @ MNRF, 2015. Imagery Date, 2015.

laimer: Stantec assumes no responsibility for data supplied in electronic format. The recipient accepts full responsibility for verifying the accuracy and completeness of the data. The recipient releases Stantec, its officers, employees, consultants and agents, from any and all claims arising in any way from the content or provision of the data.

Filed: 2019-05-01, EB-2018-0263, OEB 15, Attachment 1, Page 25 of 78

200 🔳 metres



EPCOR

Project Location Counties Of Bruce, Grey and Huron

160950831 REVA Prepared by SPE on 2018-12-17 Technical Review by BCC on 2018-06-13

Client/Project EPCOR UTILITIES INC. NATURAL GAS SERVICE KINCARDINE STAGE 1 ARCHAEOLOGICAL ASSESSMENT Figure No.

5-25



- Preliminary Preferred Route
- Study Area
- No Potential (Disturbed)
- Potential (Requires Stage 2 Test-pit Survey at a
- 5m Interval)
- Major Road
- Minor Road
- Watercourse
- Waterbody

0 100

1:5,000 (At original document size of 11x17)

Notes 1. Coardinate System: NAD 1983 UTM Zane 17N 2. Base features produced under license with the Ontario Ministry of Natural Resources and Forestry © Queen's Printer for Ontario, 2018. 3. Orthoimagery © MNRF, 2015. Imagery Date, 2015.

Disclaimer: Stantec assumes no responsibility for data supplied in electronic format. The recipient accepts full responsibility for verifying the accuracy and completeness of the data.

Filed: 2019-05-01, EB-2018-0263, OEB 15, Attachment 1, Page 26 of 78

200 metres e of 11x17)





Project Location Counties Of Bruce, Grey and Huron 160950831 REVA Prepared by SPE on 2018-12-17 Technical Review by BCC on 2018-06-13

Client/Project EPCOR UTILITIES INC. NATURAL GAS SERVICE KINCARDINE STAGE 1 ARCHAEOLOGICAL ASSESSMENT Figure No.

5-26



Paistey Chestey Lake Huron 27 Point Clast 21 Q1 Lucknow

Legend

- Preliminary Preferred Route
- Study Area
- No Potential (Disturbed)
- Potential (Requires Stage 2 Test-pit Survey at a
- 5m Interval)
- Minor Road
- Watercourse

0 100

1:5,000 (At original document size of 11x17)

 Notes

 1. Coordinate System: NAD 1983 UTM Zone 17N

 2. Base features produced under license with the Ontario Ministry of Natural Resources and Forestry @ Queen's Printer for Ontario, 2018.

 3. Orthoimagery @ MNRF, 2015. Imagery Date, 2015.

sclaimer; Stantec assumes no responsibility for data supplied in electronic format. The recipient accepts full responsibility for verifying the accuracy and completeness of the data. The recipient releases Stantec, its officers, employees, consultants and agents, from any and all claims arising in any way from the content or provision of the data.

Filed: 2019-05-01, EB-2018-0263, OEB 15, Attachment 1, Page 27 of 78

200 metres of 11x17)

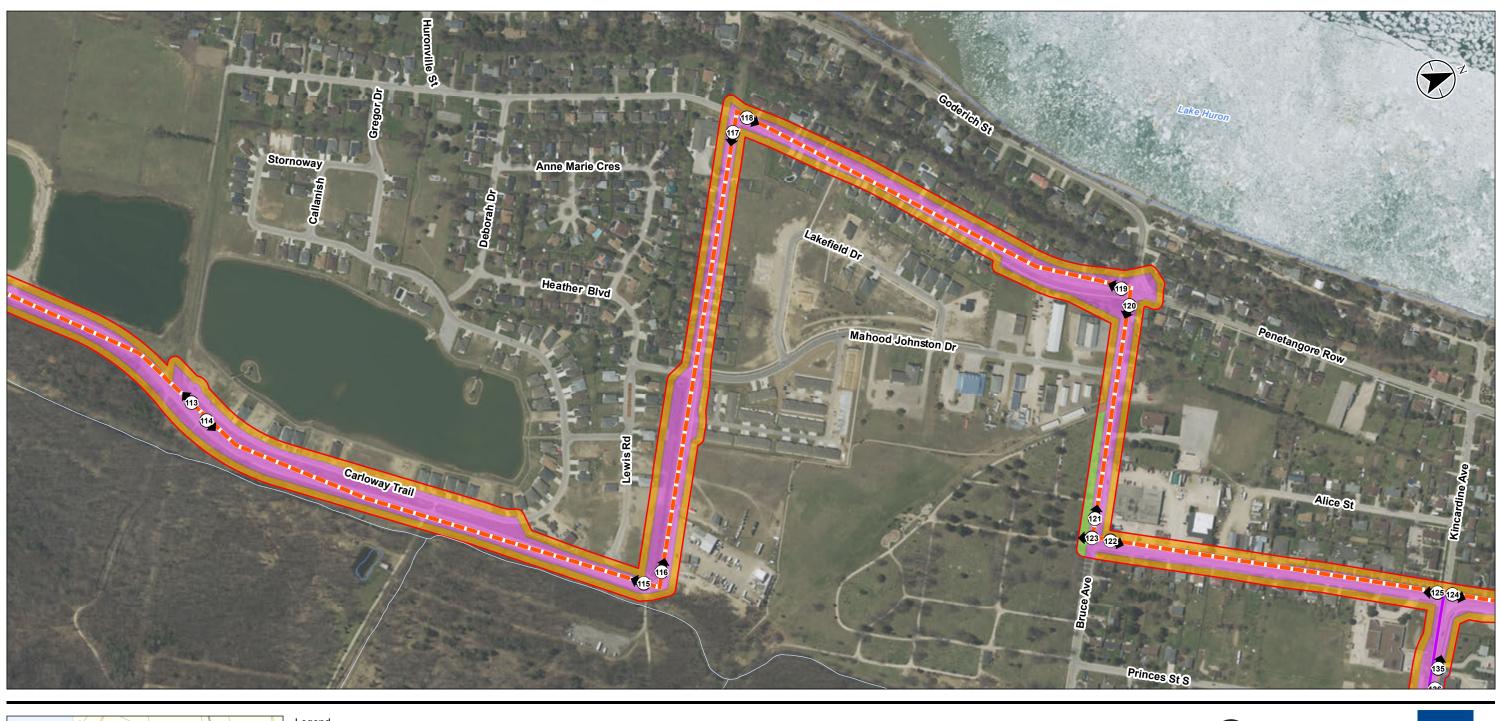


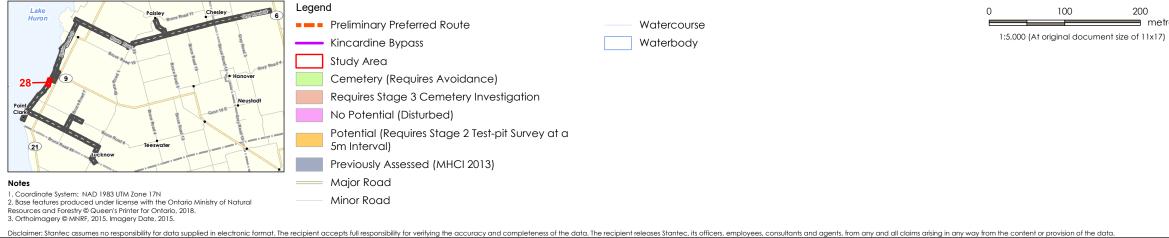
EPCOR

Project Location Counties Of Bruce, Grey and Huron 160950831 REVA Prepared by SPE on 2018-12-17 Technical Review by BCC on 2018-06-13

Client/Project EPCOR UTILITIES INC. NATURAL GAS SERVICE KINCARDINE STAGE 1 ARCHAEOLOGICAL ASSESSMENT Figure No.

5-27





Filed: 2019-05-01, EB-2018-0263, OEB 15, Attachment 1, Page 28 of 78

200 🔳 metres



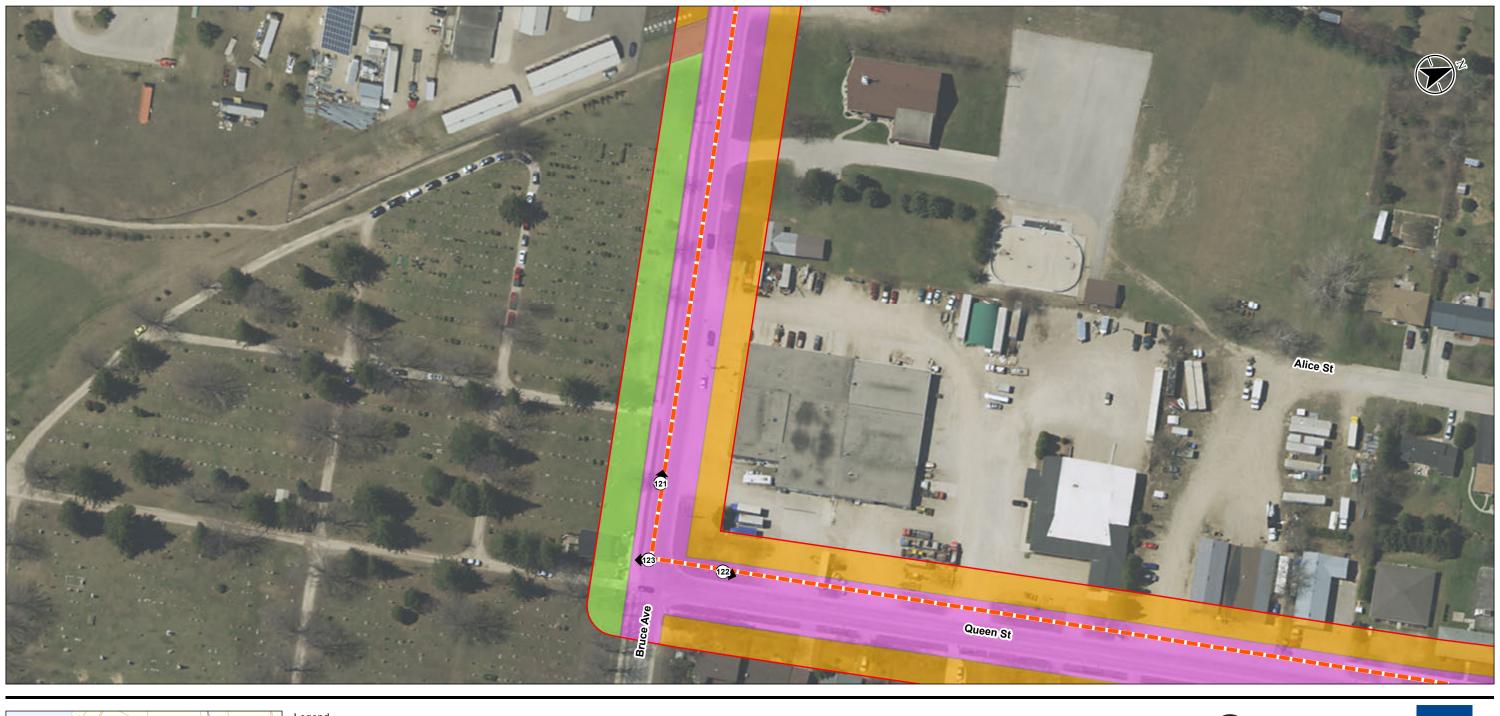
EPCOR

Project Location Counties Of Bruce, Grey and Huron

160950831 REVA Prepared by SPE on 2018-12-17 Technical Review by BCC on 2018-06-13

Client/Project EPCOR UTILITIES INC. NATURAL GAS SERVICE KINCARDINE STAGE 1 ARCHAEOLOGICAL ASSESSMENT Figure No.

5-28





- Preliminary Preferred Route
- Study Area
- Cemetery (Requires Avoidance)
- Requires Stage 3 Cemetery Investigation
- No Potential (Disturbed)
- Potential (Requires Stage 2 Test-pit Survey at a 5m Interval)
- Minor Road

0 25

1:1,250 (At original document size of 11x17)

Notes Coordinate System: NAD 1983 UTM Zone 17N
 Base features praduced under license with the Ontario Ministry of Natural Resources and Forestry @ Queen's Printer for Ontario, 2018.
 Orthoimagery @ MNRF, 2015. Imagery Date, 2015.

aimer: Stantec assumes no responsibility for data supplied in electronic format. The recipient accepts full responsibility for verifying the accuracy and completeness of the data. The recipient releases Stantec, its officers, employees, consultants and agents, from any and all claims arising in any way from the content or provision of the data.

Filed: 2019-05-01, EB-2018-0263, OEB 15, Attachment 1, Page 29 of 78

50 🔳 metres



EPCOR

Project Location Counties Of Bruce, Grey and Huron

160950831 REVA Prepared by SPE on 2018-12-17 Technical Review by BCC on 2018-06-13

Client/Project EPCOR UTILITIES INC. NATURAL GAS SERVICE KINCARDINE STAGE 1 ARCHAEOLOGICAL ASSESSMENT Figure No.

5-29



 Coordinate System: NAD 1983 UTM Zone 17N
 Base features produced under license with the Ontario Ministry of Natural Resources and Forestry @ Queen's Printer for Ontario, 2018.
 Orthoimagery © MNRF, 2015. Imagery Date, 2015.

Watercourse

aimer: Stantec assumes no responsibility for data supplied in electronic format. The recipient accepts full responsibility for verifying the accuracy and completeness of the data. The recipient releases Stantec, its officers, employees, consultants and agents, from any and all claims arising in any way from the content or provision of the data.

Filed: 2019-05-01, EB-2018-0263, OEB 15, Attachment 1, Page 30 of 78

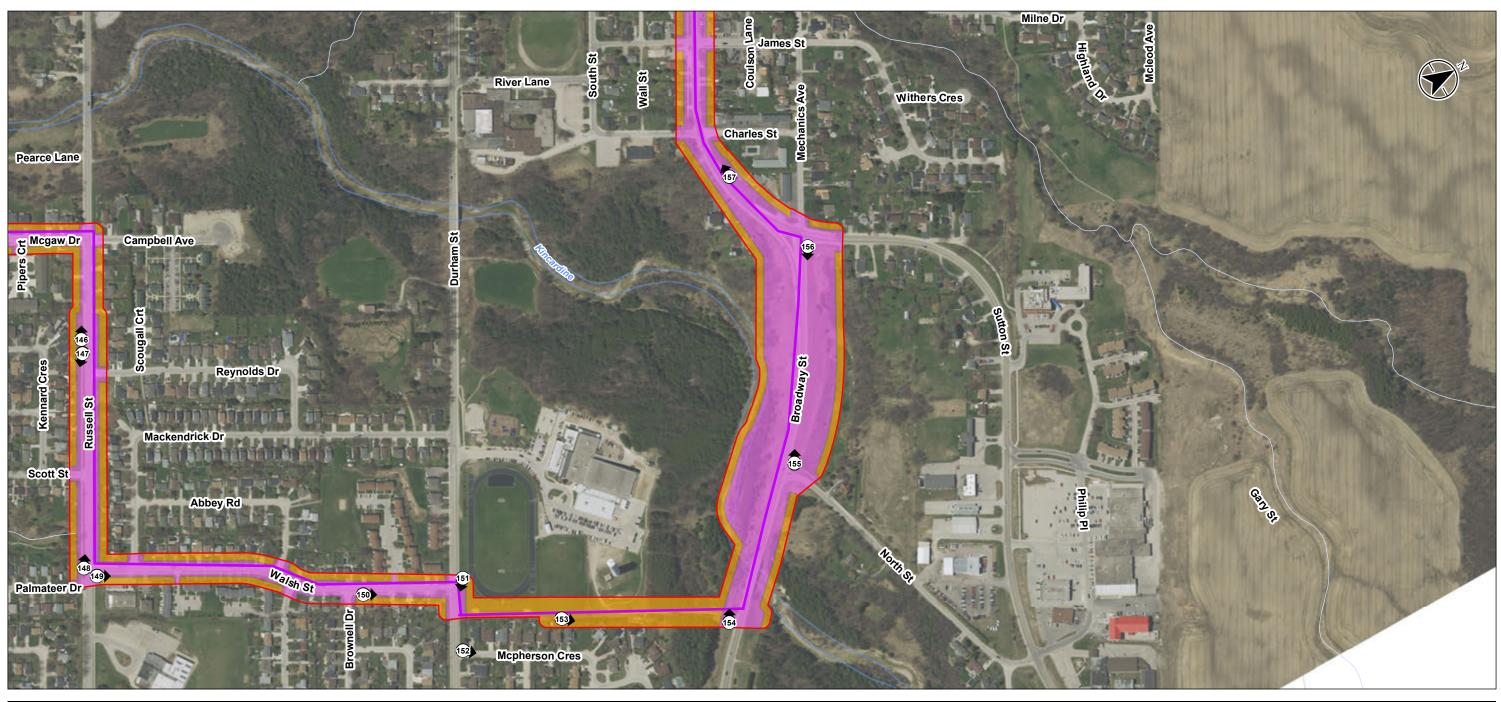
Inspection Results





Coordinate System: NAD 1983 UTM Zone 17N
 Bose features produced under license with the Ontario Ministry of Natural Resources and Forestry © Queen's Printer for Ontario, 2018.
 Orthoimagery © MNRF, 2015. Imagery Date, 2015.

Filed: 2019-05-01, EB-2018-0263, OEB 15, Attachment 1, Page 31 of 78





0 100

1:5,000 (At original document size of 11x17)

Notes 1. Coordinate System: NAD 1983 UTM Zane 17N 2. Base features produced under license with the Ontario Ministry of Natural Resources and Forestry © Queen's Printer for Ontario, 2018. 3. Orthoimagery © MNRF, 2015. Imagery Date, 2015.

sclaimer: Stantec assumes no responsibility for data supplied in electronic format. The recipient accepts full responsibility for verifying the accuracy and completeness of the data. The recipient releases Stantec, its officers, employees, consultants and agents, from any and all claims arising in any way from the content or provision of the data.

Filed: 2019-05-01, EB-2018-0263, OEB 15, Attachment 1, Page 32 of 78

200 metres





Project Location Counties Of Bruce, Grey and Huron 160950831 REVA Prepared by SPE on 2018-12-17 Technical Review by BCC on 2018-06-13

Client/Project EPCOR UTILITIES INC. NATURAL GAS SERVICE KINCARDINE STAGE 1 ARCHAEOLOGICAL ASSESSMENT Figure No.

5-32





- Preliminary Preferred Route
- Kincardine Bypass
- Study Area
- No Potential (Disturbed)
- Potential (Requires Stage 2 Test-pit Survey at a 5m Interval)
- = Major Road
- Minor Road
- Watercourse

0 100

1:5,000 (At original document size of 11x17)

 Coordinate System: NAD 1983 UTM Zone 17N
 Base features produced under license with the Ontario Ministry of Natural Resources and Forestry © Queen's Printer for Ontario, 2018.
 Orthoimagery © MNRF, 2015. Imagery Date, 2015.

Disclaimer: Stantec assumes no responsibility for data supplied in electronic format. The recipient accepts full responsibility for verifying the accuracy and completeness of the data. The recipient releases Stantec, its officers, employees, consultants and agents, from any and all claims arising in any way from the content or provision of the data.

Filed: 2019-05-01, EB-2018-0263, OEB 15, Attachment 1, Page 33 of 78

200 metres of 11x17)

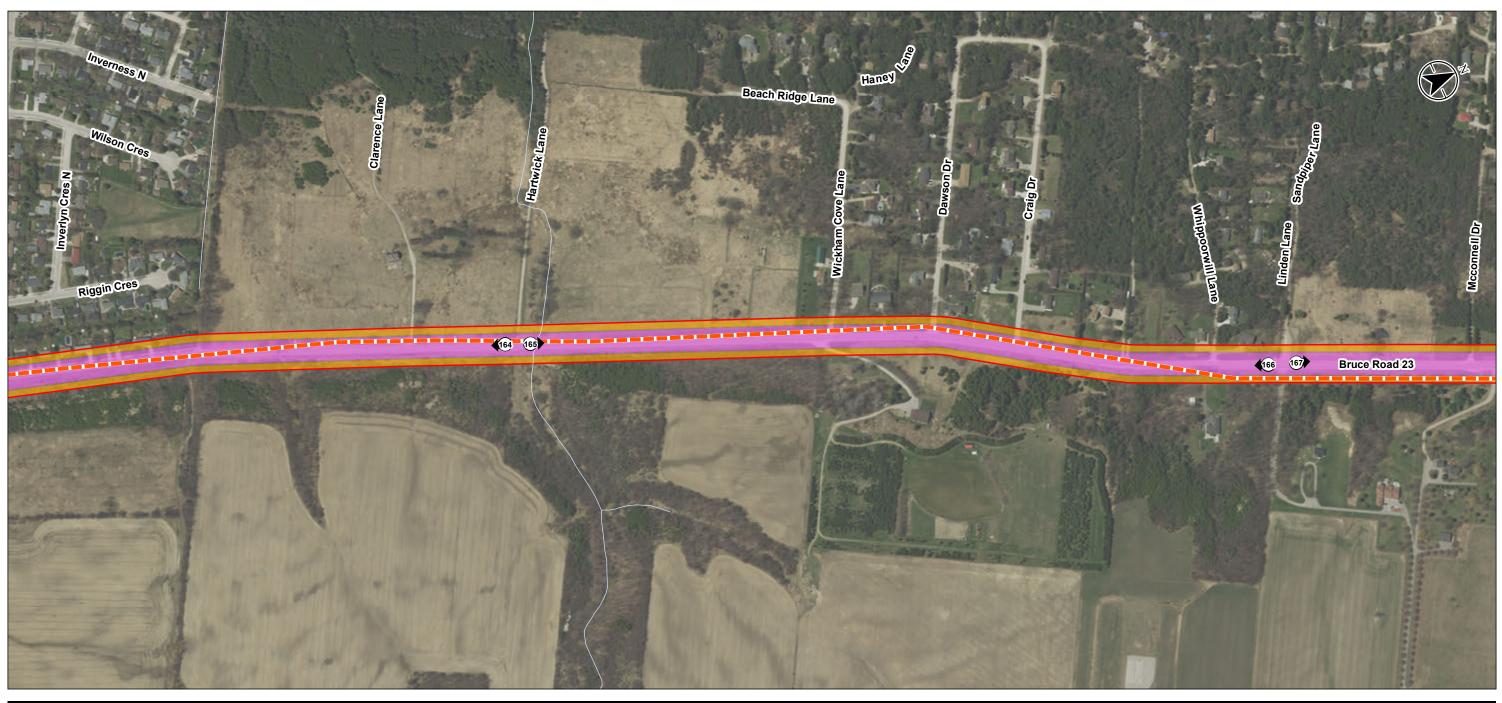


EPCOR

Project Location Counties Of Bruce, Grey and Huron 160950831 REVA Prepared by SPE on 2018-12-17 Technical Review by BCC on 2018-06-13

Client/Project EPCOR UTILITIES INC. NATURAL GAS SERVICE KINCARDINE STAGE 1 ARCHAEOLOGICAL ASSESSMENT Figure No.

5-33





- Preliminary Preferred Route
- Study Area
- No Potential (Disturbed)
- Potential (Requires Stage 2 Test-pit Survey at a
- 5m Interval)
- Major Road
- Minor Road
- Watercourse

0 100

1:5,000 (At original document size of 11x17)

Notes Coordinate System: NAD 1983 UTM Zone 17N
 Base features praduced under license with the Ontario Ministry of Natural Resources and Forestry @ Queen's Printer for Ontario, 2018.
 Orthoimagery @ MNRF, 2015. Imagery Date, 2015.

aimer: Stantec assumes no responsibility for data supplied in electronic format. The recipient accepts full responsibility for verifying the accuracy and completeness of the data. The recipient releases Stantec, its officers, employees, consultants and agents, from any and all claims arising in any way from the content or provision of the data.

Filed: 2019-05-01, EB-2018-0263, OEB 15, Attachment 1, Page 34 of 78

200 metres



EPCOR

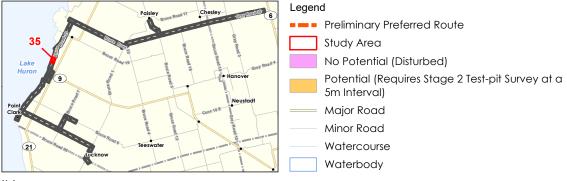
Project Location Counties Of Bruce, Grey and Huron

160950831 REVA Prepared by SPE on 2018-12-17 Technical Review by BCC on 2018-06-13

Client/Project EPCOR UTILITIES INC. NATURAL GAS SERVICE KINCARDINE STAGE 1 ARCHAEOLOGICAL ASSESSMENT Figure No.

5-34





0 100

1:5,000 (At original document size of 11x17)

Notes 1. Coordinate System: NAD 1983 UTM Zone 17N 2. Base features produced under license with the Ontario Ministry of Natural Resources and Forestry © Queen's Printer for Ontario, 2018. 3. Orthoimagery © MNRF, 2015. Imagery Date, 2015.

Filed: 2019-05-01, EB-2018-0263, OEB 15, Attachment 1, Page 35 of 78

200 metres of 11x17)





Project Location Counties Of Bruce, Grey and Huron 160950831 REVA Prepared by SPE on 2018-12-17 Technical Review by BCC on 2018-06-13

Client/Project EPCOR UTILITIES INC. NATURAL GAS SERVICE KINCARDINE STAGE 1 ARCHAEOLOGICAL ASSESSMENT Figure No.

5-35



Point Clark Point Point

Legend

- Preliminary Preferred Route
- Study Area
- No Potential (Disturbed)
- Potential (Requires Stage 2 Test-pit Survey at a
- 5m Interval)
- Major Road
- Minor Road
- Watercourse
- Waterbody

0 100

1:5,000 (At original document size of 11x17)

Notes 1. Coordinate System: NAD 1983 UTM Zone 17N 2. Base features produced under license with the Ontario Ministry of Natural Resources and Forestry © Queen's Printer for Ontario, 2018. 3. Orthoimagery © MNRF, 2015. Imagery Date, 2015.

sclaimer: Stantec assumes no responsibility for data supplied in electronic format. The recipient accepts full responsibility for verifying the accuracy and completeness of the data. The recipient releases Stantec, its officers, employees, consultants and agents, from any and all claims arising in any way from the content or provision of the data.

Filed: 2019-05-01, EB-2018-0263, OEB 15, Attachment 1, Page 36 of 78

200 metres e of 11x17)



EPCOR

Project Location Counties Of Bruce, Grey and Huron 160950831 REVA Prepared by SPE on 2018-12-17 Technical Review by BCC on 2018-06-13

Client/Project EPCOR UTILITIES INC. NATURAL GAS SERVICE KINCARDINE STAGE 1 ARCHAEOLOGICAL ASSESSMENT Figure No.

5-36



- Preliminary Preferred Route
- Study Area
- No Potential (Disturbed)
- Potential (Requires Stage 2 Test-pit Survey at a
- 5m Interval)
- Major Road
- Minor Road
- Watercourse
- Waterbody

0 100

1:5,000 (At original document size of 11x17)

Notes 1. Coordinate System: NAD 1983 UTM Zane 17N 2. Base features produced under license with the Ontario Ministry of Natural Resources and Forestry © Queen's Printer for Ontario, 2018. 3. Orthoimagery © MNRF, 2015. Imagery Date, 2015.

Disclaimer: Stantec assumes no responsibility for data supplied in electronic format. The recipient accepts full responsibility for verifying the accuracy and completeness of the data.

Filed: 2019-05-01, EB-2018-0263, OEB 15, Attachment 1, Page 37 of 78

200 metres e of 11x17)

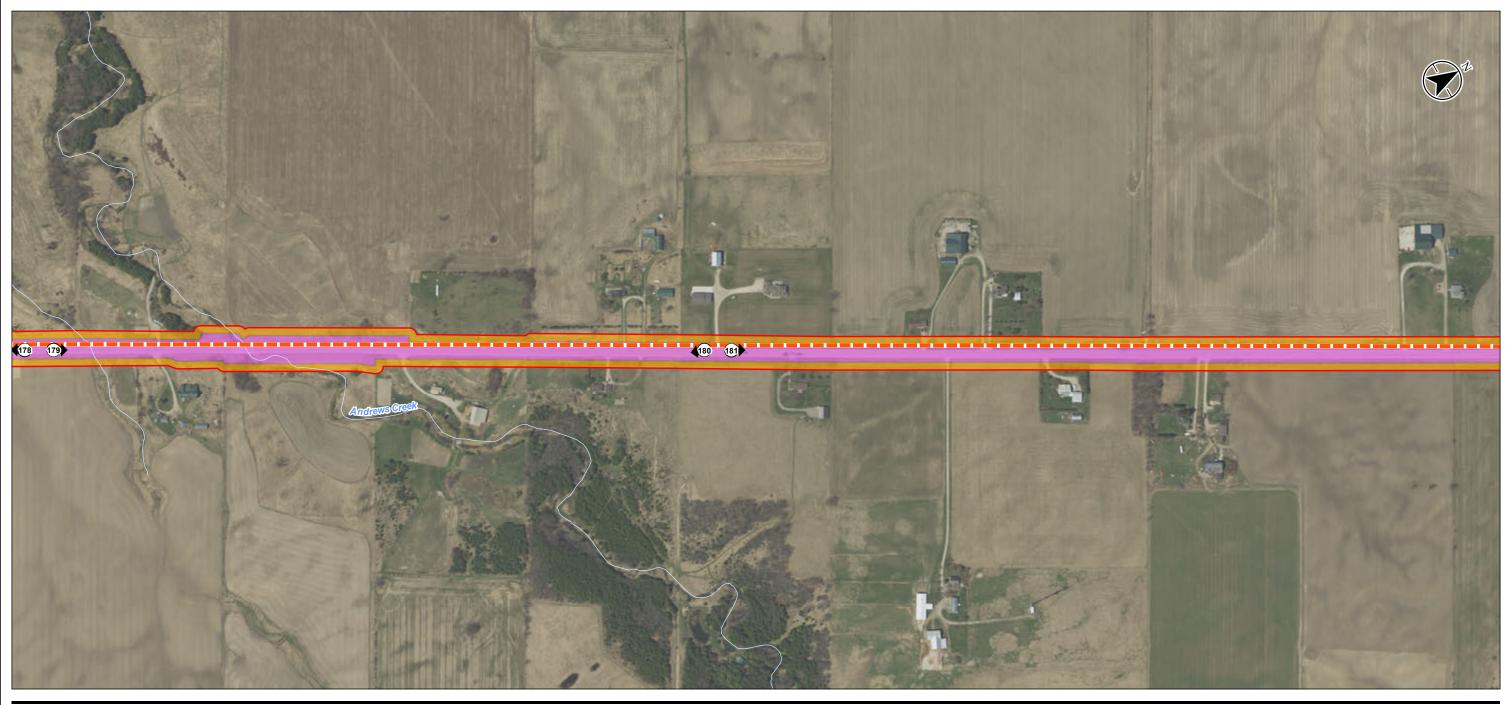




Project Location Counties Of Bruce, Grey and Huron 160950831 REVA Prepared by SPE on 2018-12-17 Technical Review by BCC on 2018-06-13

Client/Project EPCOR UTILITIES INC. NATURAL GAS SERVICE KINCARDINE STAGE 1 ARCHAEOLOGICAL ASSESSMENT Figure No.

5-37 Title



Poisey Board T. Chesley Chesle

Legend

- Preliminary Preferred Route
- Study Area
- No Potential (Disturbed)
- Potential (Requires Stage 2 Test-pit Survey at a
- 5m Interval)
- Major Road
- Watercourse

0 100

1:5,000 (At original document size of 11x17)

Notes 1. Coordinate System: NAD 1983 UTM Zone 17N 2. Base features produced under license with the Ontario Ministry of Natural Resources and Forestry © Queen's Printer for Ontario, 2018. 3. Orthoimagery © MNRF, 2015. Imagery Date, 2015.

sclaimer: Stantec assumes no responsibility for data supplied in electronic format. The recipient accepts full responsibility for verifying the accuracy and completeness of the data. The recipient releases Stantec, its officers, employees, consultants and agents, from any and all claims arising in any way from the content or provision of the data.

Filed: 2019-05-01, EB-2018-0263, OEB 15, Attachment 1, Page 38 of 78

200 metres e of 11x17)

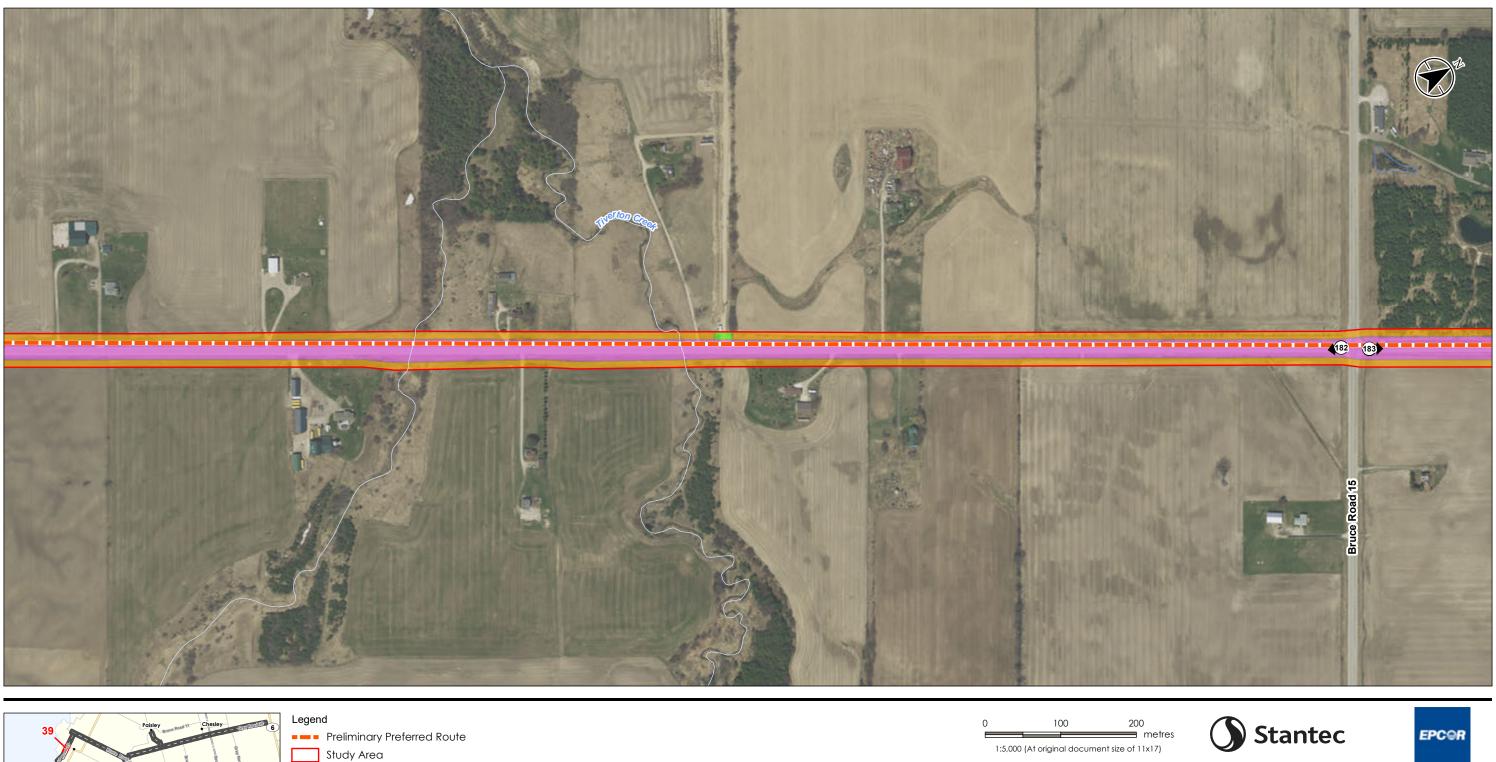


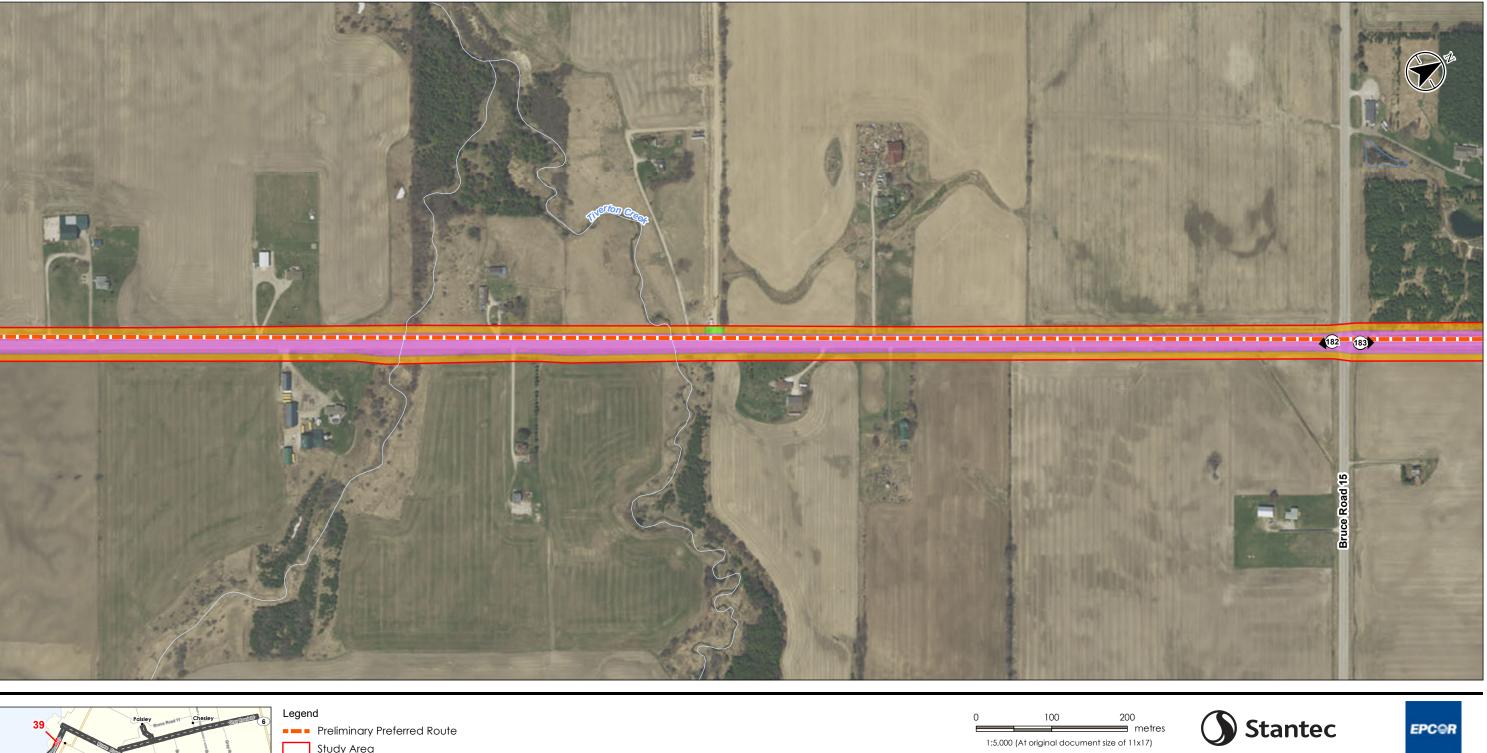
EPCOR

Project Location Counties Of Bruce, Grey and Huron 160950831 REVA Prepared by SPE on 2018-12-17 Technical Review by BCC on 2018-06-13

Client/Project EPCOR UTILITIES INC. NATURAL GAS SERVICE KINCARDINE STAGE 1 ARCHAEOLOGICAL ASSESSMENT Figure No.

5-38







- No Potential (Disturbed)
- Potential (Requires Stage 2 Test-pit Survey at a 5m Interval)
- Previously Assessed (DRPA 2012b)
- Major Road
- Watercourse
- Waterbody

Notes Coordinate System: NAD 1983 UTM Zone 17N
 Base features praduced under license with the Ontario Ministry of Natural Resources and Forestry @ Queen's Printer for Ontario, 2018.
 Orthoimagery @ MNRF, 2015. Imagery Date, 2015.

laimer: Stantec assumes no responsibility for data supplied in electronic format. The recipient accepts full responsibility for verifying the accuracy and completeness of the data. The recipient releases Stantec, its officers, employees, consultants and agents, from any and all claims arising in any way from the content or provision of the data.

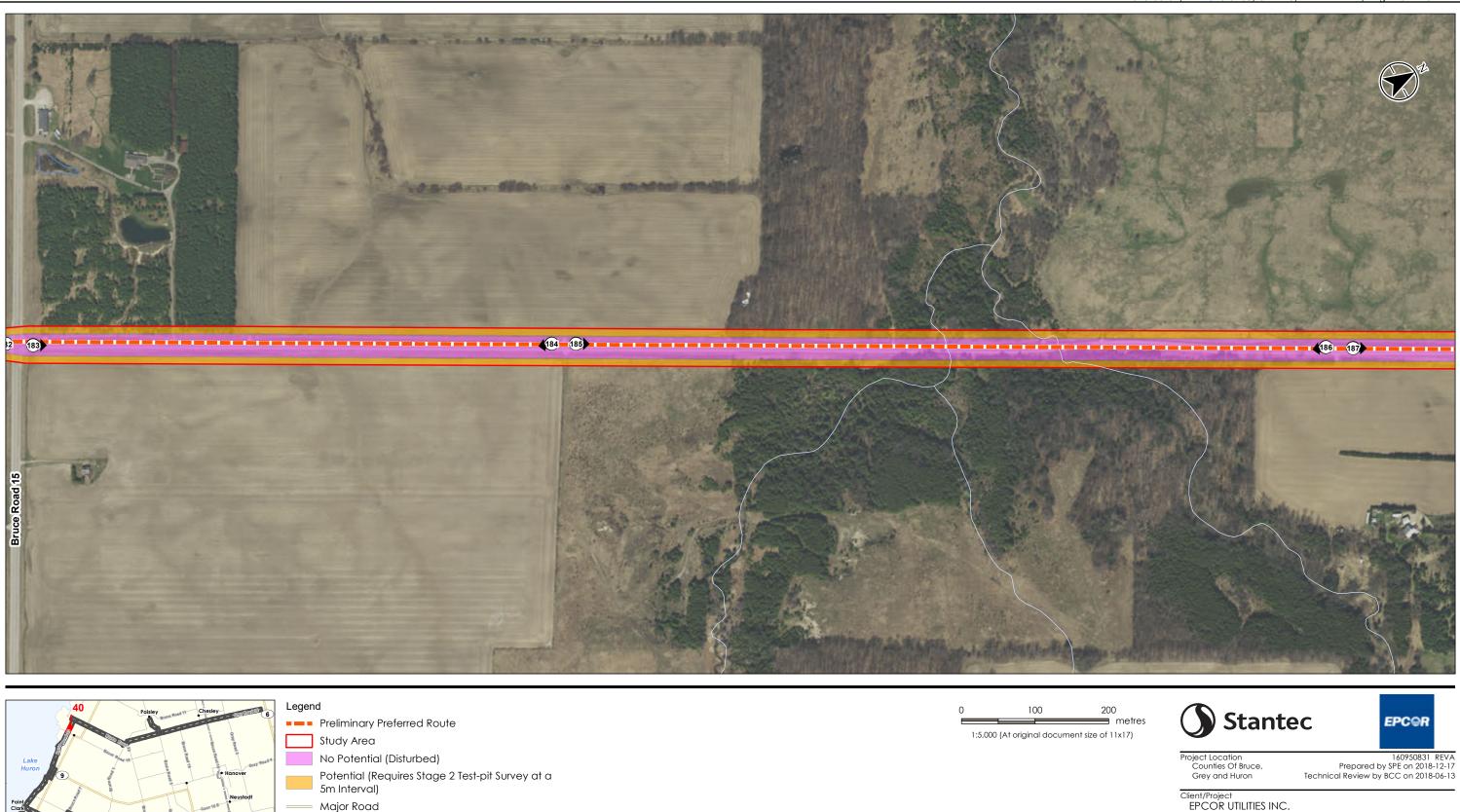
Filed: 2019-05-01, EB-2018-0263, OEB 15, Attachment 1, Page 39 of 78

160950831 REVA Prepared by SPE on 2018-12-17 Technical Review by BCC on 2018-06-13

Client/Project EPCOR UTILITIES INC. NATURAL GAS SERVICE KINCARDINE STAGE 1 ARCHAEOLOGICAL ASSESSMENT Figure No.

5-39

Project Location Counties Of Bruce, Grey and Huron



Notes Coordinate System: NAD 1983 UTM Zone 17N
 Bose features produced under license with the Ontario Ministry of Natural Resources and Forestry © Queen's Printer for Ontario, 2018.
 Orthoimagery © MNRF, 2015. Imagery Date, 2015.

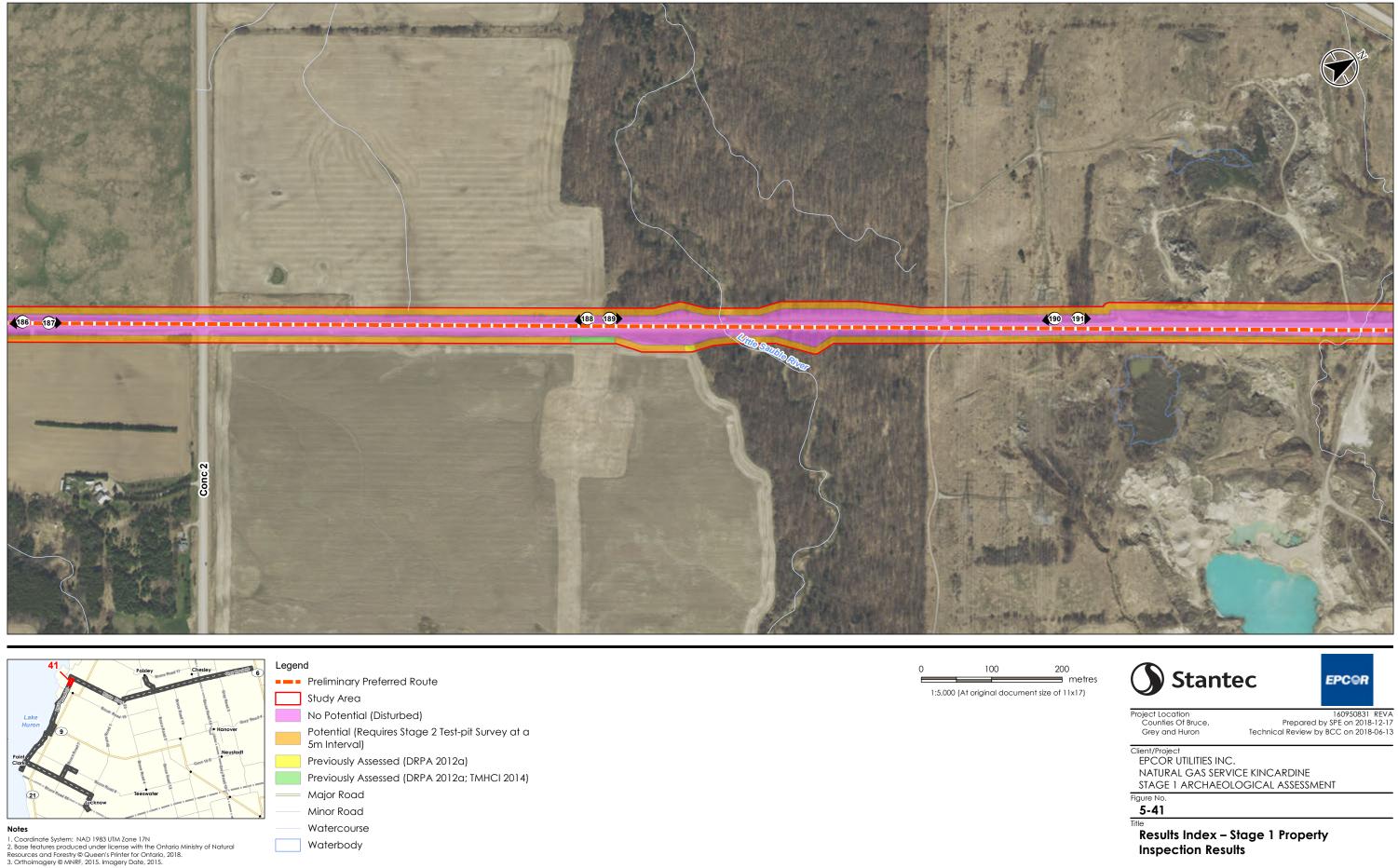
aimer: Stantec assumes no responsibility for data supplied in electronic format. The recipient accepts full responsibility for verifying the accuracy and completeness of the data. The recipient releases Stantec, its officers, employees, consultants and agents, from any and all claims arising in any way from the content or provision of the data.

Watercourse Waterbody

Filed: 2019-05-01, EB-2018-0263, OEB 15, Attachment 1, Page 40 of 78

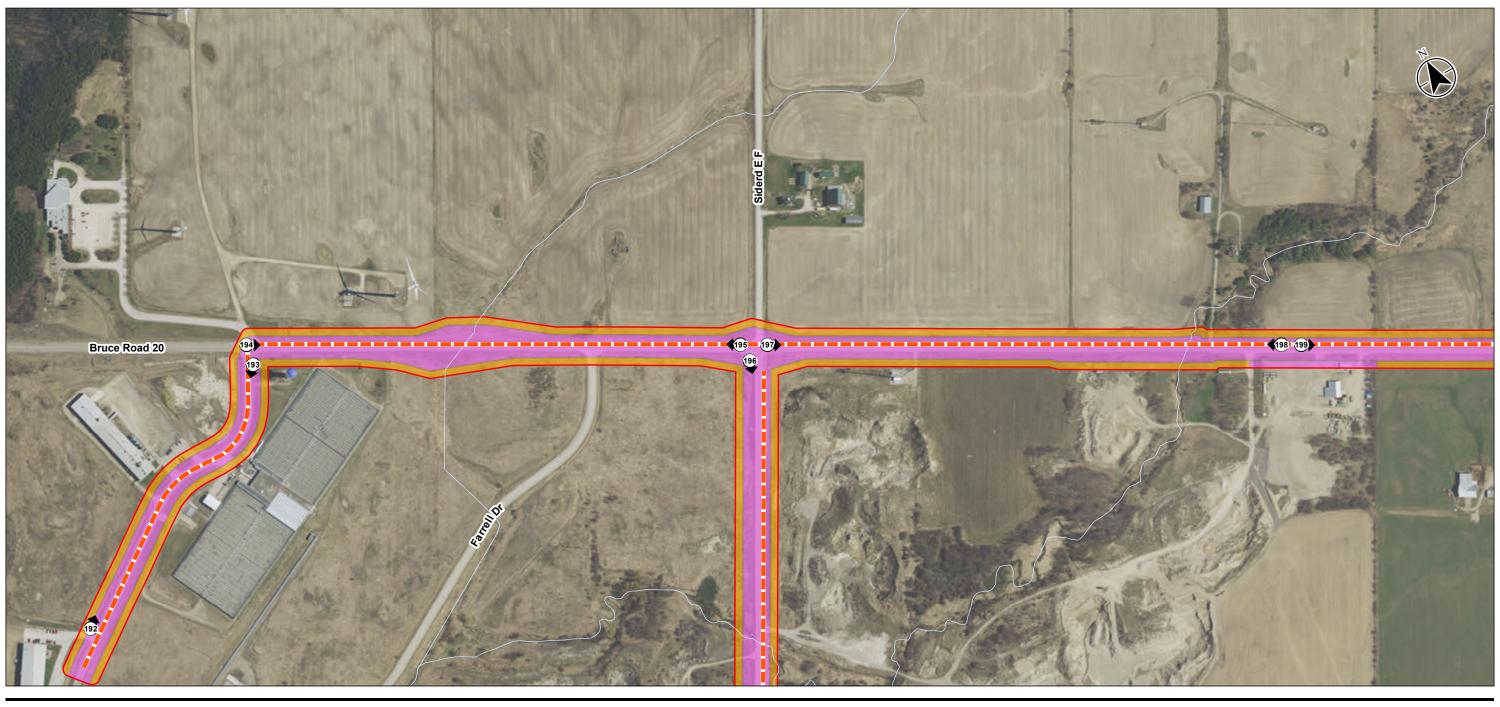
Client/Project EPCOR UTILITIES INC. NATURAL GAS SERVICE KINCARDINE STAGE 1 ARCHAEOLOGICAL ASSESSMENT Figure No.

5-40



laimer: Stantec assumes no responsibility for data supplied in electronic format. The recipient accepts full responsibility for verifying the accuracy and completeness of the data. The recipient releases Stantec, its officers, employees, consultants and agents, from any and all claims arising in any way from the content or provision of the data.

Filed: 2019-05-01, EB-2018-0263, OEB 15, Attachment 1, Page 41 of 78





- Preliminary Preferred Route
- Study Area
- No Potential (Disturbed)
- Potential (Requires Stage 2 Test-pit Survey at a
- 5m Interval)
- Major Road
- Minor Road
- Watercourse

0 100 _

1:5,000 (At original document size of 11x17)

Notes Coordinate System: NAD 1983 UTM Zone 17N
 Base features praduced under license with the Ontario Ministry of Natural Resources and Forestry @ Queen's Printer for Ontario, 2018.
 Orthoimagery @ MNRF, 2015. Imagery Date, 2015.

laimer: Stantec assumes no responsibility for data supplied in electronic format. The recipient accepts full responsibility for verifying the accuracy and completeness of the data. The recipient releases Stantec, its officers, employees, consultants and agents, from any and all claims arising in any way from the content or provision of the data.

Filed: 2019-05-01, EB-2018-0263, OEB 15, Attachment 1, Page 42 of 78

200 metres





Project Location Counties Of Bruce, Grey and Huron

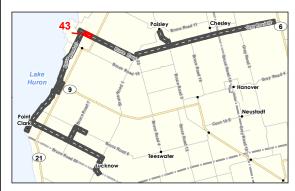
160950831 REVA Prepared by SPE on 2018-12-17 Technical Review by BCC on 2018-06-13

Client/Project EPCOR UTILITIES INC. NATURAL GAS SERVICE KINCARDINE STAGE 1 ARCHAEOLOGICAL ASSESSMENT Figure No.

5-42







- Preliminary Preferred Route
- Study Area
- No Potential (Disturbed)
- Potential (Requires Stage 2 Test-pit Survey at a
- 5m Interval)
- Major Road
- Minor Road
- Watercourse

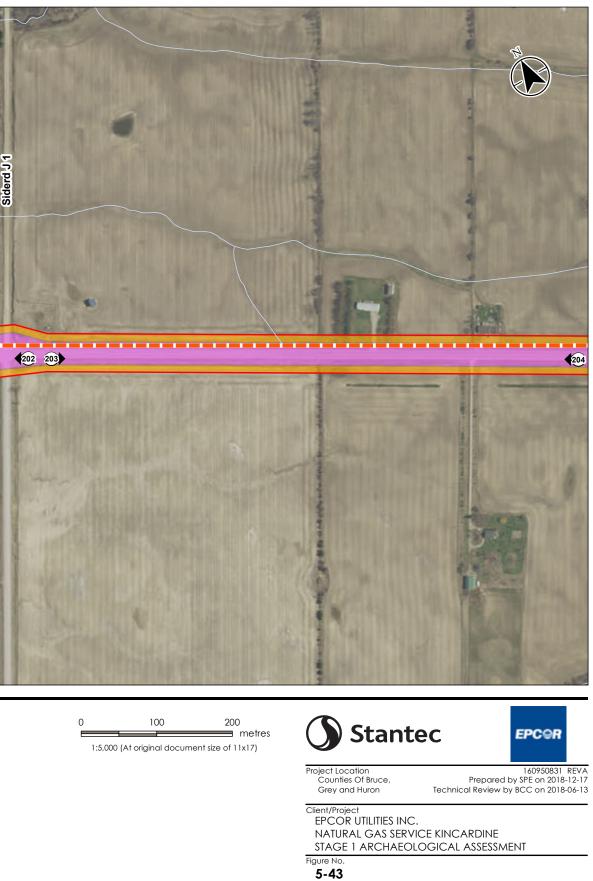
Notes Coordinate System: NAD 1983 UTM Zone 17N
 Base features praduced under license with the Ontario Ministry of Natural Resources and Forestry @ Queen's Printer for Ontario, 2018.
 Orthoimagery @ MNRF, 2015. Imagery Date, 2015.

100 0

1:5,000 (At original document size of 11x17)

rmes no responsibility for data supplied in electronic format. The recipient accepts full responsibility for verifying the accuracy and completeness of the data. The recipient releases Stantec, its officers, employees, consultants and agents, from any and all claims arising in any way from the content or provision of the data. laimer: Stantec assu

Filed: 2019-05-01, EB-2018-0263, OEB 15, Attachment 1, Page 43 of 78







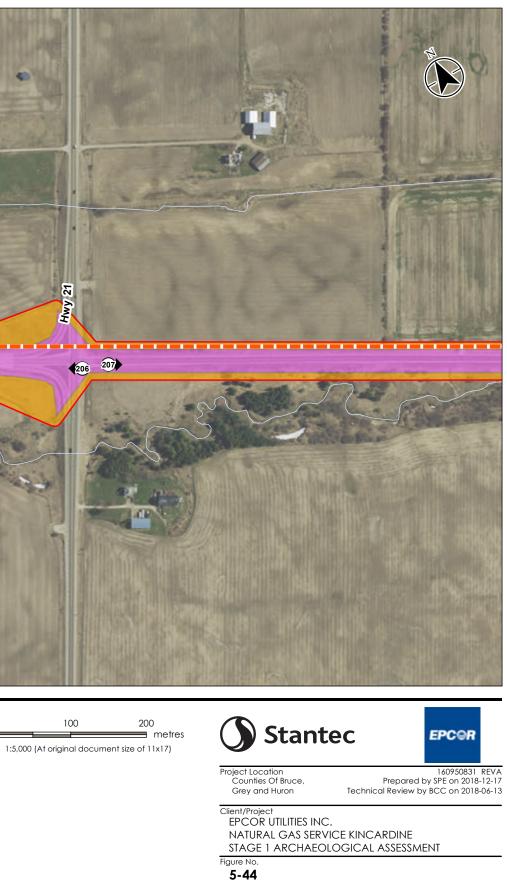


- Preliminary Preferred Route
- Study Area
- No Potential (Disturbed)
- Potential (Requires Stage 2 Test-pit Survey at a
- 5m Interval)
- Expressway / Highway
- Major Road
- Watercourse

Notes Coordinate System: NAD 1983 UTM Zone 17N
 Base features praduced under license with the Ontario Ministry of Natural Resources and Forestry @ Queen's Printer for Ontario, 2018.
 Orthoimagery @ MNRF, 2015. Imagery Date, 2015.

laimer: Stantec assumes no responsibility for data supplied in electronic format. The recipient accepts full responsibility for verifying the accuracy and completeness of the data. The recipient releases Stantec, its officers, employees, consultants and agents, from any and all claims arising in any way from the content or provision of the data.

Filed: 2019-05-01, EB-2018-0263, OEB 15, Attachment 1, Page 44 of 78



Results Index – Stage 1 Property Inspection Results

0

100





- Preliminary Preferred Route
- Study Area
- Cemetery (Requires Avoidance)
- Requires Stage 3 Cemetery Investigation
- No Potential (Disturbed)
- Potential (Requires Stage 2 Test-pit Survey at a
- 5m Interval) Major Road
- Minor Road
- Watercourse

Coordinate System: NAD 1983 UTM Zone 17N
 Bose features produced under license with the Ontario Ministry of Natural Resources and Forestry © Queen's Printer for Ontario, 2018.
 Orthoimagery © MNRF, 2015. Imagery Date, 2015.

Filed: 2019-05-01, EB-2018-0263, OEB 15, Attachment 1, Page 45 of 78

200 metres 1:5,000 (At original document size of 11x17)

0

100



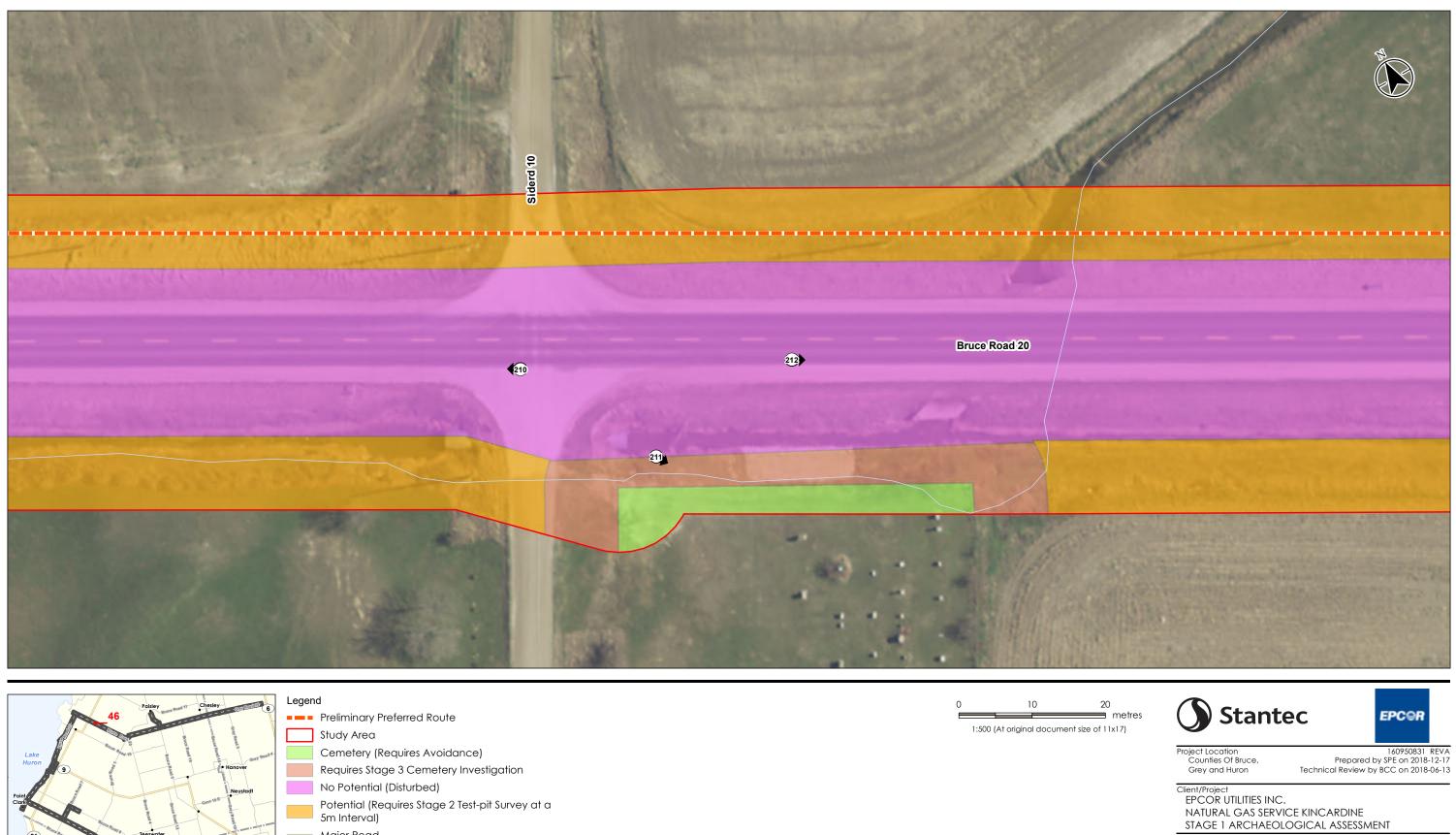


Project Location Counties Of Bruce, Grey and Huron

160950831 REVA Prepared by SPE on 2018-12-17 Technical Review by BCC on 2018-06-13

Client/Project EPCOR UTILITIES INC. NATURAL GAS SERVICE KINCARDINE STAGE 1 ARCHAEOLOGICAL ASSESSMENT Figure No.

5-45 Title



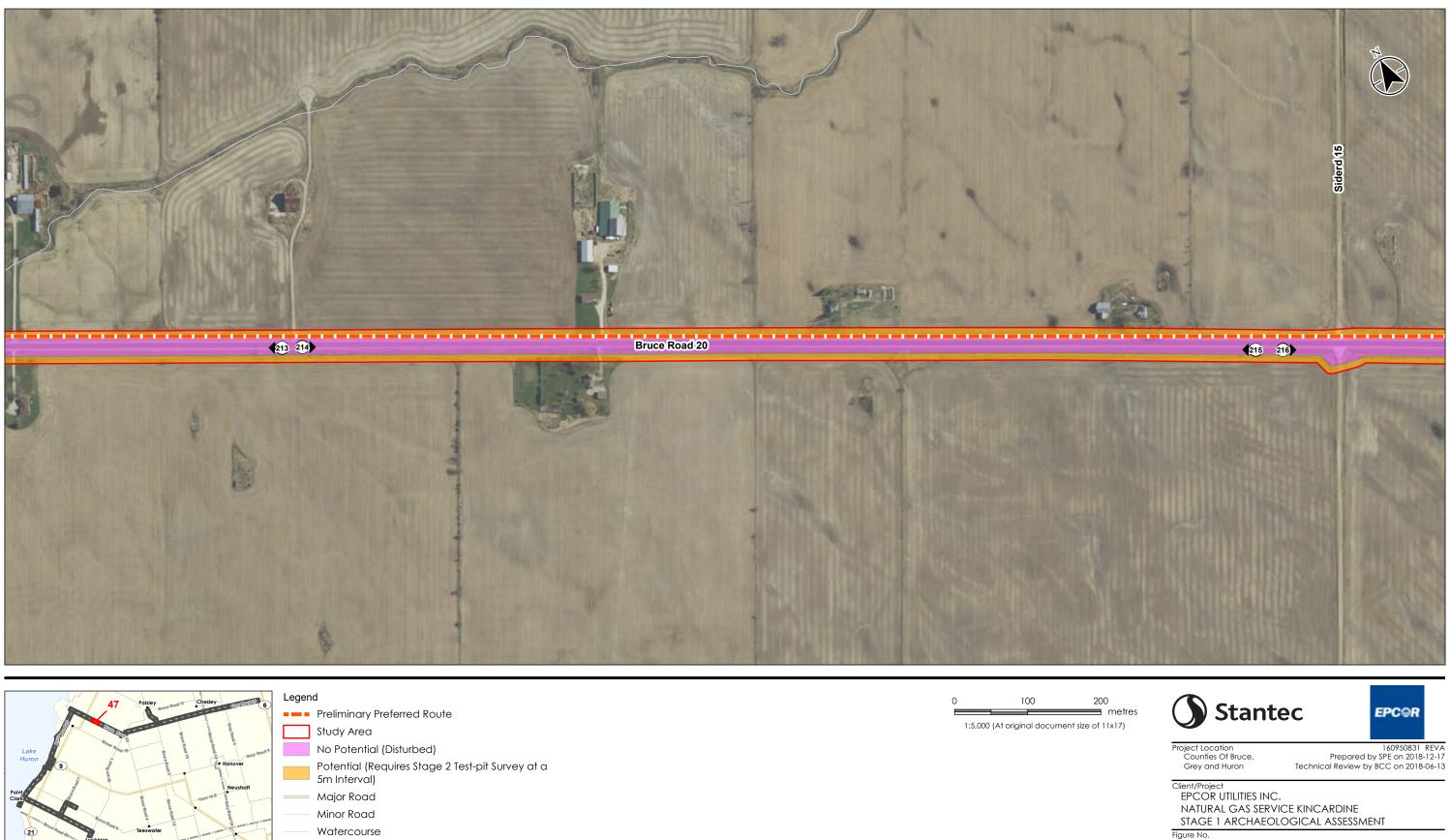


- Major Road Minor Road
- Watercourse

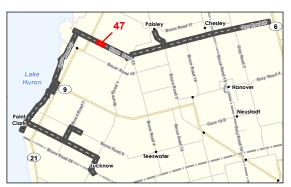
Coordinate System: NAD 1983 UTM Zone 17N
 Base features produced under license with the Ontario Ministry of Natural Resources and Forestry @ Queen's Printer for Ontario, 2018,
 Orthoimagery @ MNRF, 2015. Imagery Date, 2015.

Filed: 2019-05-01, EB-2018-0263, OEB 15, Attachment 1, Page 46 of 78

Figure No. 5-46





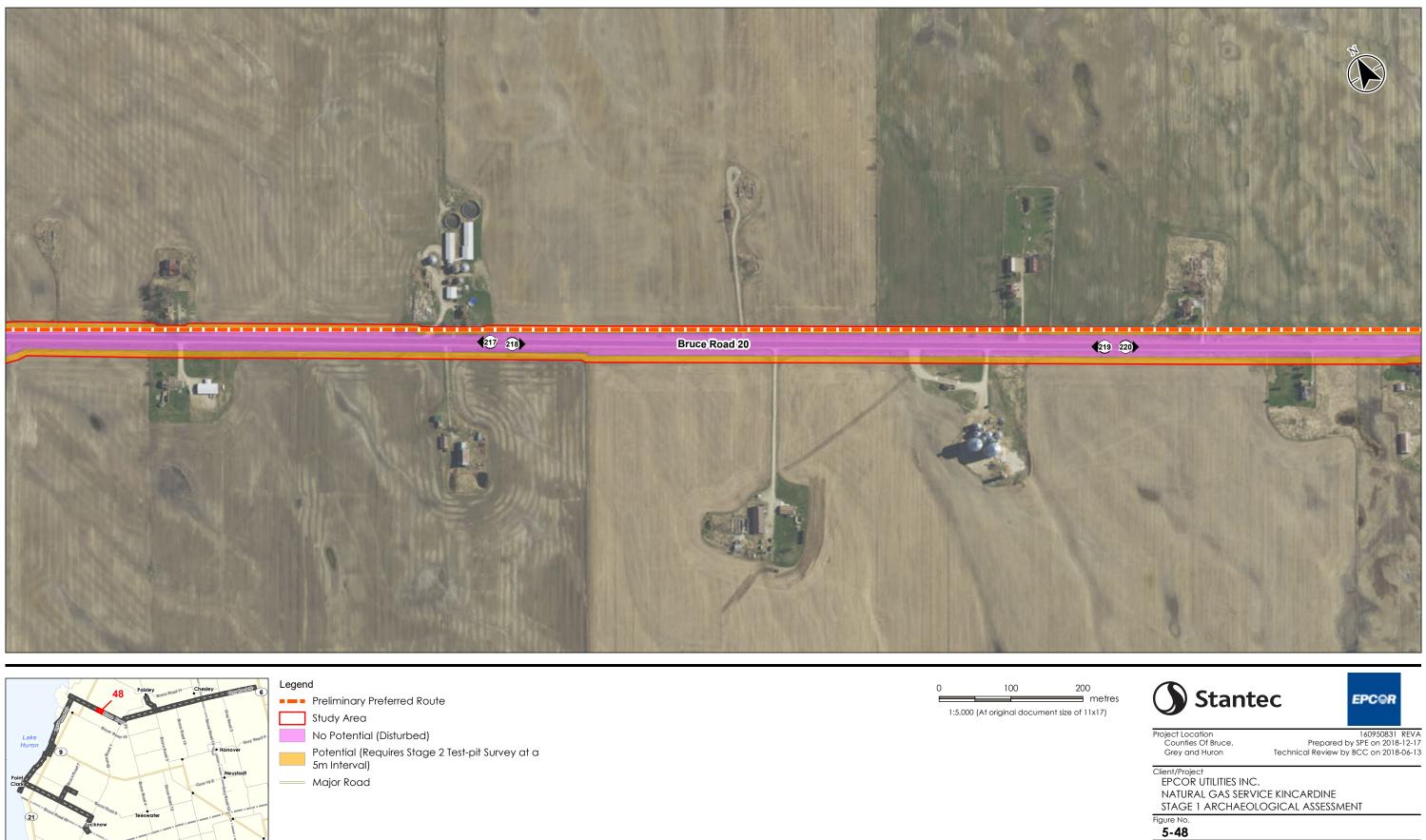


Notes Coordinate System: NAD 1983 UTM Zone 17N
 Base features praduced under license with the Ontario Ministry of Natural Resources and Forestry @ Queen's Printer for Ontario, 2018.
 Orthoimagery @ MNRF, 2015. Imagery Date, 2015.

claimer: Stantec assumes no responsibility for data supplied in electronic format. The recipient accepts full responsibility for verifying the accuracy and completeness of the data. The recipient releases Stantec, its officers, employees, consultants and agents, from any and all claims arising in any way from the content or provision of the data.

Filed: 2019-05-01, EB-2018-0263, OEB 15, Attachment 1, Page 47 of 78

5-47 Title

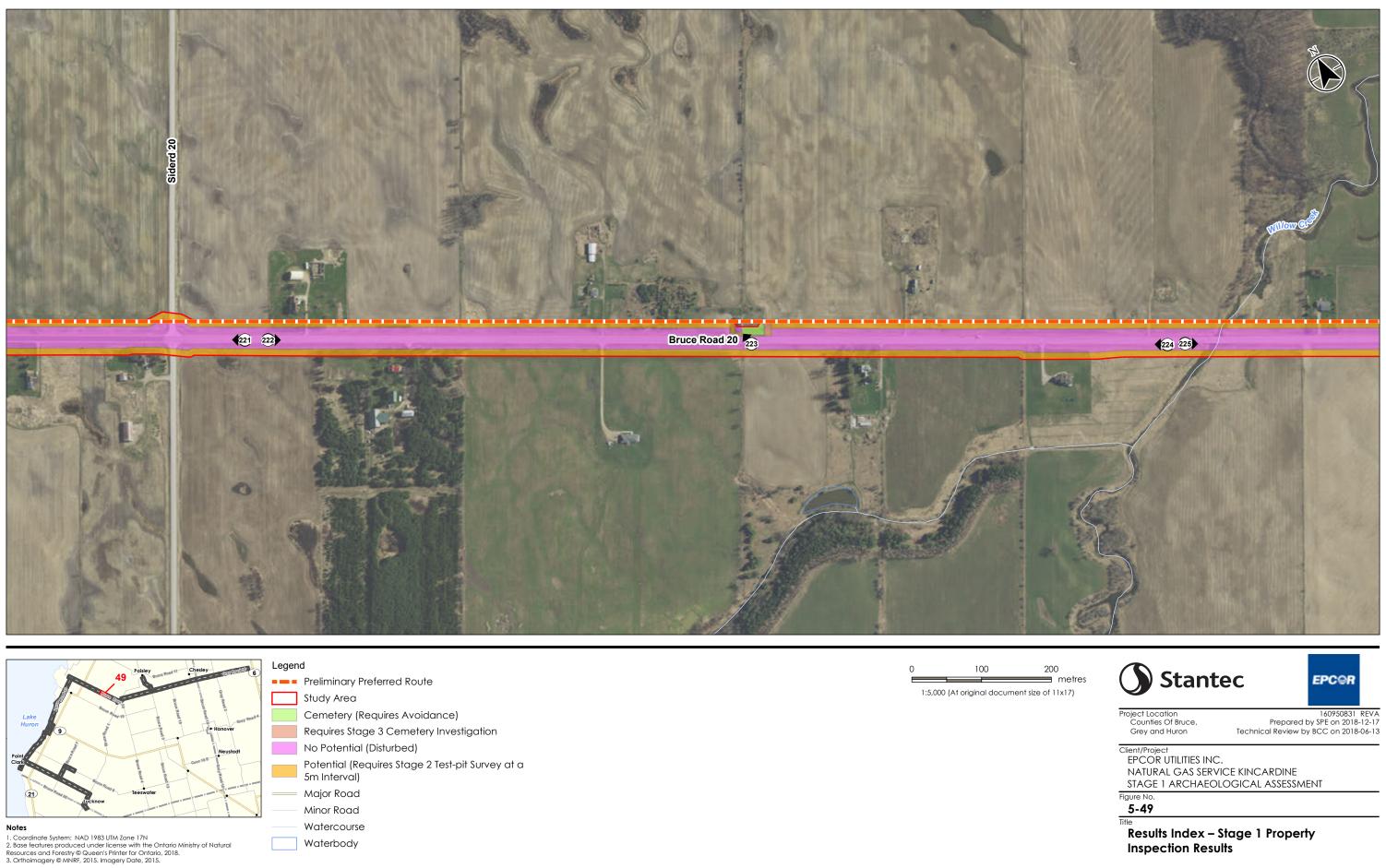




Notes Coordinate System: NAD 1983 UTM Zone 17N
 Base features praduced under license with the Ontario Ministry of Natural Resources and Forestry @ Queen's Printer for Ontario, 2018.
 Orthoimagery @ MNRF, 2015. Imagery Date, 2015.

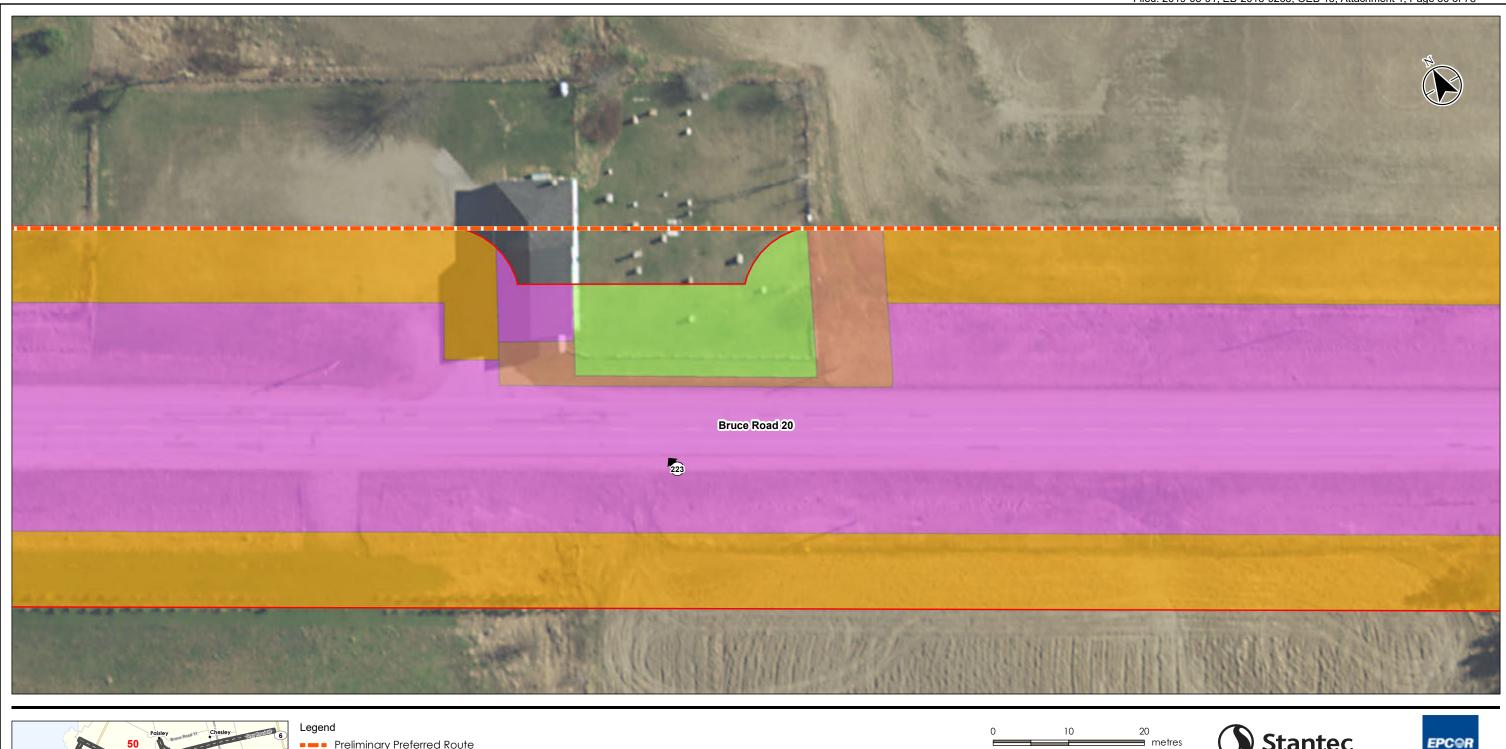
claimer: Stantec assumes no responsibility for data supplied in electronic format. The recipient accepts full responsibility for verifying the accuracy and completeness of the data. The recipient releases Stantec, its officers, employees, consultants and agents, from any and all claims arising in any way from the content or provision of the data.

Filed: 2019-05-01, EB-2018-0263, OEB 15, Attachment 1, Page 48 of 78



laimer: Stantec assumes no responsibility for data supplied in electronic format. The recipient accepts full responsibility for verifying the accuracy and completeness of the data. The recipient releases Stantec, its officers, employees, consultants and agents, from any and all claims arising in any way from the content or provision of the data.

Filed: 2019-05-01, EB-2018-0263, OEB 15, Attachment 1, Page 49 of 78





- Preliminary Preferred Route
- Study Area
- Cemetery (Requires Avoidance)
- Requires Stage 3 Cemetery Investigation
- No Potential (Disturbed)
- Potential (Requires Stage 2 Test-pit Survey at a 5m Interval)
- Major Road

1:500 (At original document size of 11x17)

Notes Coordinate System: NAD 1983 UTM Zone 17N
 Base features praduced under license with the Ontario Ministry of Natural Resources and Forestry @ Queen's Printer for Ontario, 2018.
 Orthoimagery @ MNRF, 2015. Imagery Date, 2015.

claimer: Stantec assumes no responsibility for data supplied in electronic format. The recipient accepts full responsibility for verifying the accuracy and completeness of the data. The recipient releases Stantec, its officers, employees, consultants and agents, from any and all claims arising in any way from the content or provision of the data.

Filed: 2019-05-01, EB-2018-0263, OEB 15, Attachment 1, Page 50 of 78

metres

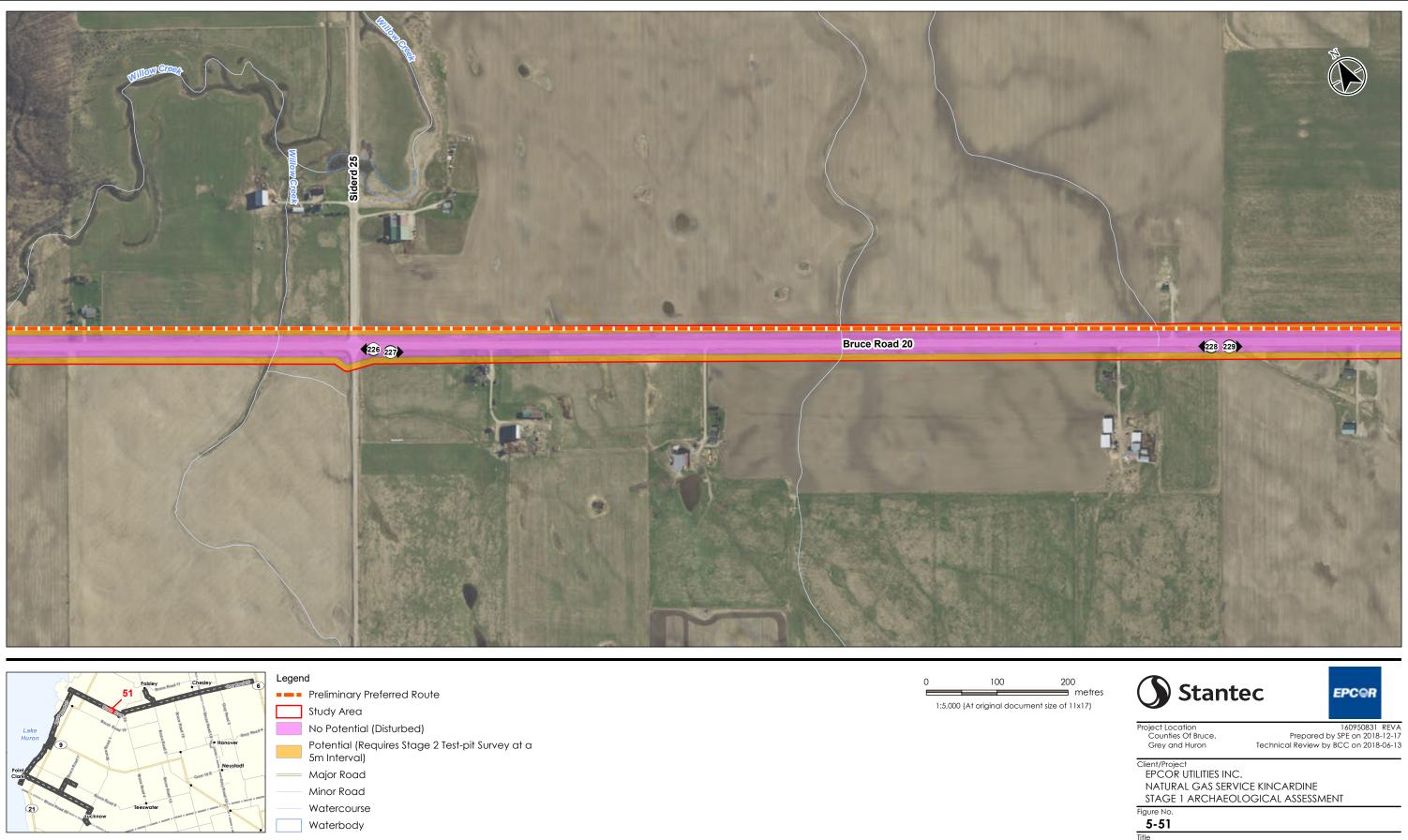


Project Location Counties Of Bruce, Grey and Huron

160950831 REVA Prepared by SPE on 2018-12-17 Technical Review by BCC on 2018-06-13

Client/Project EPCOR UTILITIES INC. NATURAL GAS SERVICE KINCARDINE STAGE 1 ARCHAEOLOGICAL ASSESSMENT Figure No.

5-50

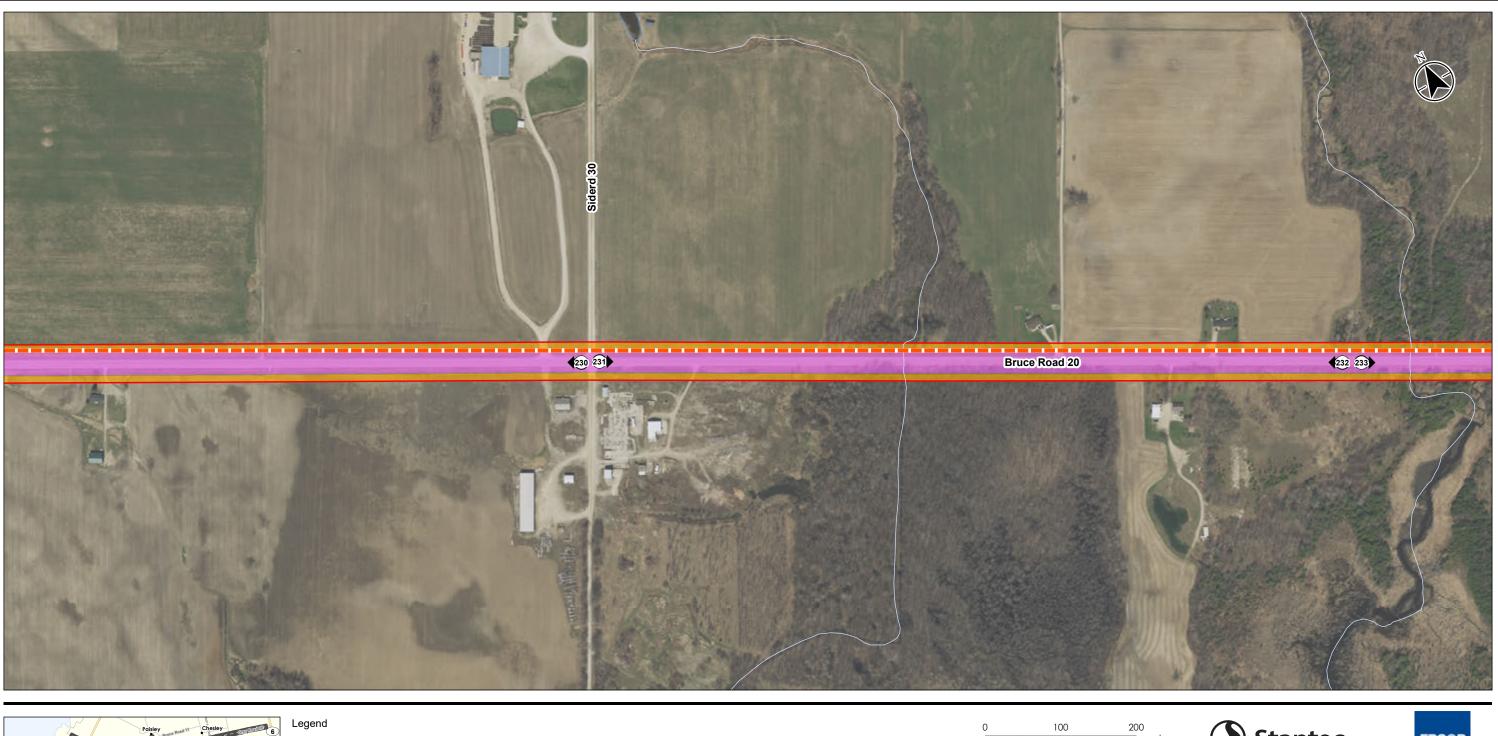




Notes Coordinate System: NAD 1983 UTM Zone 17N
 Base features praduced under license with the Ontario Ministry of Natural Resources and Forestry @ Queen's Printer for Ontario, 2018.
 Orthoimagery @ MNRF, 2015. Imagery Date, 2015.

claimer: Stantec assumes no responsibility for data supplied in electronic format. The recipient accepts full responsibility for verifying the accuracy and completeness of the data. The recipient releases Stantec, its officers, employees, consultants and agents, from any and all claims arising in any way from the content or provision of the data.

Filed: 2019-05-01, EB-2018-0263, OEB 15, Attachment 1, Page 51 of 78



Preliminary Preferred Route Study Area No Potential (Disturbed) Potential (Requires Stage 2 Test-pit Survey at a 5m Interval) Major Road Minor Road Watercourse Waterbody

1:5,000 (At original document size of 11x17)

Notes Coordinate System: NAD 1983 UTM Zone 17N
 Bose features produced under license with the Ontario Ministry of Natural Resources and Forestry © Queen's Printer for Ontario, 2018.
 Orthoimagery © MNRF, 2015. Imagery Date, 2015.

isclaimer: Stantec assumes no responsibility for data supplied in electronic format. The recipient accepts full responsibility for verifying the accuracy and completeness of the data. The recipient releases Stantec, its officers, employees, consultants and agents, from any and all claims arising in any way from the content or provision of the data.

Filed: 2019-05-01, EB-2018-0263, OEB 15, Attachment 1, Page 52 of 78

metres



EPCOR

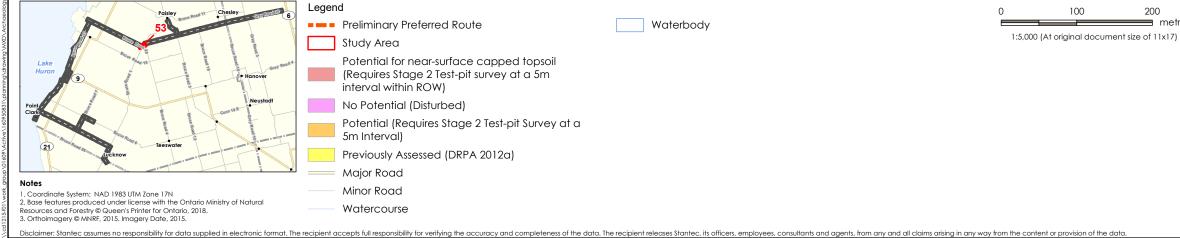
Project Location Counties Of Bruce, Grey and Huron

160950831 REVA Prepared by SPE on 2018-12-17 Technical Review by BCC on 2018-06-13

Client/Project EPCOR UTILITIES INC. NATURAL GAS SERVICE KINCARDINE STAGE 1 ARCHAEOLOGICAL ASSESSMENT Figure No.

5-52 Title





Filed: 2019-05-01, EB-2018-0263, OEB 15, Attachment 1, Page 53 of 78

🔳 metres



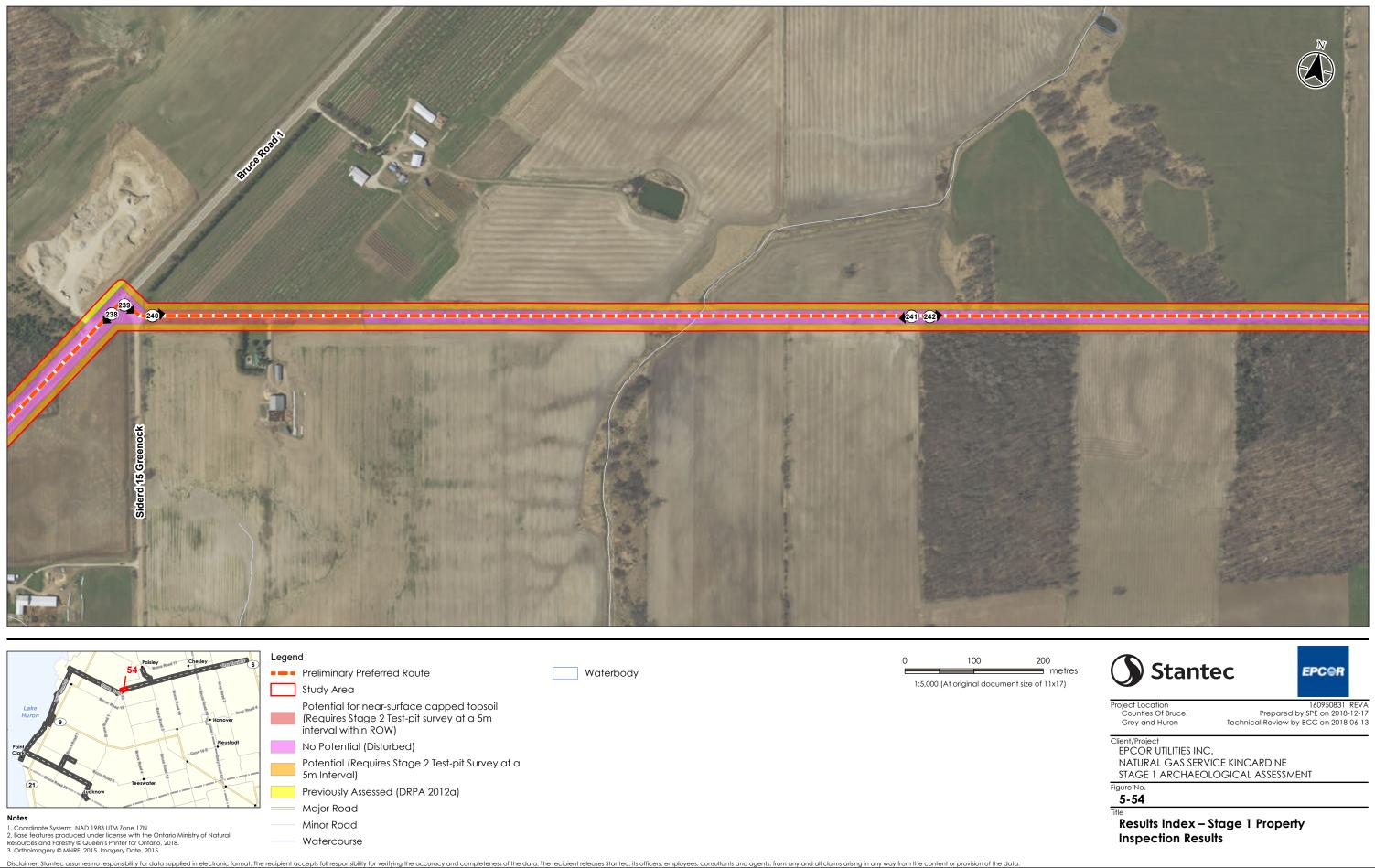


Project Location Counties Of Bruce, Grey and Huron

160950831 REVA Prepared by SPE on 2018-12-17 Technical Review by BCC on 2018-06-13

Client/Project EPCOR UTILITIES INC. NATURAL GAS SERVICE KINCARDINE STAGE 1 ARCHAEOLOGICAL ASSESSMENT Figure No.

5-53 Title



Filed: 2019-05-01, EB-2018-0263, OEB 15, Attachment 1, Page 54 of 78







- Study Area
- No Potential (Disturbed)
- Potential (Requires Stage 2 Test-pit Survey at a
- 5m Interval)
- Minor Road
- Watercourse
- Waterbody

Notes Coordinate System: NAD 1983 UTM Zone 17N
 Bose features produced under license with the Ontario Ministry of Natural Resources and Forestry @ Queen's Printer for Ontario, 2018.
 Orthoimagery @ MNRF, 2015. Imagery Date, 2015.

laimer: Stantec assumes no responsibility for data supplied in electronic format. The recipient accepts full responsibility for verifying the accuracy and completeness of the data. The recipient releases Stantec, its officers, employees, consultants and agents, from any and all claims arising in any way from the content or provision of the data.

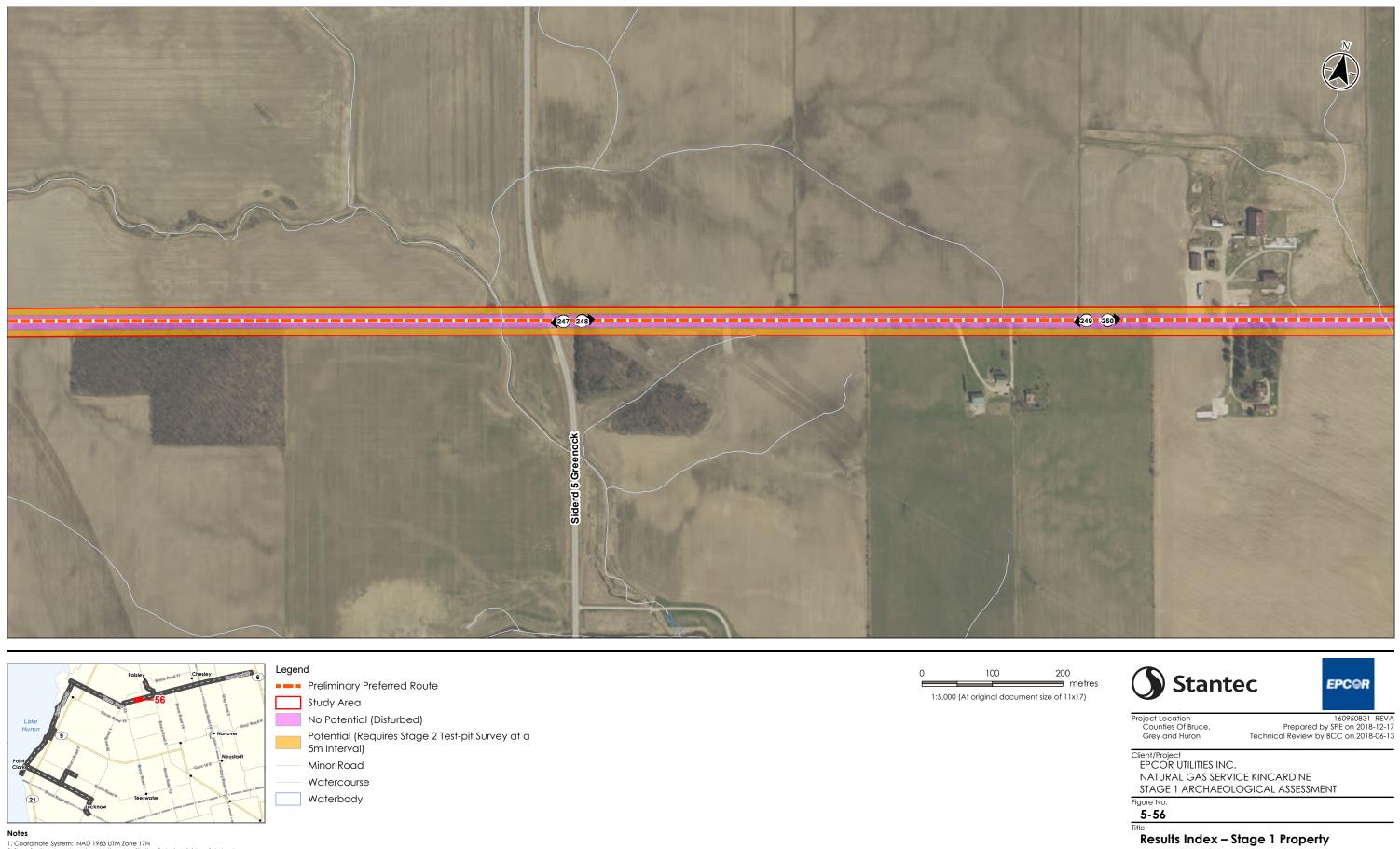
Filed: 2019-05-01, EB-2018-0263, OEB 15, Attachment 1, Page 55 of 78

Project Location Counties Of Bruce, Grey and Huron

160950831 REVA Prepared by SPE on 2018-12-17 Technical Review by BCC on 2018-06-13

Client/Project EPCOR UTILITIES INC. NATURAL GAS SERVICE KINCARDINE STAGE 1 ARCHAEOLOGICAL ASSESSMENT Figure No.

5-55





Coordinate System: NAD 1983 UTM Zone 17N
 Bose features produced under license with the Ontario Ministry of Natural Resources and Forestry © Queen's Printer for Ontario, 2018.
 Orthoimagery © MNRF, 2015. Imagery Date, 2015.

laimer: Stantec assumes no responsibility for data supplied in electronic format. The recipient accepts full responsibility for verifying the accuracy and completeness of the data. The recipient releases Stantec, its officers, employees, consultants and agents, from any and all claims arising in any way from the content or provision of the data.

Filed: 2019-05-01, EB-2018-0263, OEB 15, Attachment 1, Page 56 of 78

Inspection Results





- Preliminary Preferred Route
- Study Area
- Potential for near-surface capped topsoil (Requires Stage 2 Test-pit survey at a 5m interval within ROW)
- No Potential (Disturbed)
- Potential (Requires Stage 2 Test-pit Survey at a
- 5m Interval)
- Minor Road
- Watercourse
- Waterbody

mes no responsibility for data supplied in electronic format. The recipient accepts full responsibility for verifying the accuracy and completeness of the data. The recipient releases Stantec, its officers, employees, consultants and agents, from any and all claims arising in any way from the content or provision of the data. aimer: Stantec as

Filed: 2019-05-01, EB-2018-0263, OEB 15, Attachment 1, Page 57 of 78

200 💻 metres 1:5,000 (At original document size of 11x17)

0



EPCOR

Project Location Counties Of Bruce, Grey and Huron

160950831 REVA Prepared by SPE on 2018-12-17 Technical Review by BCC on 2018-06-13

Client/Project EPCOR UTILITIES INC. NATURAL GAS SERVICE KINCARDINE STAGE 1 ARCHAEOLOGICAL ASSESSMENT Figure No.

5-57





- Preliminary Preferred Route
- Study Area
- Potential for near-surface capped topsoil (Requires Stage 2 Test-pit survey at a 5m interval within ROW)
- No Potential (Disturbed)
- Potential (Requires Stage 2 Test-pit Survey at a
- 5m Interval)
- Minor Road
- Watercourse
- Waterbody

Coordinate System: NAD 1983 UTM Zone 17N
 Bose features produced under license with the Ontario Ministry of Natural Resources and Forestry @ Queen's Printer for Ontario, 2018.
 Orthoimagery @ MNRF, 2015. Imagery Date, 2015.

laimer: Stantec assumes no responsibility for data supplied in electronic format. The recipient accepts full responsibility for verifying the accuracy and completeness of the data. The recipient releases Stantec, its officers, employees, consultants and agents, from any and all claims arising in any way from the content or provision of the data.

Filed: 2019-05-01, EB-2018-0263, OEB 15, Attachment 1, Page 58 of 78

200 metres 1:5,000 (At original document size of 11x17)

100

0



EPCOR

Project Location Counties Of Bruce, Grey and Huron

160950831 REVA Prepared by SPE on 2018-12-17 Technical Review by BCC on 2018-06-13

Client/Project EPCOR UTILITIES INC. NATURAL GAS SERVICE KINCARDINE STAGE 1 ARCHAEOLOGICAL ASSESSMENT Figure No.

5-58



1:5,000 (At original document size of 11x17)

- Study Area Potential for near-surface capped topsoil
- (Requires Stage 2 Test-pit survey at a 5m interval within ROW)
- No Potential (Disturbed)
- Potential (Requires Stage 2 Test-pit Survey at a
- 5m Interval)
- Major Road
- Minor Road Watercourse

Waterbody

Coordinate System: NAD 1983 UTM Zone 17N
 Bose features produced under license with the Ontario Ministry of Natural Resources and Forestry @ Queen's Printer for Ontario, 2018.
 Orthoimagery @ MNRF, 2015. Imagery Date, 2015.

laimer: Stantec assumes no responsibility for data supplied in electronic format. The recipient accepts full responsibility for verifying the accuracy and completeness of the data. The recipient releases Stantec, its officers, employees, consultants and agents, from any and all claims arising in any way from the content or provision of the data.

Notes

Filed: 2019-05-01, EB-2018-0263, OEB 15, Attachment 1, Page 59 of 78

200 metres



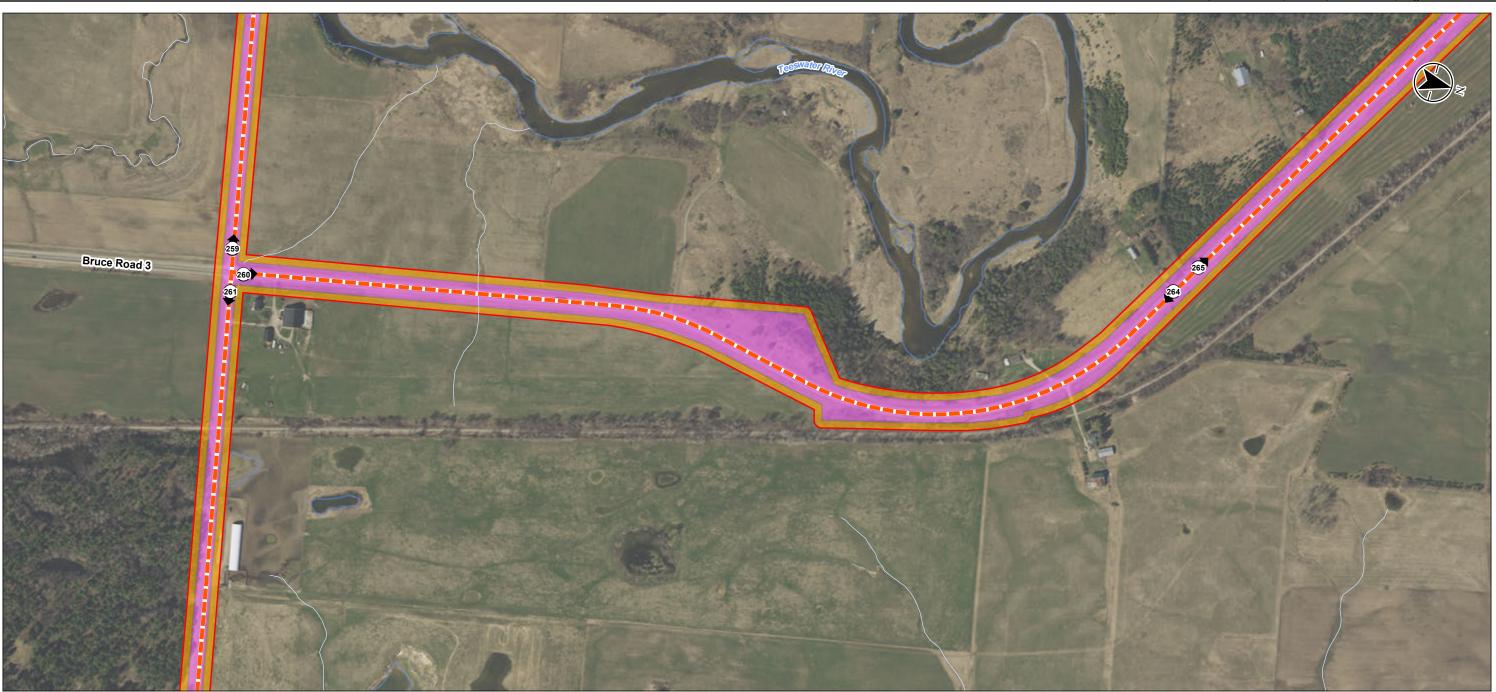
EPCOR

Project Location Counties Of Bruce, Grey and Huron

160950831 REVA Prepared by SPE on 2018-12-17 Technical Review by BCC on 2018-06-13

Client/Project EPCOR UTILITIES INC. NATURAL GAS SERVICE KINCARDINE STAGE 1 ARCHAEOLOGICAL ASSESSMENT Figure No.

5-59



Elegend

- Preliminary Preferred RouteStudy Area
- Sludy Ared
- No Potential (Disturbed)
- Potential (Requires Stage 2 Test-pit Survey at a
- 5m Interval)
- Major Road
- Minor Road
- Watercourse
- Waterbody

0 100 200 metres 1:5,000 (At original document size of 11x17)

Notes 1. Coardinate System: NAD 1983 UTM Zane 17N 2. Base features produced under license with the Ontario Ministry of Natural Resources and Forestry © Queen's Printer for Ontario, 2018. 3. Orthoimagery © MNRF, 2015. Imagery Date, 2015.

Disclaimer: Stantec assumes no responsibility for data supplied in electronic format. The recipient accepts full responsibility for verifying the accuracy and completeness of the data. The recipient releases Stantec, its officers, employees, consultants and agents, from any and all claims arising in any way from the content or provision of the data.

Filed: 2019-05-01, EB-2018-0263, OEB 15, Attachment 1, Page 60 of 78



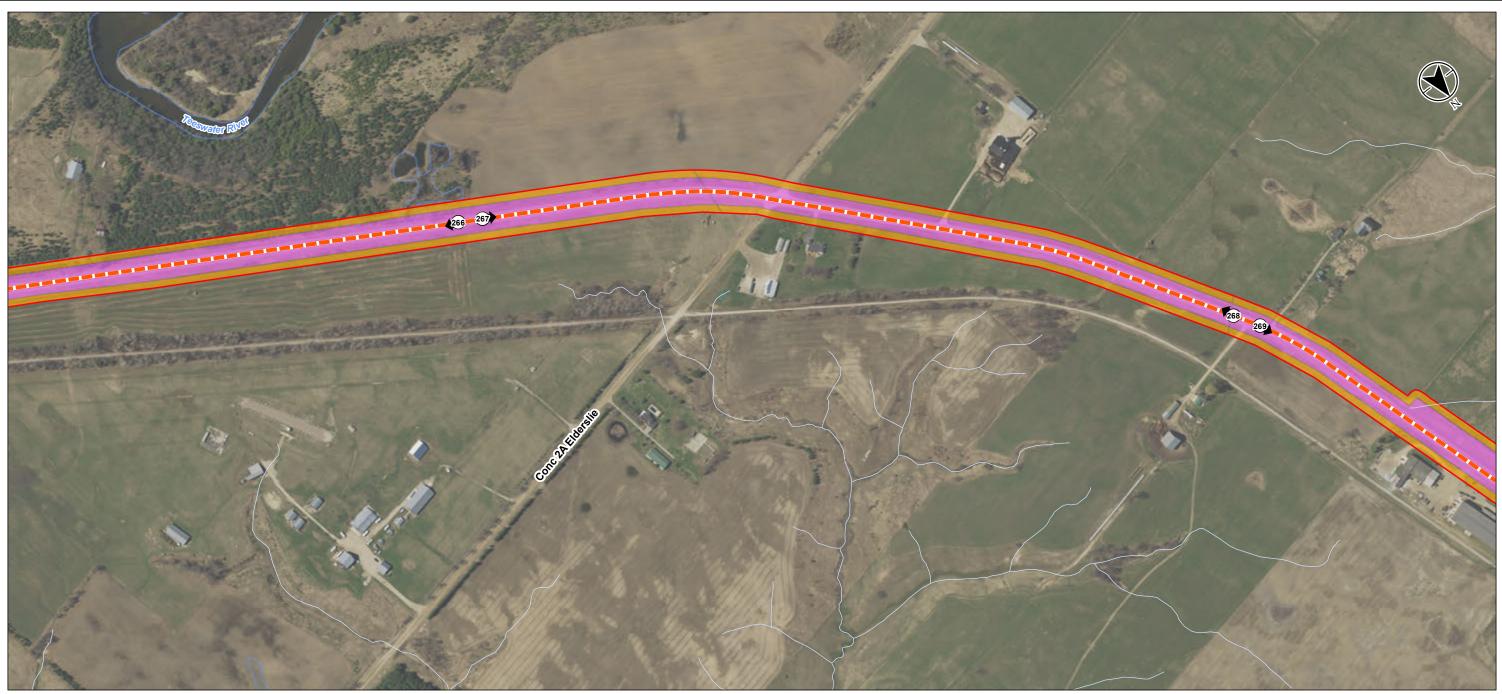


Project Location Counties Of Bruce, Grey and Huron

160950831 REVA Prepared by SPE on 2018-12-17 Technical Review by BCC on 2018-06-13

Client/Project EPCOR UTILITIES INC. NATURAL GAS SERVICE KINCARDINE STAGE 1 ARCHAEOLOGICAL ASSESSMENT Figure No.

5-60





1:5,000 (At original document size of 11x17)

Coordinate System: NAD 1983 UTM Zone 17N
 Base features praduced under license with the Ontario Ministry of Natural Resources and Forestry @ Queen's Printer for Ontario, 2018.
 Orthoimagery @ MNRF, 2015. Imagery Date, 2015.

claimer: Stantec assumes no responsibility for data supplied in electronic format. The recipient accepts full responsibility for verifying the accuracy and completeness of the data. The recipient releases Stantec, its officers, employees, consultants and agents, from any and all claims arising in any way from the content or provision of the data.

Filed: 2019-05-01, EB-2018-0263, OEB 15, Attachment 1, Page 61 of 78

200 💻 metres



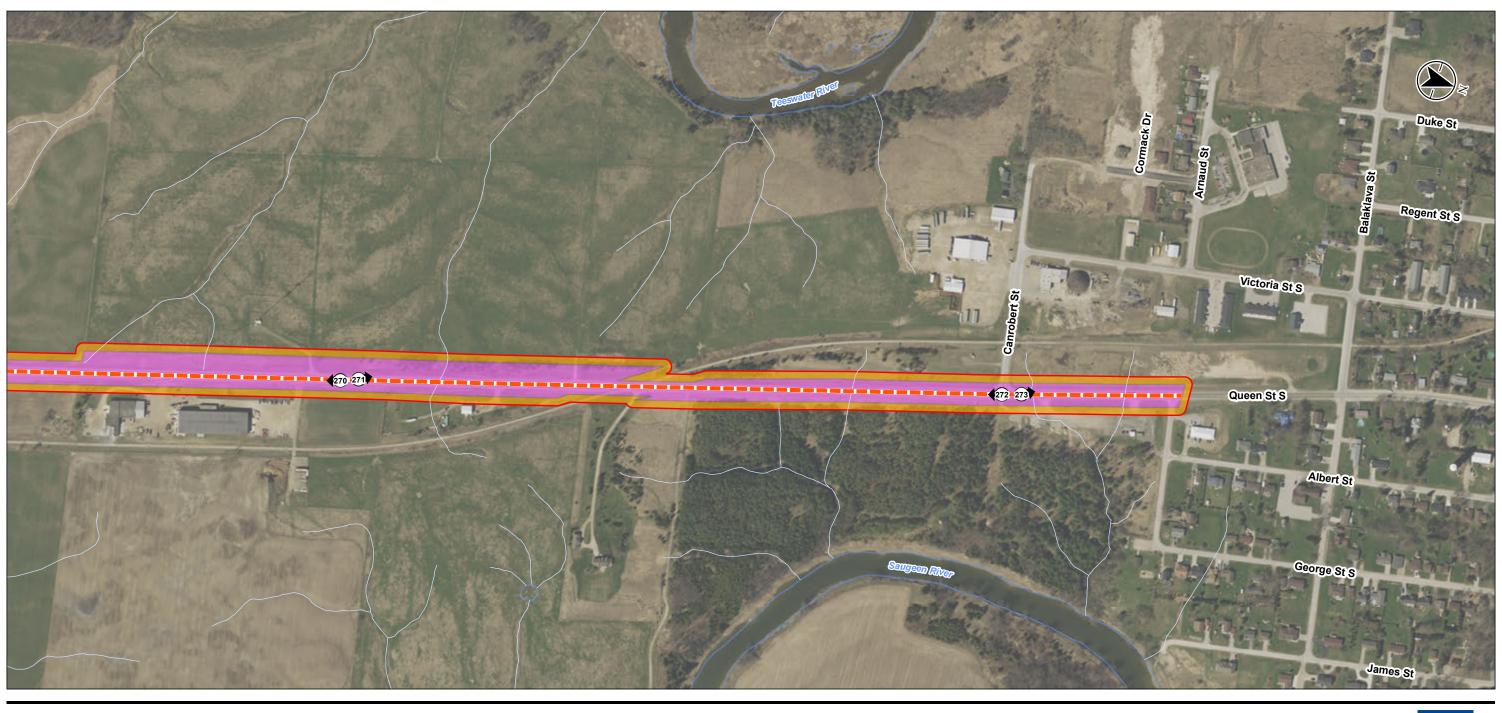
EPCOR

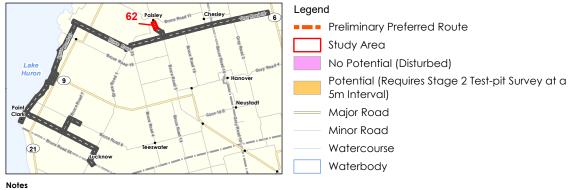
Project Location Counties Of Bruce, Grey and Huron

160950831 REVA Prepared by SPE on 2018-12-17 Technical Review by BCC on 2018-06-13

Client/Project EPCOR UTILITIES INC. NATURAL GAS SERVICE KINCARDINE STAGE 1 ARCHAEOLOGICAL ASSESSMENT Figure No.

5-61 Title





1:5,000 (At original document size of 11x17)

 Coordinate System: NAD 1983 UIM Zone 17N
 Base features produced under license with the Ontario Ministry of Natural Resources and Forestry © Queen's Printer for Ontario, 2018.
 Orthoimagery © MNRF, 2015. Imagery Date, 2015.

claimer: Stantec assumes no responsibility for data supplied in electronic format. The recipient accepts full responsibility for verifying the accuracy and completeness of the data. The recipient releases Stantec, its officers, employees, consultants and agents, from any and all claims arising in any way from the content or provision of the data.

Filed: 2019-05-01, EB-2018-0263, OEB 15, Attachment 1, Page 62 of 78

200 metres e of 11x17)

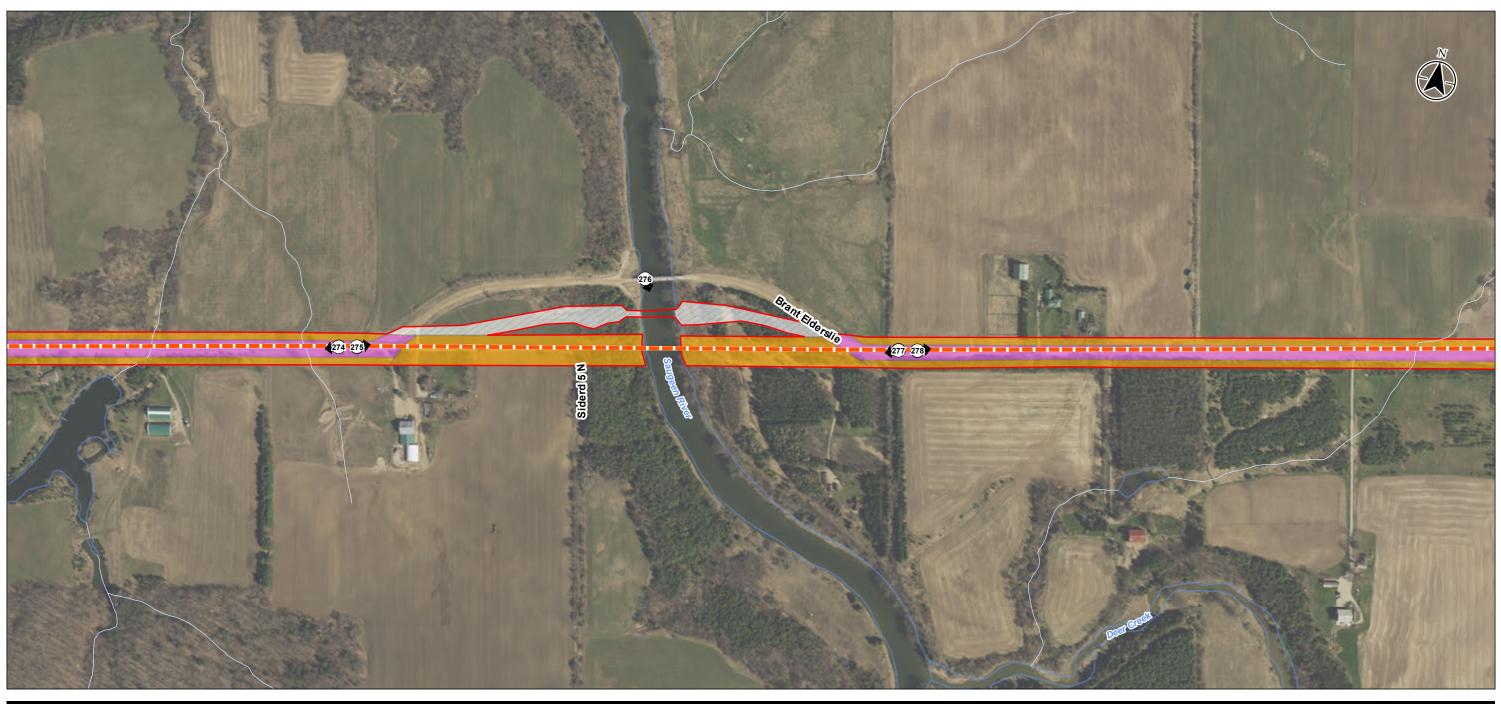




Project Location Counties Of Bruce, Grey and Huron 160950831 REVA Prepared by SPE on 2018-12-17 Technical Review by BCC on 2018-06-13

Client/Project EPCOR UTILITIES INC. NATURAL GAS SERVICE KINCARDINE STAGE 1 ARCHAEOLOGICAL ASSESSMENT Figure No.

5-62





- Preliminary Preferred Route
- Study Area
- No Potential (Disturbed)
- Potential (Requires Stage 2 Test-pit Survey at a 5m Interval)
- Previously Assessed (Amec Foster Wheeler
- 2017)
- Minor Road
- Watercourse
- Waterbody

Coordinate System: NAD 1983 UTM Zone 17N
 Bose features produced under license with the Ontario Ministry of Natural Resources and Forestry © Queen's Printer for Ontario, 2018.
 Orthoimagery © MNRF, 2015. Imagery Date, 2015.

mes no responsibility for data supplied in electronic format. The recipient accepts full responsibility for verifying the accuracy and completeness of the data. The recipient releases Stantec, its officers, employees, consultants and agents, from any and all claims arising in any way from the content or provision of the data. aimer: Stantec assu

Filed: 2019-05-01, EB-2018-0263, OEB 15, Attachment 1, Page 63 of 78

200 metres 1:5,000 (At original document size of 11x17)

0

_

100



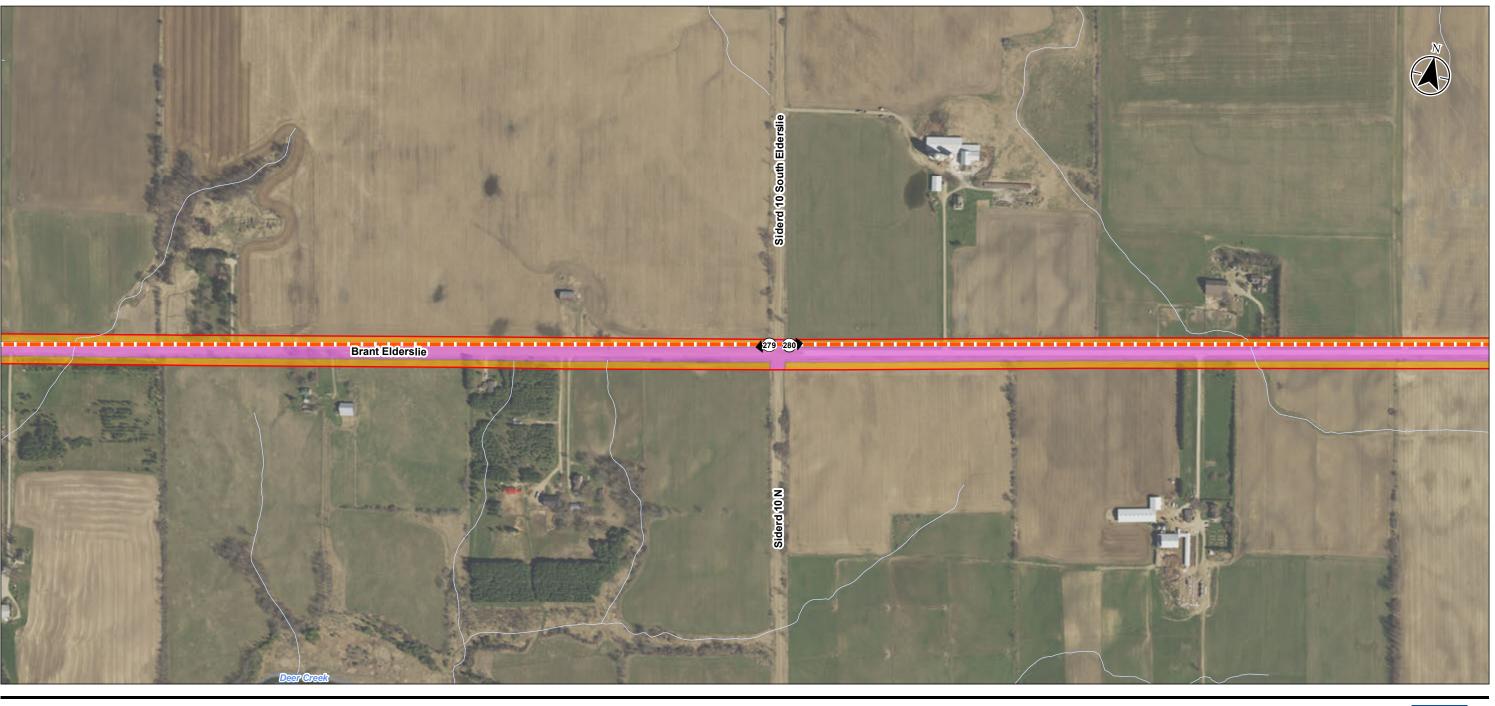


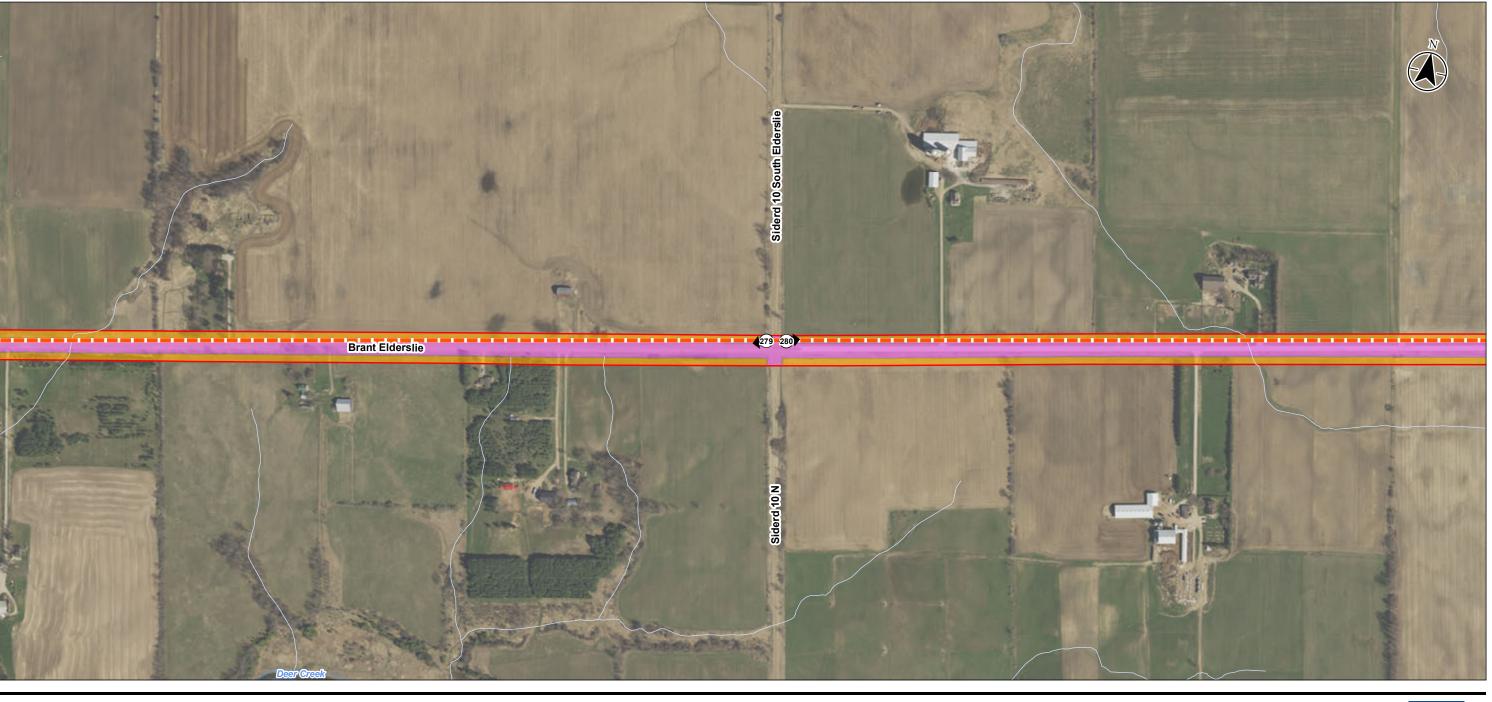
Project Location Counties Of Bruce, Grey and Huron

160950831 REVA Prepared by SPE on 2018-12-17 Technical Review by BCC on 2018-06-13

Client/Project EPCOR UTILITIES INC. NATURAL GAS SERVICE KINCARDINE STAGE 1 ARCHAEOLOGICAL ASSESSMENT Figure No.

5-63





Legend Preliminary Preferred Route Study Area No Potential (Disturbed) 5m Interval) Minor Road Watercourse Waterbody

Potential (Requires Stage 2 Test-pit Survey at a

0 100

1:5,000 (At original document size of 11x17)

Notes Coordinate System: NAD 1983 UTM Zone 17N
 Bose features produced under license with the Ontario Ministry of Natural Resources and Forestry © Queen's Printer for Ontario, 2018.
 Orthoimagery © MNRF, 2015. Imagery Date, 2015.

claimer: Stantec assumes no responsibility for data supplied in electronic format. The recipient accepts full responsibility for verifying the accuracy and completeness of the data. The recipient releases Stantec, its officers, employees, consultants and agents, from any and all claims arising in any way from the content or provision of the data.

Filed: 2019-05-01, EB-2018-0263, OEB 15, Attachment 1, Page 64 of 78

200 metres





Project Location Counties Of Bruce, Grey and Huron

160950831 REVA Prepared by SPE on 2018-12-17 Technical Review by BCC on 2018-06-13

Client/Project EPCOR UTILITIES INC. NATURAL GAS SERVICE KINCARDINE STAGE 1 ARCHAEOLOGICAL ASSESSMENT Figure No.

5-64 Title







- Potential (Requires Stage 2 Test-pit Survey at a

1:5,000 (At original document size of 11x17)

Coordinate System: NAD 1983 UTM Zone 17N
 Bose features produced under license with the Ontario Ministry of Natural Resources and Forestry © Queen's Printer for Ontario, 2018.
 Orthoimagery © MNRF, 2015. Imagery Date, 2015.

claimer: Stantec assumes no responsibility for data supplied in electronic format. The recipient accepts full responsibility for verifying the accuracy and completeness of the data. The recipient releases Stantec, its officers, employees, consultants and agents, from any and all claims arising in any way from the content or provision of the data.

Filed: 2019-05-01, EB-2018-0263, OEB 15, Attachment 1, Page 65 of 78

200 metres



EPCOR

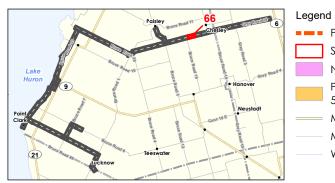
Project Location Counties Of Bruce, Grey and Huron

160950831 REVA Prepared by SPE on 2018-12-17 Technical Review by BCC on 2018-06-13

Client/Project EPCOR UTILITIES INC. NATURAL GAS SERVICE KINCARDINE STAGE 1 ARCHAEOLOGICAL ASSESSMENT Figure No.

5-65





- Preliminary Preferred Route
- Study Area
- No Potential (Disturbed)
- Potential (Requires Stage 2 Test-pit Survey at a
- 5m Interval)
- Major Road
- Minor Road
- Watercourse

0 100 _

1:5,000 (At original document size of 11x17)

Notes Coordinate System: NAD 1983 UTM Zone 17N
 Base features praduced under license with the Ontario Ministry of Natural Resources and Forestry @ Queen's Printer for Ontario, 2018.
 Orthoimagery @ MNRF, 2015. Imagery Date, 2015.

claimer: Stantec assumes no responsibility for data supplied in electronic format. The recipient accepts full responsibility for verifying the accuracy and completeness of the data. The recipient releases Stantec, its officers, employees, consultants and agents, from any and all claims arising in any way from the content or provision of the data.

Filed: 2019-05-01, EB-2018-0263, OEB 15, Attachment 1, Page 66 of 78

200 metres



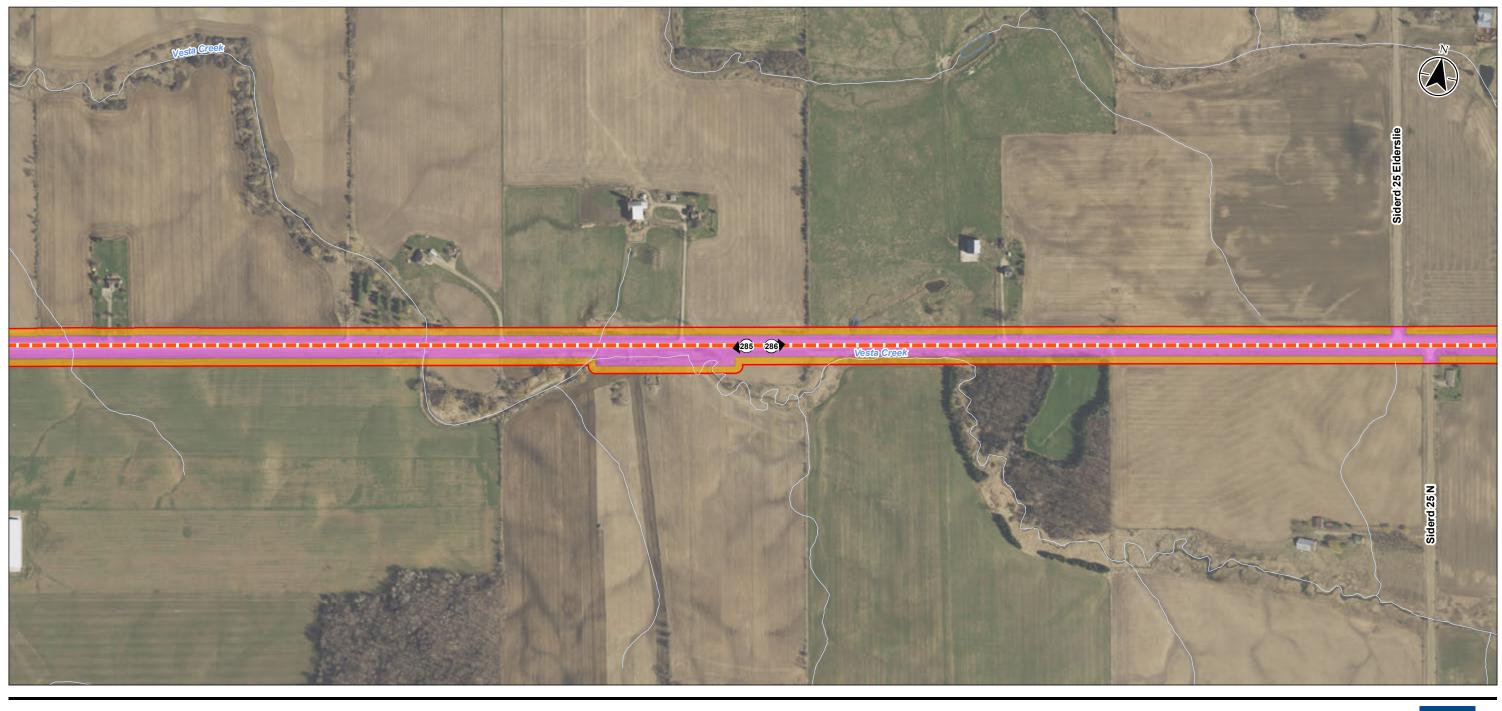
EPCOR

Project Location Counties Of Bruce, Grey and Huron

160950831 REVA Prepared by SPE on 2018-12-17 Technical Review by BCC on 2018-06-13

Client/Project EPCOR UTILITIES INC. NATURAL GAS SERVICE KINCARDINE STAGE 1 ARCHAEOLOGICAL ASSESSMENT Figure No.

5-66





1:5,000 (At original document size of 11x17)

Notes Coordinate System: NAD 1983 UTM Zone 17N
 Base features praduced under license with the Ontario Ministry of Natural Resources and Forestry @ Queen's Printer for Ontario, 2018.
 Orthoimagery @ MNRF, 2015. Imagery Date, 2015.

aimer: Stantec assumes no responsibility for data supplied in electronic format. The recipient accepts full responsibility for verifying the accuracy and completeness of the data. The recipient releases Stantec, its officers, employees, consultants and agents, from any and all claims arising in any way from the content or provision of the data.

Filed: 2019-05-01, EB-2018-0263, OEB 15, Attachment 1, Page 67 of 78

200 metres



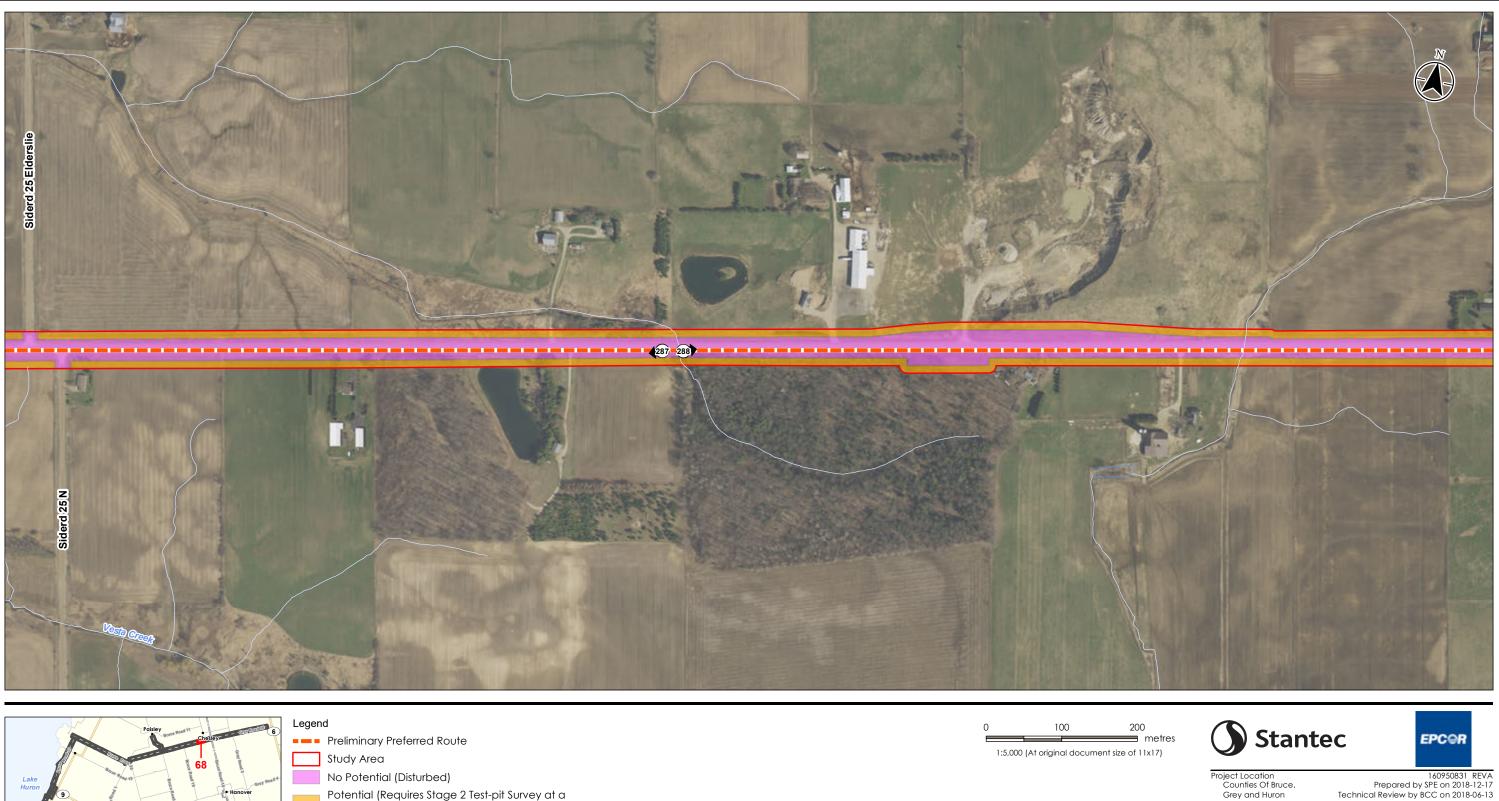
EPCOR

Project Location Counties Of Bruce, Grey and Huron

160950831 REVA Prepared by SPE on 2018-12-17 Technical Review by BCC on 2018-06-13

Client/Project EPCOR UTILITIES INC. NATURAL GAS SERVICE KINCARDINE STAGE 1 ARCHAEOLOGICAL ASSESSMENT Figure No.

5-67



Notes Coordinate System: NAD 1983 UTM Zone 17N
 Base features praduced under license with the Ontario Ministry of Natural Resources and Forestry @ Queen's Printer for Ontario, 2018.
 Orthoimagery @ MNRF, 2015. Imagery Date, 2015.

- Potential (Requires Stage 2 Test-pit Survey at a
- 5m Interval)
- Major Road
- Minor Road
- Watercourse
- Waterbody

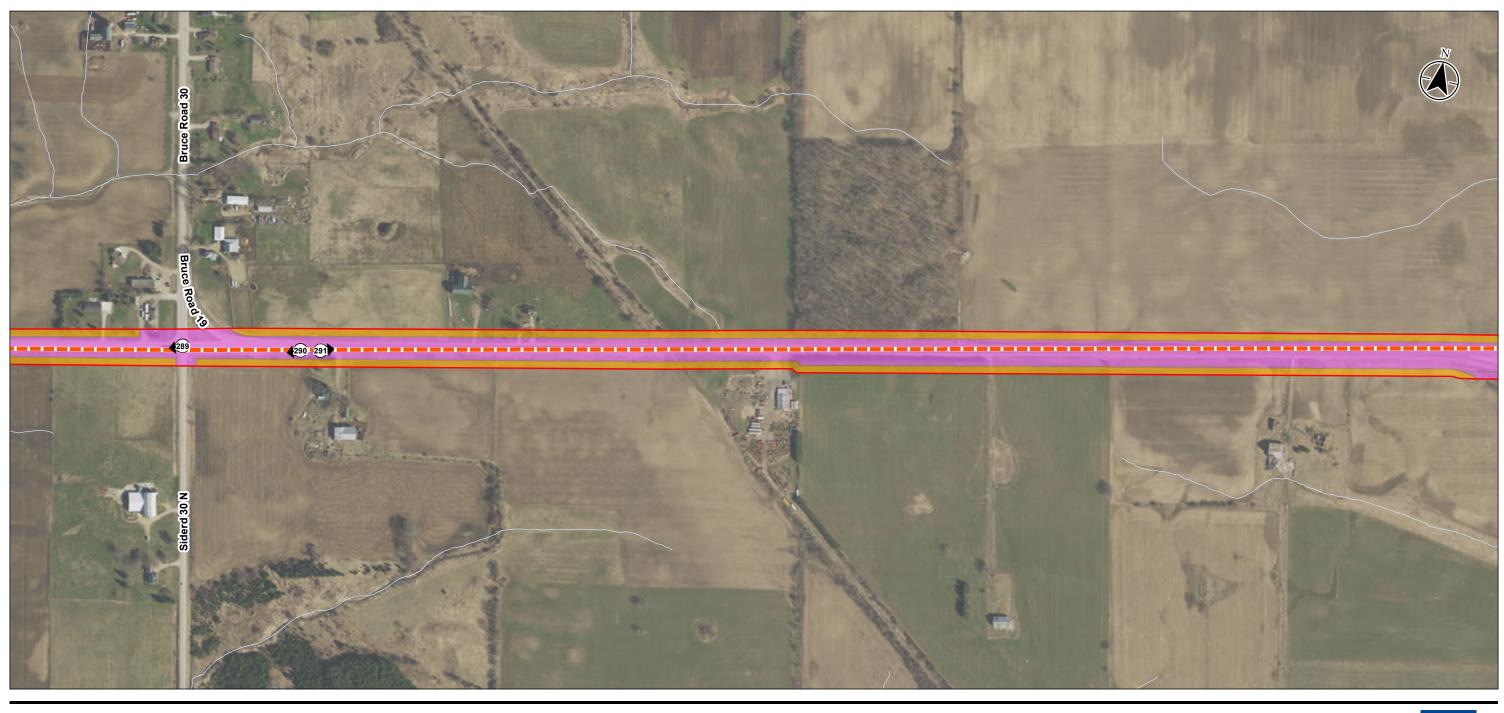
claimer: Stantec assumes no responsibility for data supplied in electronic format. The recipient accepts full responsibility for verifying the accuracy and completeness of the data. The recipient releases Stantec, its officers, employees, consultants and agents, from any and all claims arising in any way from the content or provision of the data.

Filed: 2019-05-01, EB-2018-0263, OEB 15, Attachment 1, Page 68 of 78

Project Location Counties Of Bruce, Grey and Huron

Client/Project EPCOR UTILITIES INC. NATURAL GAS SERVICE KINCARDINE STAGE 1 ARCHAEOLOGICAL ASSESSMENT Figure No.

5-68





- Preliminary Preferred Route
- Study Area
- No Potential (Disturbed)
- Potential (Requires Stage 2 Test-pit Survey at a
- 5m Interval)
- Major Road
- Minor Road
- Watercourse

0 100

1:5,000 (At original document size of 11x17)

 Notes

 1. Coordinate System: NAD 1983 UTM Zone 17N

 2. Base features produced under license with the Ontario Ministry of Natural Resources and Forestry @ Queen's Printer for Ontario, 2018.

 3. Orthoimagery @ MNRF, 2015. Imagery Date, 2015.

Disclaimer: Stantec assumes no responsibility for data supplied in electronic format. The recipient accepts full responsibility for verifying the accuracy and completeness of the data. The recipient releases Stantec, its officers, employees, consultants and agents, from any and all claims arising in any way from the content or provision of the data.

Filed: 2019-05-01, EB-2018-0263, OEB 15, Attachment 1, Page 69 of 78

200 metres e of 11x17)





Project Location Counties Of Bruce, Grey and Huron 160950831 REVA Prepared by SPE on 2018-12-17 Technical Review by BCC on 2018-06-13

Client/Project EPCOR UTILITIES INC. NATURAL GAS SERVICE KINCARDINE STAGE 1 ARCHAEOLOGICAL ASSESSMENT Figure No.

5-69





- Preliminary Preferred Route
- Study Area
- No Potential (Disturbed)
- Potential (Requires Stage 2 Test-pit Survey at a
- 5m Interval)
- Major Road
- Minor Road
- Watercourse

1:5,000 (At original document size of 11x17)

Notes Coordinate System: NAD 1983 UTM Zone 17N
 Base features praduced under license with the Ontario Ministry of Natural Resources and Forestry @ Queen's Printer for Ontario, 2018.
 Orthoimagery @ MNRF, 2015. Imagery Date, 2015.

laimer: Stantec assumes no responsibility for data supplied in electronic format. The recipient accepts full responsibility for verifying the accuracy and completeness of the data. The recipient releases Stantec, its officers, employees, consultants and agents, from any and all claims arising in any way from the content or provision of the data.

Filed: 2019-05-01, EB-2018-0263, OEB 15, Attachment 1, Page 70 of 78

200 metres



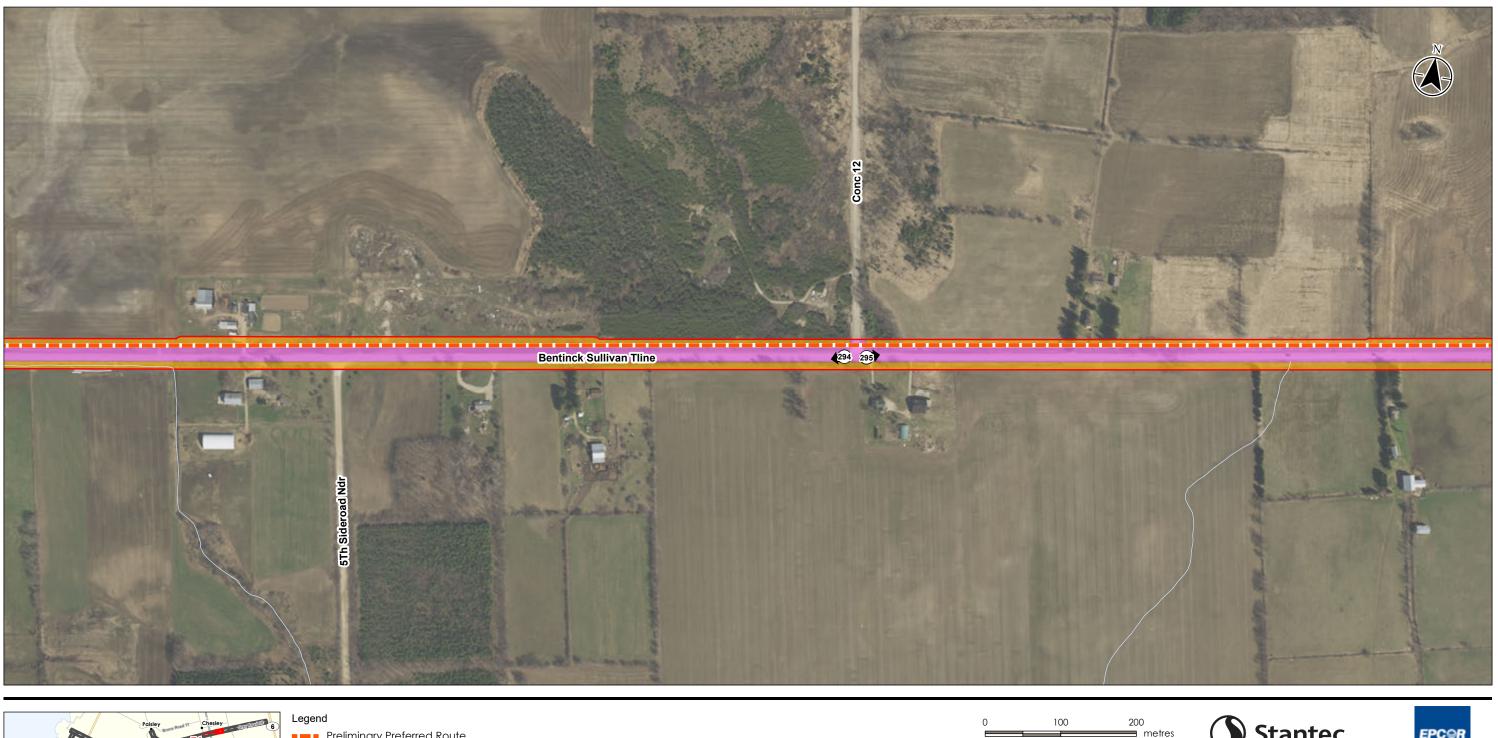
EPCOR

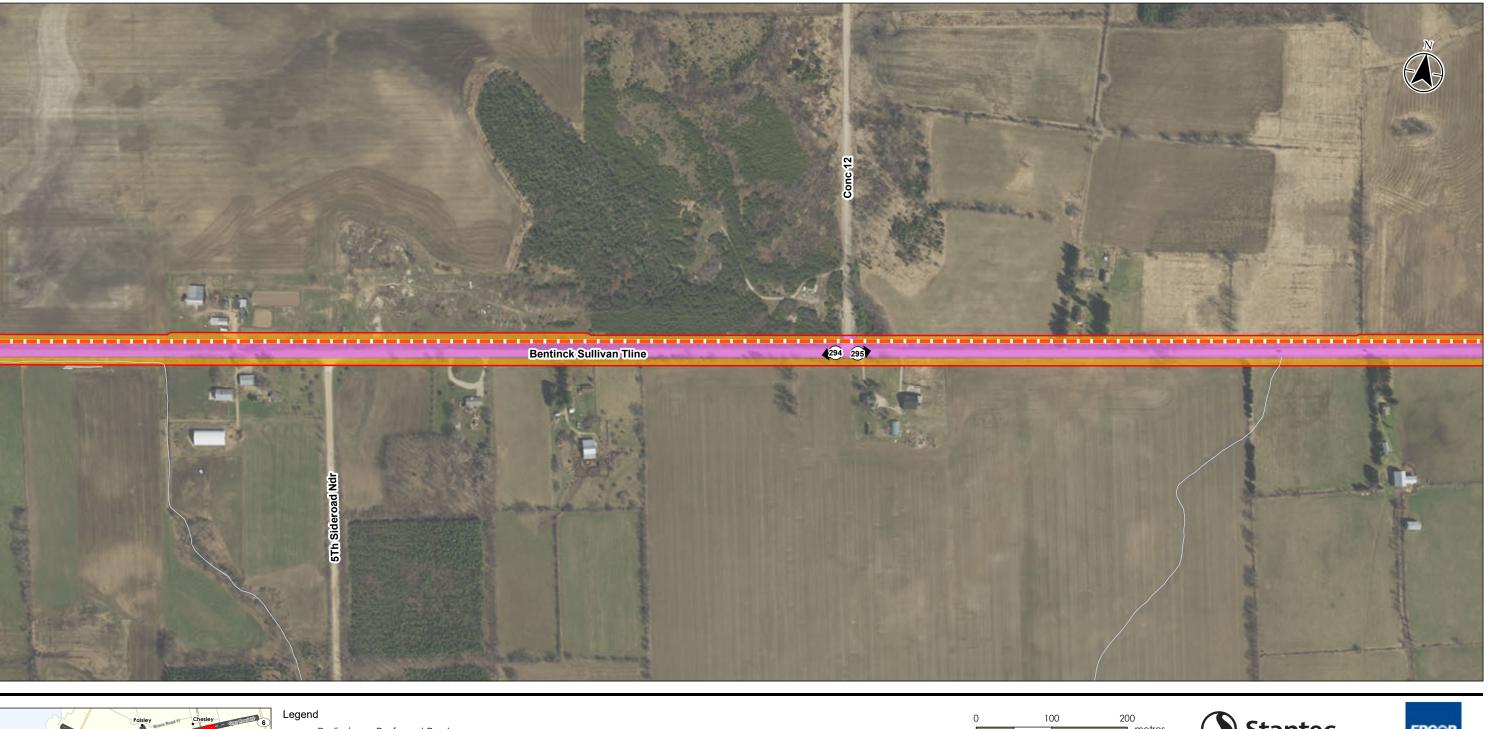
Project Location Counties Of Bruce, Grey and Huron

160950831 REVA Prepared by SPE on 2018-12-17 Technical Review by BCC on 2018-06-13

Client/Project EPCOR UTILITIES INC. NATURAL GAS SERVICE KINCARDINE STAGE 1 ARCHAEOLOGICAL ASSESSMENT Figure No.

5-70







- Preliminary Preferred Route
- Study Area
- No Potential (Disturbed)
- Potential (Requires Stage 2 Test-pit Survey at a
- 5m Interval)
- Minor Road
- Watercourse

_

1:5,000 (At original document size of 11x17)

Notes Coordinate System: NAD 1983 UTM Zone 17N
 Base features praduced under license with the Ontario Ministry of Natural Resources and Forestry @ Queen's Printer for Ontario, 2018.
 Orthoimagery @ MNRF, 2015. Imagery Date, 2015.

claimer: Stantec assumes no responsibility for data supplied in electronic format. The recipient accepts full responsibility for verifying the accuracy and completeness of the data. The recipient releases Stantec, its officers, employees, consultants and agents, from any and all claims arising in any way from the content or provision of the data.

Filed: 2019-05-01, EB-2018-0263, OEB 15, Attachment 1, Page 71 of 78



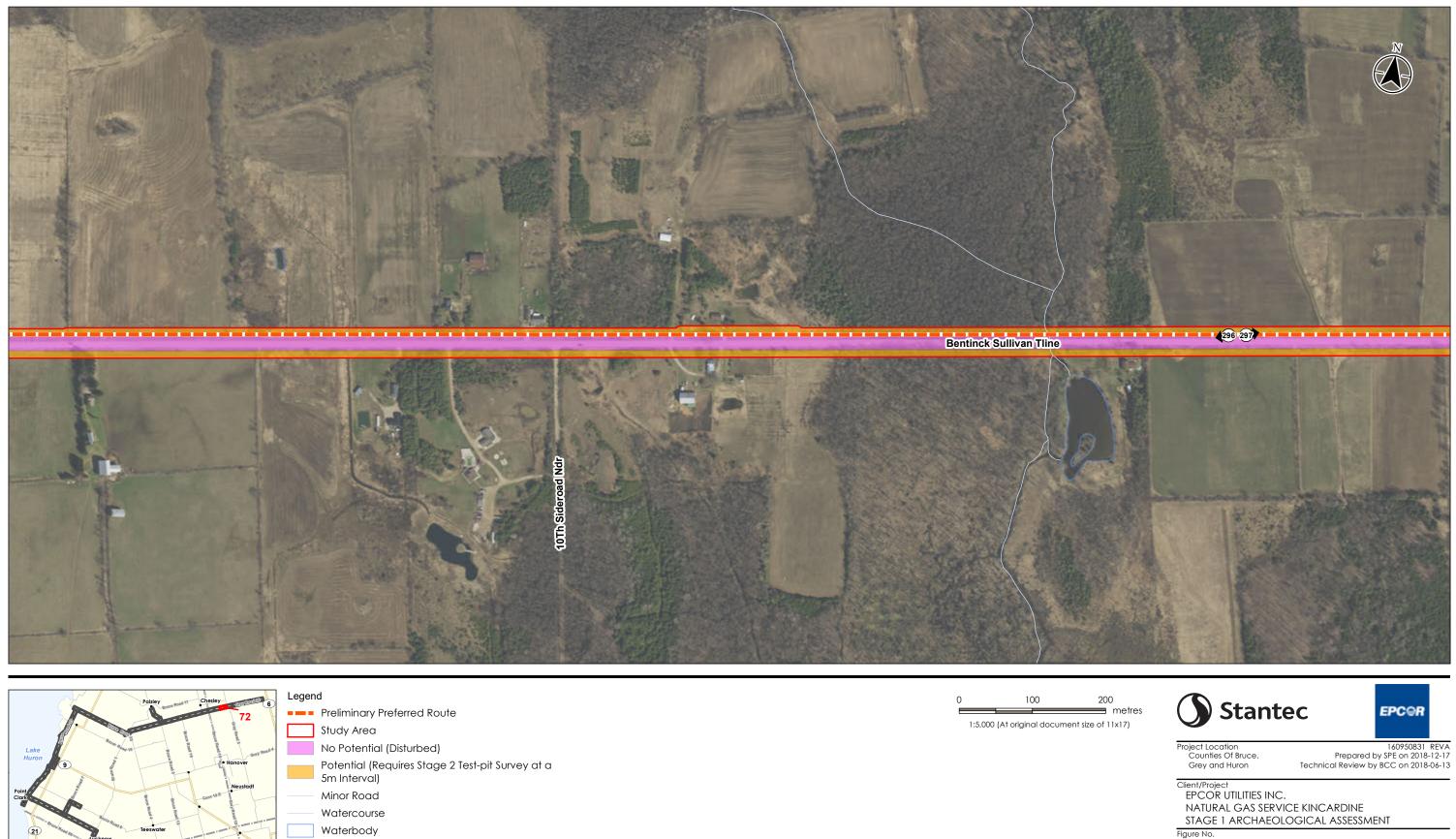


Project Location Counties Of Bruce, Grey and Huron

160950831 REVA Prepared by SPE on 2018-12-17 Technical Review by BCC on 2018-06-13

Client/Project EPCOR UTILITIES INC. NATURAL GAS SERVICE KINCARDINE STAGE 1 ARCHAEOLOGICAL ASSESSMENT Figure No.

5-71 Title

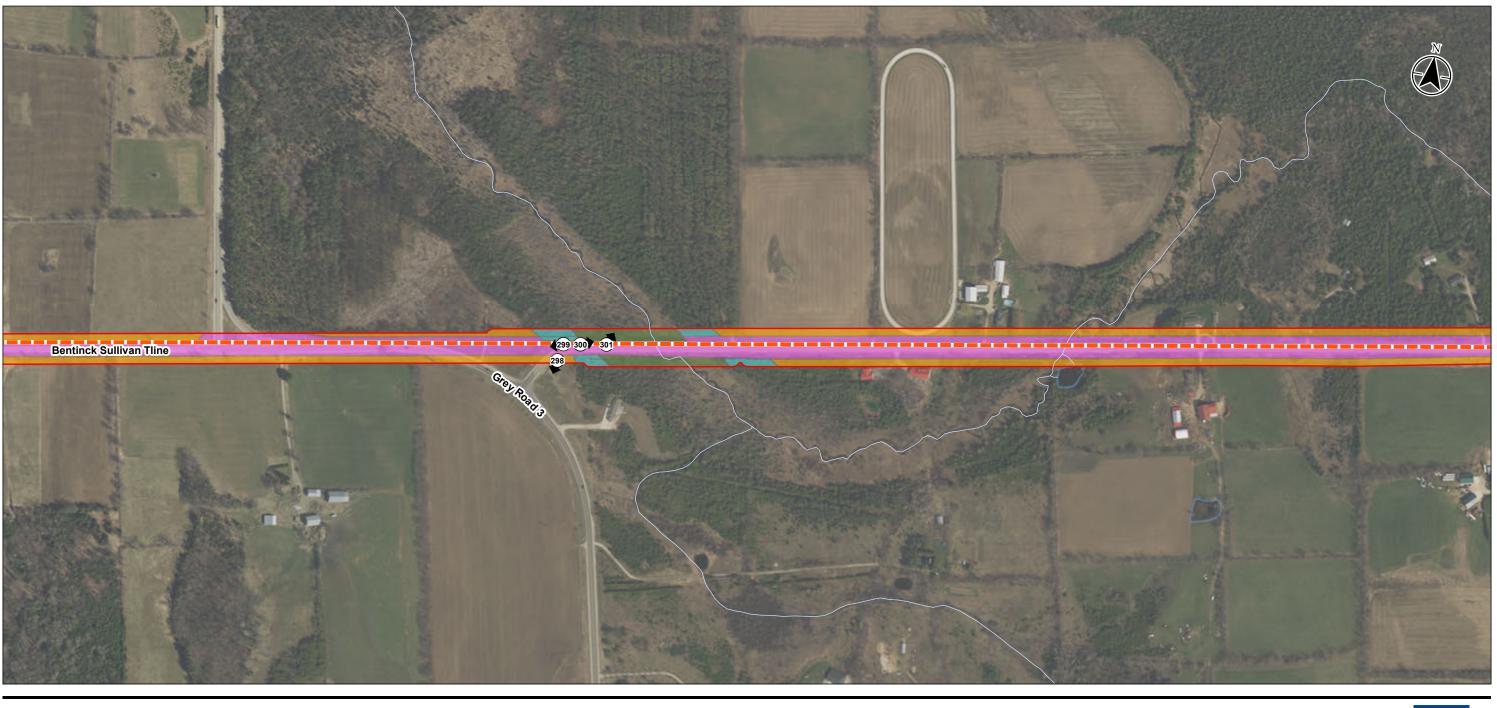


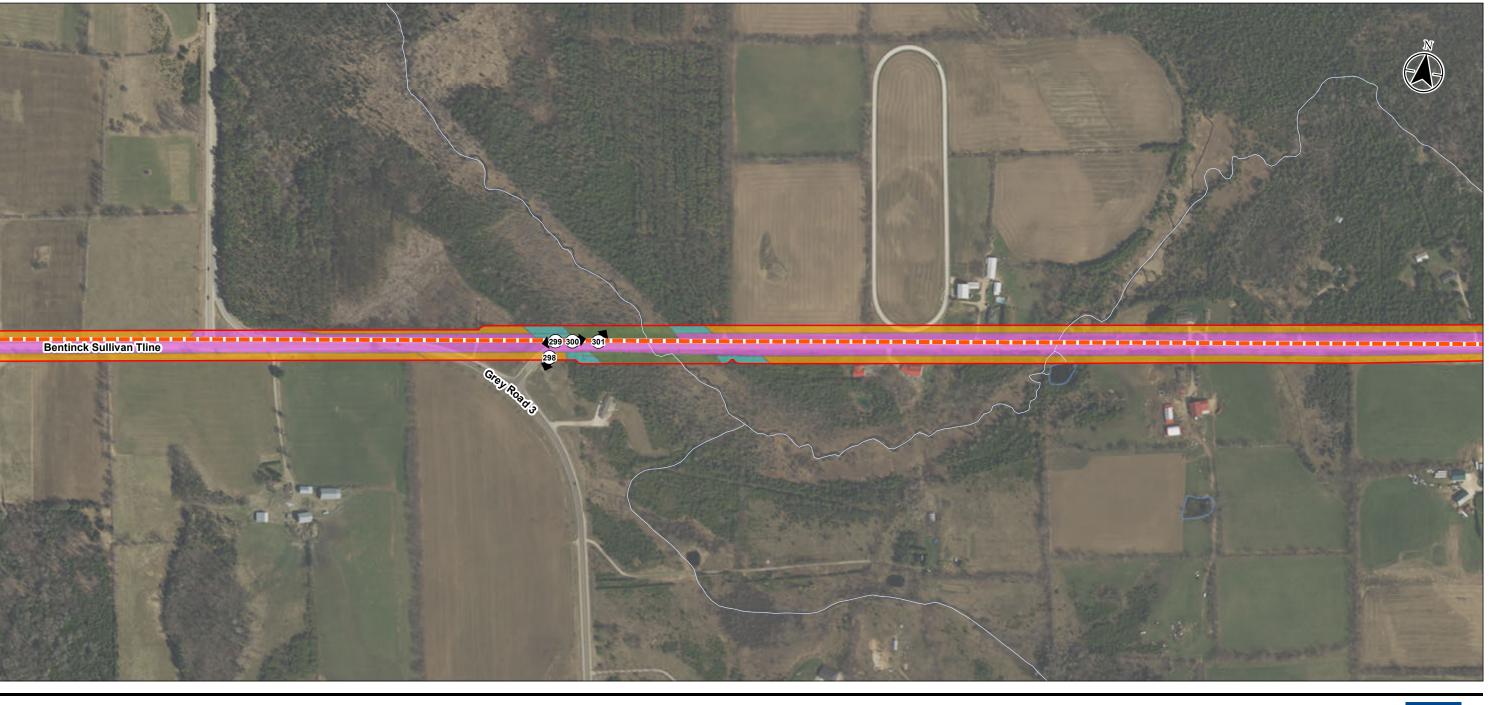
Notes Coordinate System: NAD 1983 UTM Zone 17N
 Base features produced under license with the Ontario Ministry of Natural Resources and Forestry @ Queen's Printer for Ontario, 2018.
 Orthoimagery @ MNRF, 2015. Imagery Date, 2015.

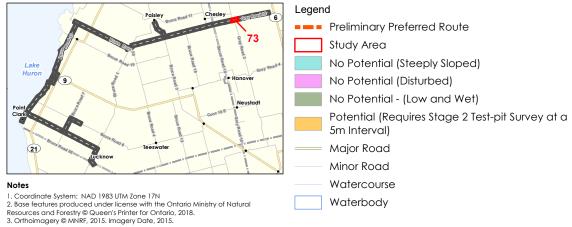
isclaimer: Stantec assumes no responsibility for data supplied in electronic format. The recipient accepts full responsibility for verifying the accuracy and completeness of the data. The recipient releases Stantec, its officers, employees, consultants and agents, from any and all claims arising in any way from the content or provision of the data.

Filed: 2019-05-01, EB-2018-0263, OEB 15, Attachment 1, Page 72 of 78

5-72 Title







1:5,000 (At original document size of 11x17)

laimer: Stantec assumes no responsibility for data supplied in electronic format. The recipient accepts full responsibility for verifying the accuracy and completeness of the data. The recipient releases Stantec, its officers, employees, consultants and agents, from any and all claims arising in any way from the content or provision of the data.

Filed: 2019-05-01, EB-2018-0263, OEB 15, Attachment 1, Page 73 of 78

200 💻 metres



EPCOR

Project Location Counties Of Bruce, Grey and Huron

160950831 REVA Prepared by SPE on 2018-12-17 Technical Review by BCC on 2018-06-13

Client/Project EPCOR UTILITIES INC. NATURAL GAS SERVICE KINCARDINE STAGE 1 ARCHAEOLOGICAL ASSESSMENT Figure No.

5-73 Title





1:5,000 (At original document size of 11x17)

Coordinate System: NAD 1983 UTM Zone 17N
 Base features praduced under license with the Ontario Ministry of Natural Resources and Forestry @ Queen's Printer for Ontario, 2018.
 Orthoimagery @ MNRF, 2015. Imagery Date, 2015.

laimer: Stantec assumes no responsibility for data supplied in electronic format. The recipient accepts full responsibility for verifying the accuracy and completeness of the data. The recipient releases Stantec, its officers, employees, consultants and agents, from any and all claims arising in any way from the content or provision of the data.

Filed: 2019-05-01, EB-2018-0263, OEB 15, Attachment 1, Page 74 of 78

200 🔲 metres



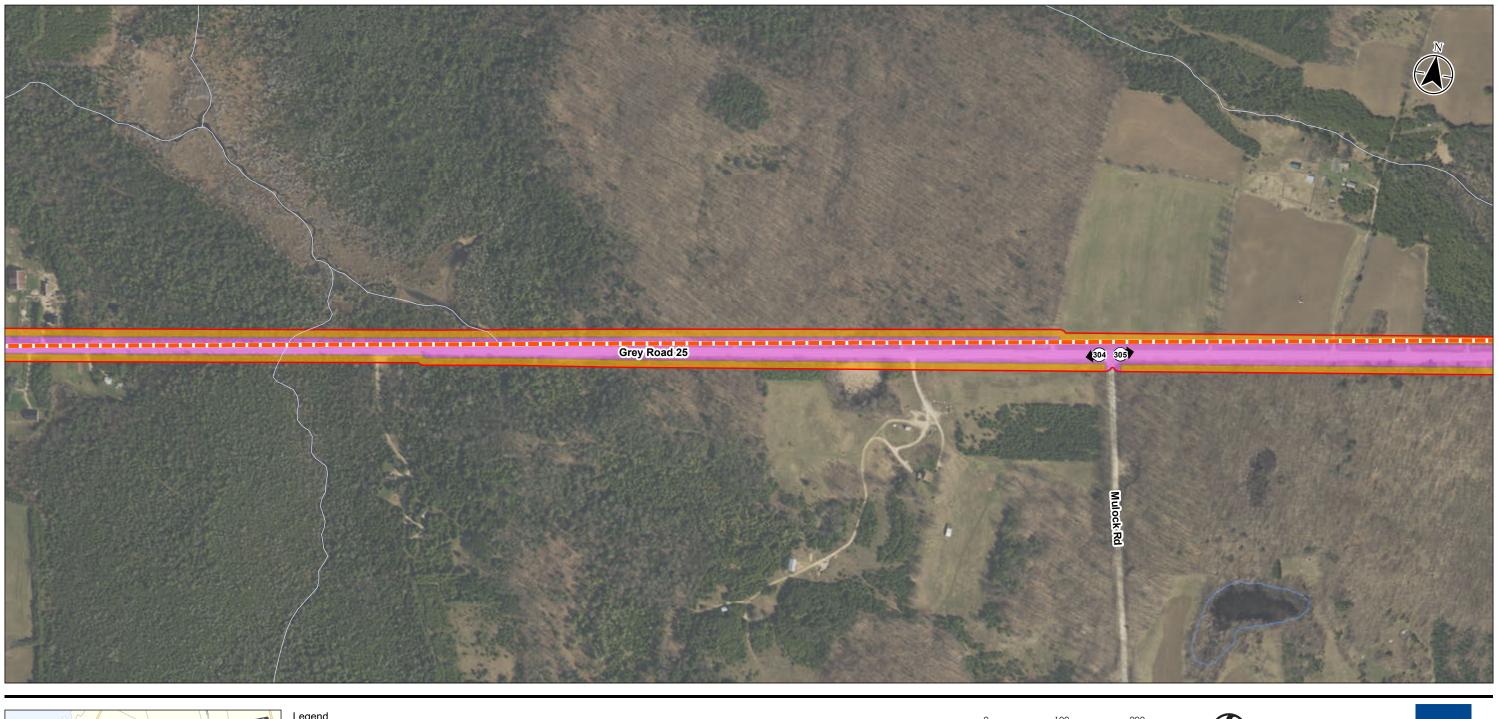
EPCOR

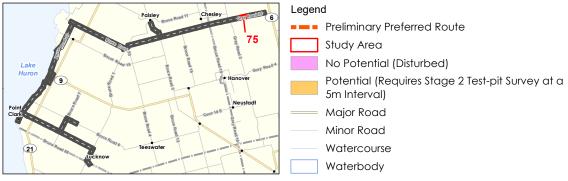
Project Location Counties Of Bruce, Grey and Huron

160950831 REVA Prepared by SPE on 2018-12-17 Technical Review by BCC on 2018-06-13

Client/Project EPCOR UTILITIES INC. NATURAL GAS SERVICE KINCARDINE STAGE 1 ARCHAEOLOGICAL ASSESSMENT Figure No.

5-74





1:5,000 (At original document size of 11x17)

Notes Coordinate System: NAD 1983 UTM Zone 17N
 Bose features produced under license with the Ontario Ministry of Natural Resources and Forestry © Queen's Printer for Ontario, 2018.
 Orthoimagery © MNRF, 2015. Imagery Date, 2015.

isclaimer: Stantec assumes no responsibility for data supplied in electronic format. The recipient accepts full responsibility for verifying the accuracy and completeness of the data. The recipient releases Stantec, its officers, employees, consultants and agents, from any and all claims arising in any way from the content or provision of the data.

Filed: 2019-05-01, EB-2018-0263, OEB 15, Attachment 1, Page 75 of 78

200 💻 metres



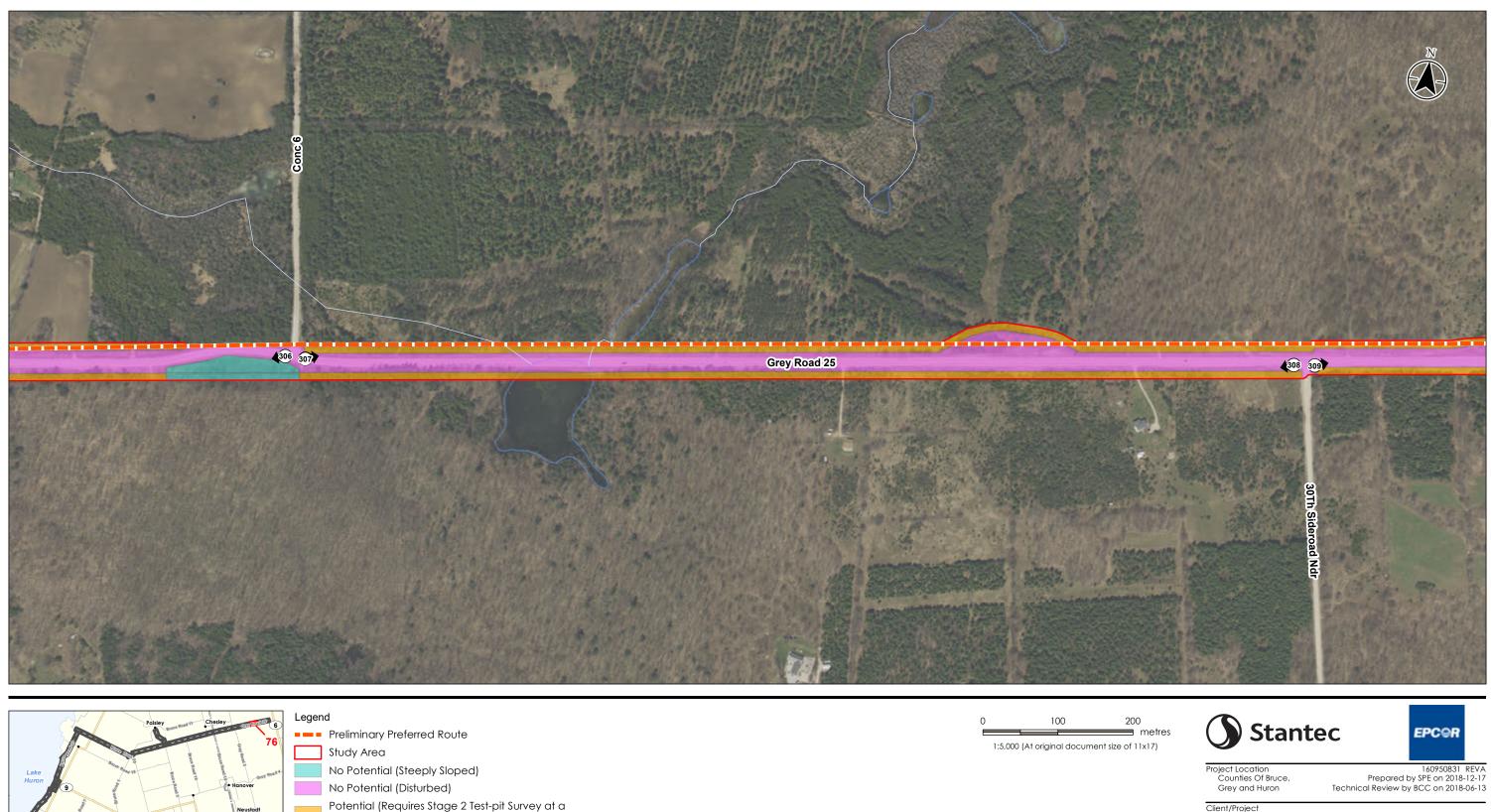
EPCOR

Project Location Counties Of Bruce, Grey and Huron

160950831 REVA Prepared by SPE on 2018-12-17 Technical Review by BCC on 2018-06-13

Client/Project EPCOR UTILITIES INC. NATURAL GAS SERVICE KINCARDINE STAGE 1 ARCHAEOLOGICAL ASSESSMENT Figure No.

5-75 Title





- Coordinate System: NAD 1983 UTM Zone 17N
 Base features praduced under license with the Ontario Ministry of Natural Resources and Forestry @ Queen's Printer for Ontario, 2018.
 Orthoimagery @ MNRF, 2015. Imagery Date, 2015.

laimer: Stantec assumes no responsibility for data supplied in electronic format. The recipient accepts full responsibility for verifying the accuracy and completeness of the data. The recipient releases Stantec, its officers, employees, consultants and agents, from any and all claims arising in any way from the content or provision of the data.

Filed: 2019-05-01, EB-2018-0263, OEB 15, Attachment 1, Page 76 of 78

Client/Project EPCOR UTILITIES INC. NATURAL GAS SERVICE KINCARDINE STAGE 1 ARCHAEOLOGICAL ASSESSMENT Figure No.

5-76 Title



- Preliminary Preferred Route
- Study Area
- No Potential (Disturbed)
- Potential (Requires Stage 2 Test-pit Survey at a
- 5m Interval)
- Major Road
- Minor Road
- Waterbody

0 100

1:5,000 (At original document size of 11x17)

 Notes

 1. Coordinate System: NAD 1983 UTM Zone 17N

 2. Base features produced under license with the Ontario Ministry of Natural Resources and Forestry @ Queen's Printer for Ontario, 2018.

 3. Orthoimagery @ MNRF, 2015. Imagery Date, 2015.

Filed: 2019-05-01, EB-2018-0263, OEB 15, Attachment 1, Page 77 of 78

200 metres e of 11x17)

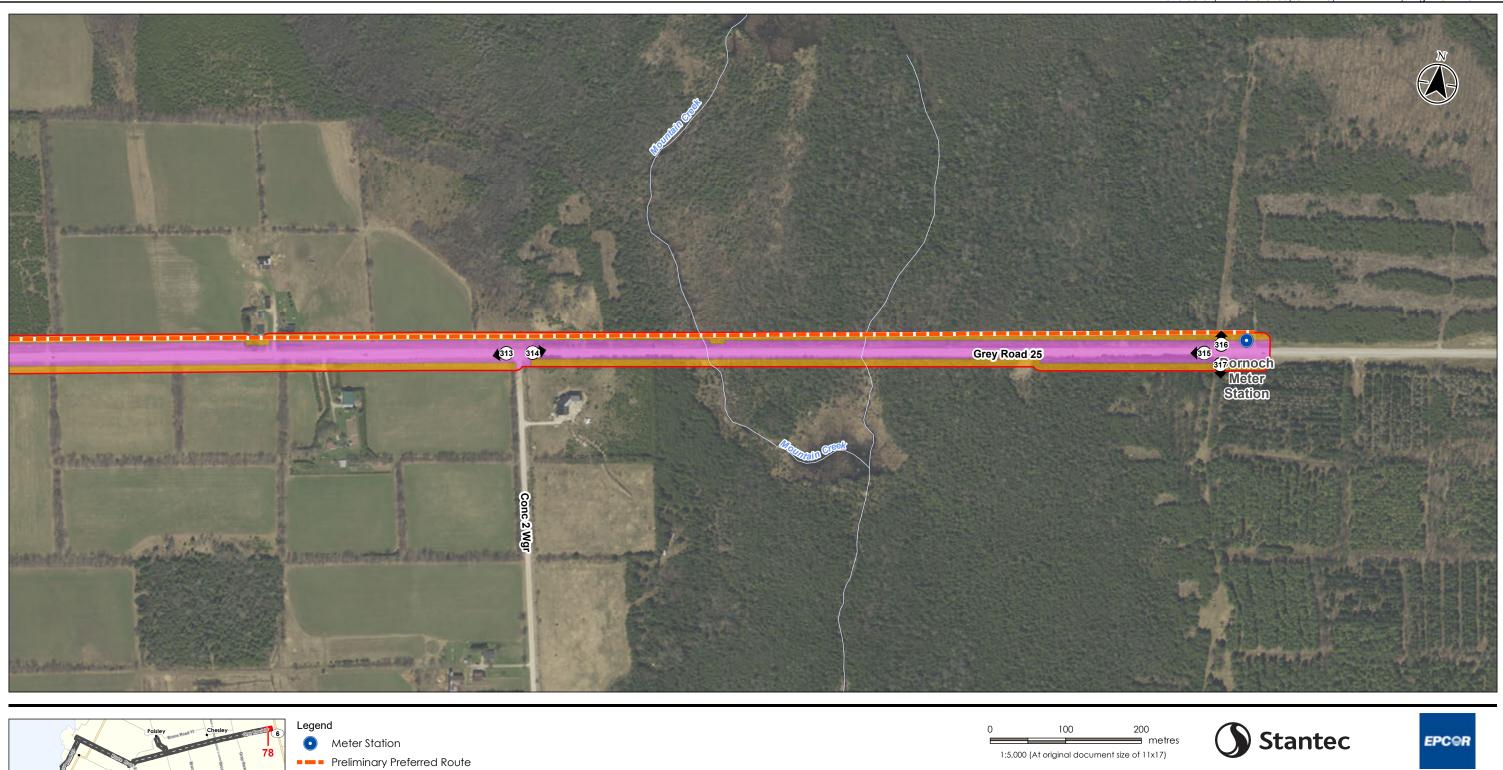


EPC®R

Project Location Counties Of Bruce, Grey and Huron 160950831 REVA Prepared by SPE on 2018-12-17 Technical Review by BCC on 2018-06-13

Client/Project EPCOR UTILITIES INC. NATURAL GAS SERVICE KINCARDINE STAGE 1 ARCHAEOLOGICAL ASSESSMENT Figure No.

5-77 Title





Potential (Requires Stage 2 Test-pit Survey at a

Coordinate System: NAD 1983 UTM Zone 17N
 Base features praduced under license with the Ontario Ministry of Natural Resources and Forestry @ Queen's Printer for Ontario, 2018.
 Orthoimagery @ MNRF, 2015. Imagery Date, 2015.

Filed: 2019-05-01, EB-2018-0263, OEB 15, Attachment 1, Page 78 of 78

Project Location Counties Of Bruce, Grey and Huron

160950831 REVA Prepared by SPE on 2018-12-17 Technical Review by BCC on 2018-06-13

Client/Project EPCOR UTILITIES INC. NATURAL GAS SERVICE KINCARDINE STAGE 1 ARCHAEOLOGICAL ASSESSMENT Figure No.

5-78