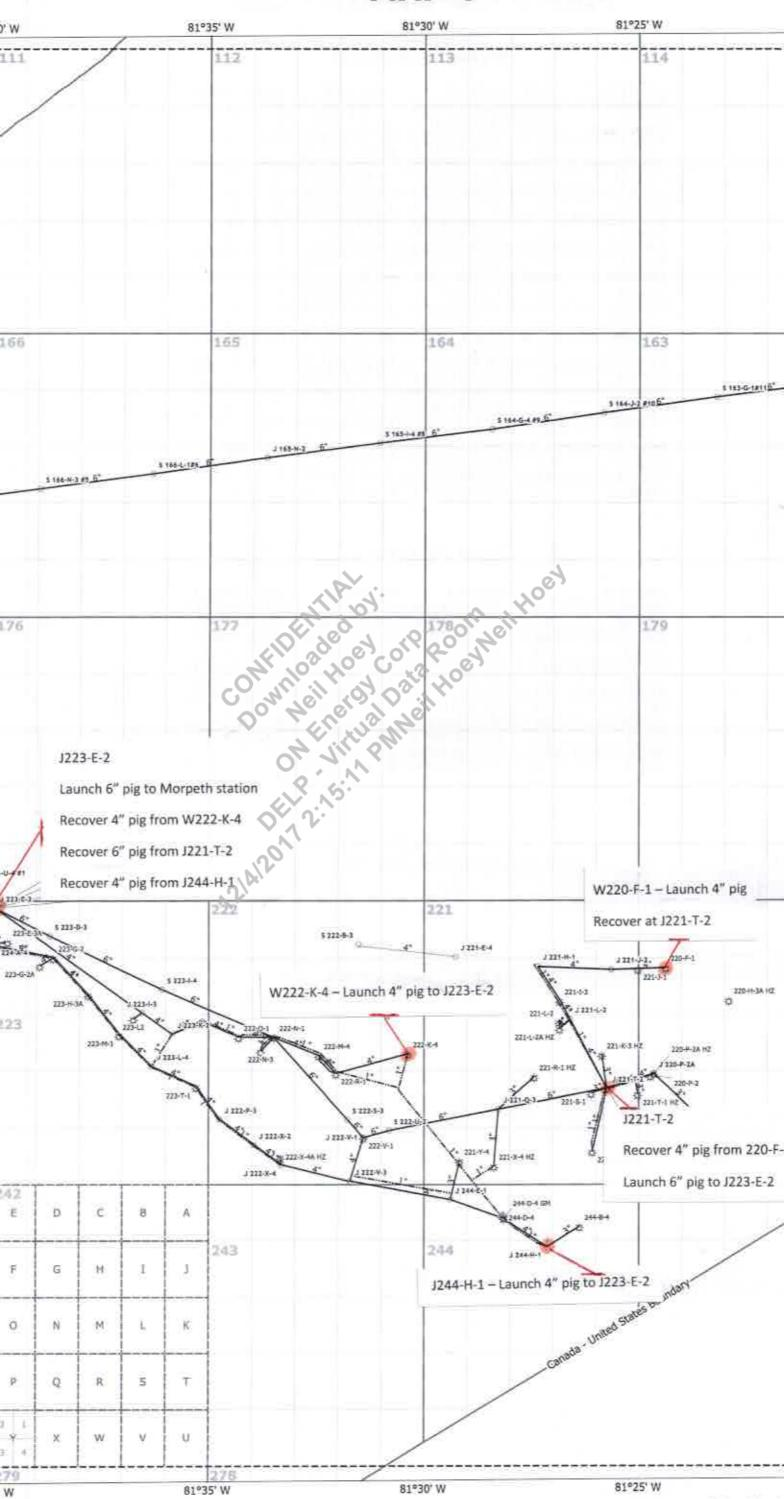
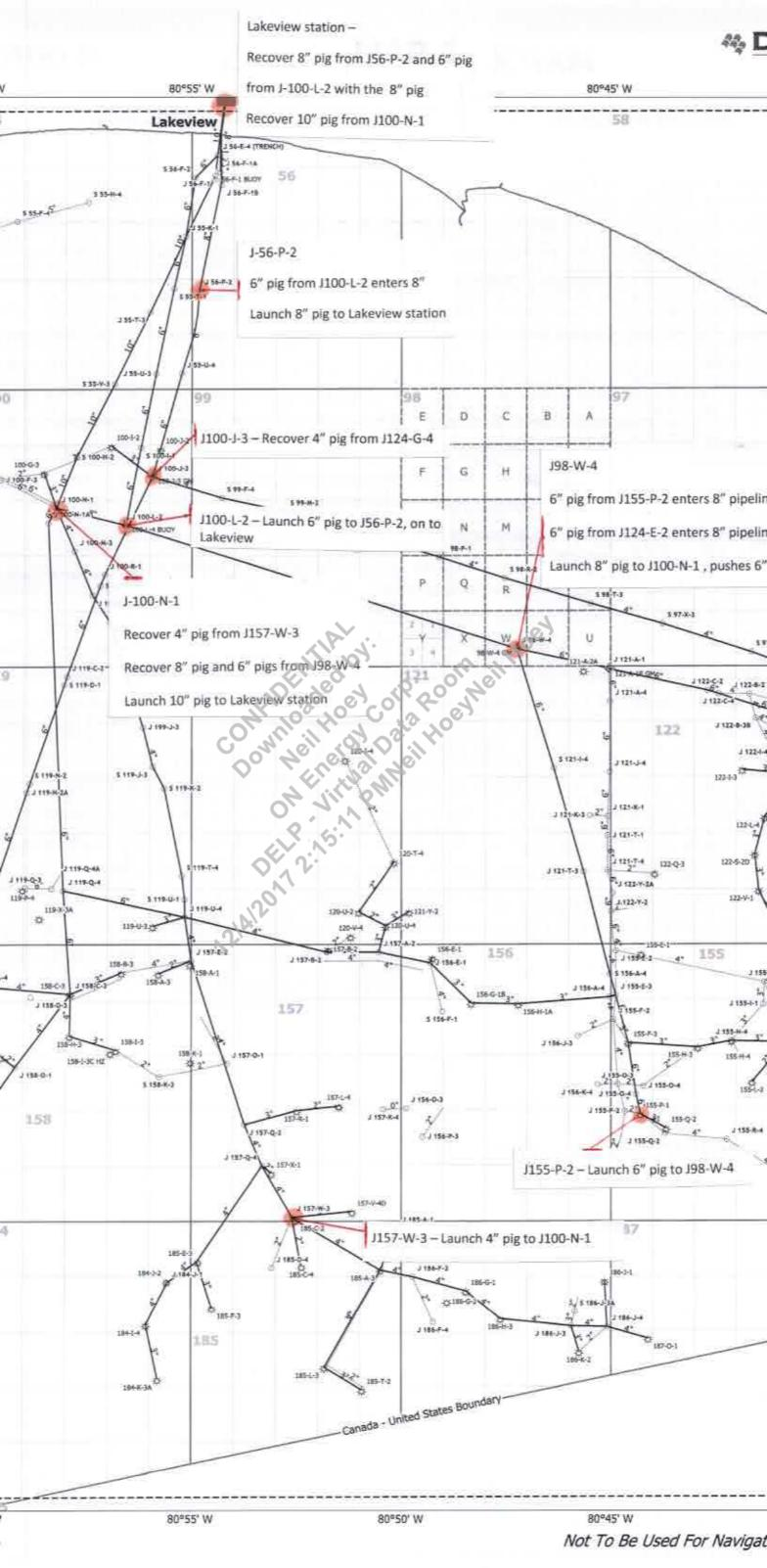
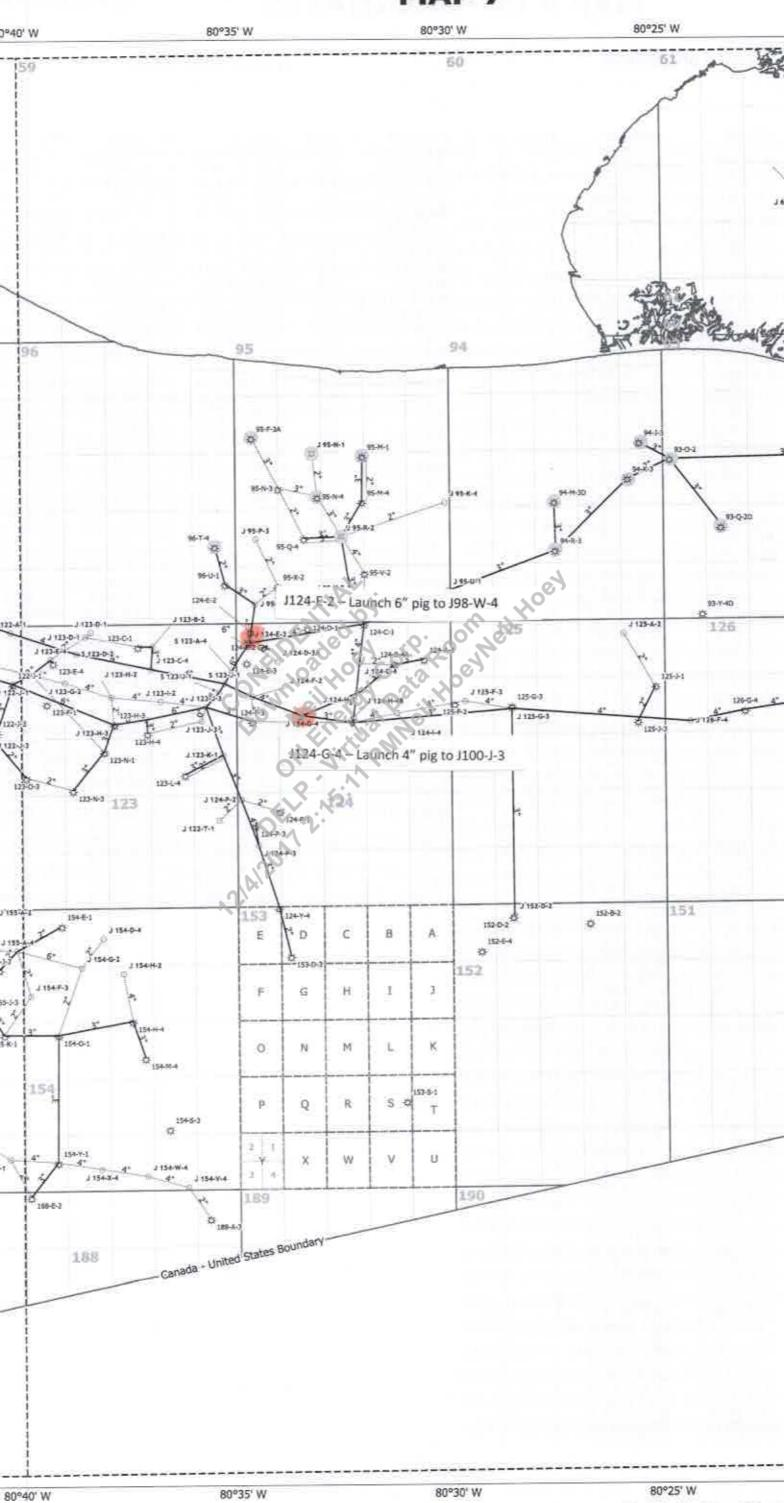


Not To Be Used For Navig



17





80°35' W

Not To Be Used For N





79°50' W

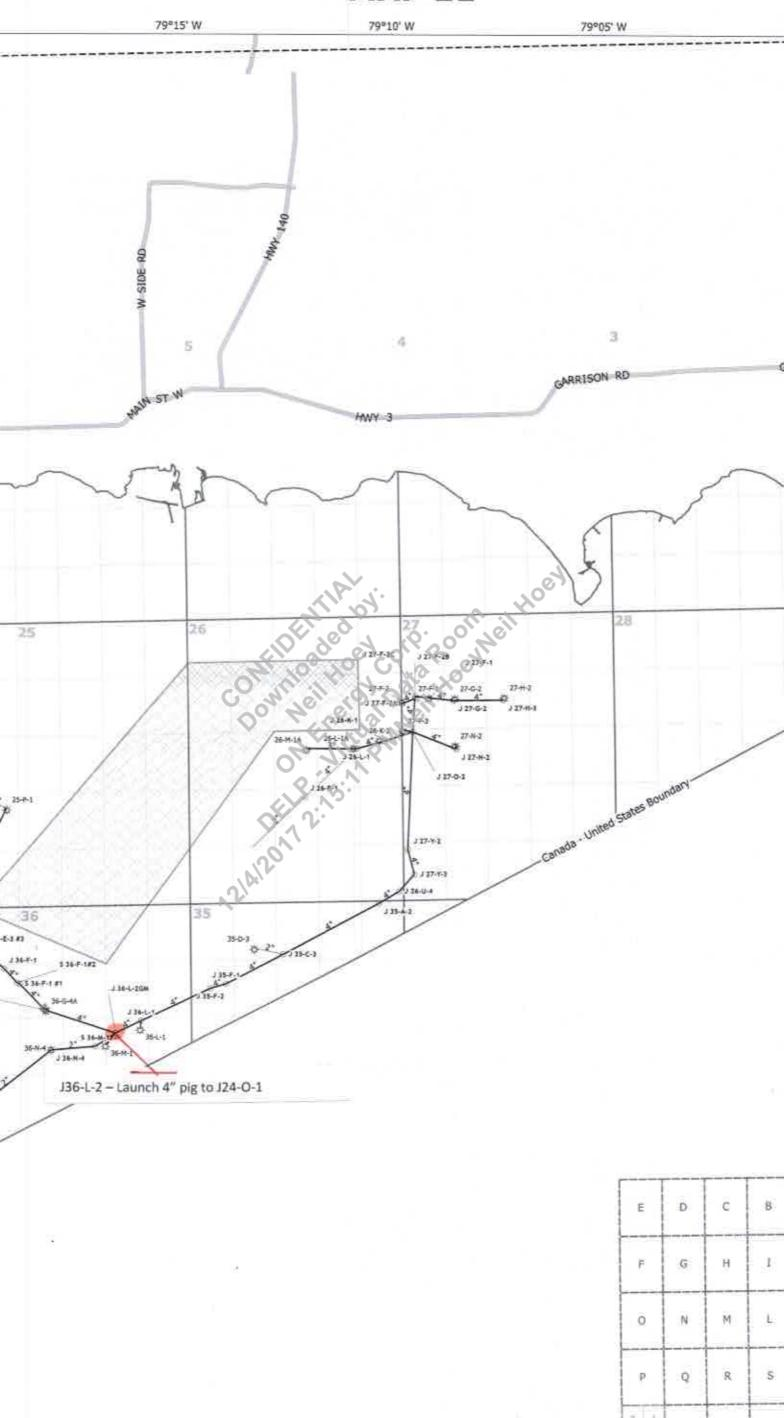
MAP 10 79°25' W 79°35' W Maitland J8-W-2 - Recover 6" and 8" pigs from J23-M-1a J 23-0-3 J 24-E-1 2" 22 J 11-E-4 J24-O-1 - Recover 4" pig from J36-L-2 23-G-3 124-12 22-N-Z 21-P-2 5 22-6-4 23-M-1A GM 21-M-3 J21-Q-1 22-5-1 HZ J 23-5-1 J23-M-1a - Launch 8" pig and push 6" pig from J 21-Q-18 5:11 Philippin Hoey Hell Hoey J 11-Q-3A J70-E-2 to J8-W-2 illosded by: Everdy Corga 210-2 24:4:3 37 140-K-1 – Recover 4" pig from W39-U-2 39 40-D-1A 38-1-2 40-G-3 J 19-0-4 39-U-2 - Launch 4" pig to J40-K-1 J40-R-1 - Recover 4" pig from J71-J-3 73 71 171-E-1 72-0-1 71-0-3 724-3 72 J70-E-2 - Launch 6" pig to J23-M-1a 6" enters 8" pipeline north 71-N-1 J 70-N-2 J71-J-3 - Launch 4" pig to J40-R-1 70 _ canada - United States bu 170-5-10 70-Q-4 170-W-1 & E G R W Х

79°30' W

79°35' W

)' W

44 E



X

٧

W