

Haris Ginis Technical Manager Regulatory Applications Regulatory Affairs tel 416-495-5827 haris.ginis@enbridge.com EGIRegulatoryProceedings@enbridge.com Enbridge Gas Inc. 500 Consumers Road North York, Ontario M2J 1P8

VIA EMAIL and RESS

September 6, 2024

Nancy Marconi Registrar Ontario Energy Board 2300 Yonge Street, Suite 2700 Toronto, Ontario, M4P 1E4

Dear Nancy Marconi:

Re: Enbridge Gas Inc. (Enbridge Gas or the Company) Ontario Energy Board (OEB) File No. EB-2022-0157 Panhandle Regional Expansion Project Change Request No. 1 – REDACTED

Please find attached Change Request No. 1 for the Panhandle Regional Expansion Project (Project). Enbridge Gas is filing this Change Request pursuant to the OEB's Condition of Approval No. 5 of the OEB's Decision and Order dated May 14, 2024, granting leave to construct the Project.

As detailed herein, the lands rights described in Enbridge Gas's pre-filed evidence were based on preliminary Project designs and plans. Enbridge Gas has subsequently completed lands survey works, refined Project designs and consulted with affected landowners since that time. Accordingly, the changes requested herein reflect the best available information at this time.

As part of this Change Request, Enbridge Gas is attaching a general Project Area Map (Attachment 1), an Updated Landowner Line List (Attachment 2), and Updated Alignment Drawings of the Preferred Route (Attachment 3).

In accordance with the OEB's *Practice Direction on Confidential Filings*, Enbridge Gas has redacted confidential information within the documents summarized in Table 1. Table 1 also contains details of the specific information and reasons for confidential treatment.

Table 1

Exhibit	Description of Document	Confidential Information Location	Brief Description	Basis for Confidentiality
Attachment 2	Landowner Line List	pp.1-8	Personal Information	The redactions relate to the names and contact information of property owners. This information should not be disclosed in accordance with the <i>Freedom of Information and</i> <i>Protection of Privacy Act</i> . Pursuant to section 10 of the OEB's <i>Practice Direction</i> <i>on Confidential Filings</i> , such information should not be provided to parties to a proceeding.

If you have any questions, please contact the undersigned.

Sincerely,

Haris Ginis

Haris Ginis Technical Manager, Regulatory Applications

c.c. Charles Keizer (Torys LLP, Enbridge Gas Counsel) Lawren Murray (OEB Counsel) Zora Crnojacki (OEB Staff)

Filed: 2024-09-06 EB-2022-0157 Change Request #1 Page 1 of 2

Panhandle Regional Expansion Project Change Request #1

- 1. Enbridge Gas Inc. (Enbridge Gas or the Company) requires different (modified, reduced and/or additional) permanent easement and temporary land use (TLU) rights compared to that which was described in the Company's pre-filed evidence for the Panhandle Regional Expansion Project ("Project"). The lands rights described in Enbridge Gas's pre-filed evidence were based on preliminary Project designs and plans. Enbridge Gas subsequently completed lands survey works, refined Project designs and consulted with landowners since that time. Accordingly, the modified lands rights required for the Project at this time included within the Change Request reflect best available information, including:
 - i. surveys of impacted lands;
 - ii. modifications for constructability/installation determined in partnership with contractors; and,
 - iii. modifications made at the request of affected landowners.

Importantly, despite the requested changes, no additional landowners will be affected by the Project.

Construction and Restoration Practices

2. No impact to construction and/or restoration practices as a result of the Change Request are anticipated at this time.

Environmental

3. All permits, approvals and clearances are in place for sites that were not included in the original filing.

Consultation

4. Enbridge Gas has consulted with the affected landowners to secure or modify the necessary land rights, as appropriate, to support construction/installation and operation of the approved Project. Enbridge Gas is committed to continuing to meet

with affected landowners to further discuss and resolve whatever questions or concerns they may have throughout Project execution/construction.

<u>Lands</u>

5. All landowners listed in Attachment 2 have been or will be offered the forms of lands rights agreements approved by the OEB. Enbridge Gas will have all such executed agreements in place prior to commencement of construction on the relevant properties.

<u>Costs</u>

6. The additional lands rights required have no material impact to the overall Project costs. Any additional costs associated with the Change Request will be allocated to the contingency budgeted for the Project.

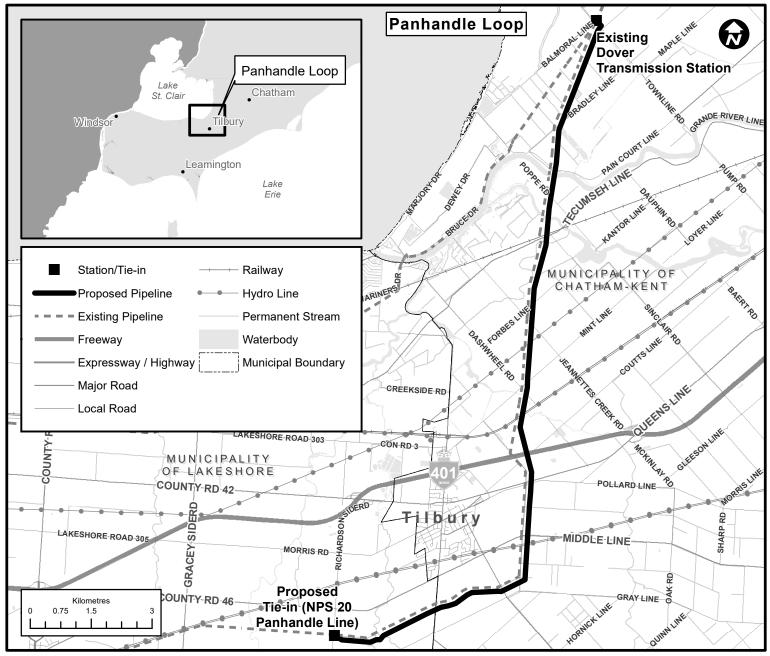
<u>Schedule</u>

7. No impacts to the Project's proposed in-service date (November 2024) are anticipated as a result of the Change Request.

Attachments

Attachment 1	Project route map
Attachment 2	Landowner list showing modified land rights highlighted in green in the columns titled "Permanent Easement – Revised" and "Temporary Easement – Revised".
Attachment 3	Updated alignment drawings for the Project route showing updated lands rights compared to the land rights provided in Enbridge Gas's pre-filed evidence. Changes from Enbridge Gas's pre-filed evidence have been identified with blue hatched areas (for TLU) and red hatched areas (for permanent easement).

Filed: 2024-09-06, EB-2022-0157, Change Request #1, Attachment 1, Page 1 of 1 Enbridge Gas Panhandle Regional Expansion Project



N	First Name	Last Name	Company Name	Address Line 1	Address Line 2	City	Province Postal Code	Property Description	Permanent Easement – Original (W x L, Hectares)	Temporary Easement – Original (W x L, Hectares)	Permanent Easement – Revised (W x L, Hectares)	Temporary Easement – Revised (W x L, Hectares)
760003			MUNICIPALITY OF CHATHAM-KENT	ATTN: INFRASTRUCTURE AND ENGINEERING SERVICES DEPARTMENT ENGINEERING AND TRANSPORTATION DIVISION	315 KING ST W	CHATHAM	ON N7M 5K8	FIRSTLY, PART ROAD ALLOWANCE BETWEEN CONCESSIC AND CONCESSION 2 DOVER WEST; SECONDLY, PART LOT CON 2 DOVER WEST PARTS 2 AND 3, 24R3551; S/T DO28 AS AMENDED BY 254245 S/T 463689; CHATHAM-KENT	1	N/A	N/A	N/A
7760024				F ATTN: INFRASTRUCTURE AND ENGINEERING SERVICES DEPARTMENT ENGINEERING AND TRANSPORTATION DIVISION	315 KING ST W	CHATHAM	ON N7M 5K8	PT LT 1 CON 2 DOVER WEST PT 1, 24R6863; CHATHAM-K	ENT 5.0 X 18.0 0.005ha	10.0 x 25.0 0.02ha 5.0 x 10.0 0.01ha	5.0 X 18.0 0.005ha	10.0 x 25.0 0.02ha 5.0 x 10.0 0.01ha
760025								PT LT 1 CON 2 DOVER WEST PT 5, 24R3551 EXCEPT PT 1, 24R6863 S/T DO28945 AS AMENDED BY 254245; S/T 213 265537; CHATHAM-KENT	23.0 x 470.0 1.15	96.0 x 102.0 0.59ha 14.0 x 488.0 0.68ha 3.0 x 269.0 0.08ha 20.0 x 100.0 0.21ha 10.0 x 60.0 0.06ha 42.0 x 106.0 0.27ha 20.0 x 117.0 0.22ha 30.0 x 70.0 0.22ha 30.0 x 214.0 0.64ha	23.0 x 470.0 1.15	96.0 x 102.0 0.59ha 14.0 x 488.0 0.68ha 3.0 x 269.0 0.08ha 20.0 x 100.0 0.21ha 10.0 x 60.0 0.06ha 42.0 x 106.0 0.27ha 20.0 x 117.0 0.22ha 30.0 x 70.0 0.22ha 30.0 x 214.0 0.64ha
760097								PART OF LOT 5, CONCESSION 2, DOVER WEST, BEING PA 1, 2, 3, 4, 5, 6, 7, AND 8, REFERENCE PLAN 24R 10682; S/ D1318, S/T D1355 OVER PART 4, PLAN 24R 10682; S/T EASEMENT AS IN CK179962 SUBJECT TO AN EASEMENT 6 6, 7, AND 8, REFERENCE PLAN 24R 10682; IN FAVOUR OF PART LOT 4, CONCESSION 2, DOVER WEST, BEING PARTS 10, 11, 12, 13 AND 14, REFERENCE PLAN 24R 10682 AS IN CK184549 MUNICIPALITY CHATHAM-KENT	T OVER : 5 9,	25.0 x 54.0 0.19ha 0.6 x 0.11.0 0.00ha	23.0 x 54.0 0.08ha	25.0 x 54.0 0.19ha 0.6 x 0.11.0 0.003ha
760098								PART LOT 4, CONCESSION 2, DOVER WEST, BEING PARTS 10, 11, 12, 13 AND 14, REFERENCE PLAN 24R 10682; S/T D1318, D1355 OVER PART 12, PLAN 24R 10682; TOGETH WITH AN EASEMENT OVER PART OF LOT 5, CONCESSION DOVER WEST, BEING PARTS 6, 7 AND 8, REFERENCE PLA 24R 10682, AND PART 21, REFERENCE PLAN 24R 10683 A CK184549; TOGETHER WITH AN EASEMENT OVER PART LOT 5, CONCESSION 2, DOVER WEST, BEING PART 1, REFERENCE PLAN 24R 10738 AS IN CK184549; SUBJECT T EASEMENT OVER PART 10, REFERENCE PLAN 24R 10682 CK179962 MUNICIPALITY CHATHAM-KENT	ER I 2, N AS IN OF	14.0 x 339.0 0.47ha 20.0 x 322.0 0.60ha 25.0 x 84.0 0.18ha 3.0 x 256.0 0.08ha 10.0 x 60.0 0.06ha	23.0 x 340.0 0.78ha	14.0 x 339.0 0.47ha 20.0 x 322.0 0.60ha 25.0 x 84.0 0.19ha 3.0 x 256.0 0.08ha 10.0 x 60.0 0.06ha
60099								PART OF LOT 4, CONCESSION 2, DOVER WEST, BEING PA 15, 16, 17, 18, 19 AND 20, PLAN 24R 10682, S/T D1318, D OVER PART 18, REFERENCE PLAN 24R 10682; TOGETHER WITH AN EASEMENT OVER PART LOT 3, CONCESSION 2, DOVER WEST, BEING PART 2, PL 24R10738 AND PT 26, P 24R 10682 AS IN CK184562; TOGETHER WITH AN EASEM PART OF LOT 4, CONCESSION 2, DOVER WEST, BEING PA REFERENCE PLAN 24R 10738 AS IN CK184561; SUBJECT AN EASEMENT OVER PART 16, REFERENCE PLAN 24R 106 AS IN INSTRUMENT CK179962; MUNICIPALITY CHATHAM KENT	D1355 LAN ENT RT 2, TO 582	14.0 x 340.0 0.48 20.0 x 282.0 0.57 10.0 x 60.0 0.06 10.0 x 60.0 0.10 3.0 x 340.0 0.10 10.0 x 60.0 0.06	23.0 x 340.0 0.78	14.0 x 340.0 0.48 20.0 x 282.0 0.57 10.0 x 60.0 0.06 10.0 x 60.0 0.10 3.0 x 340.0 0.10 10.0 x 60.0 0.06
760107								PART OF LOT 2, CONCESSION 2, DOVER WEST, BEING PA 27, 28, 29, 30, 31, 32, 33, 34, 35, 36, 37, 38, 39, 40, 41, 42 44, 45, 46, 47, 48, 49 AND 50, REFERENCE PLAN 24R 1068 S/T EASEMENT OVER PART 36, REFERENCE PLAN 24R 10 AS IN 213908, S/T EASEMENT OVER PART 30, REFERENCE PLAN 24R 10682 AS IN 215138 , S/T EASEMENT OVER PA 48, REFERENCE PLAN 24R 10682 AS IN 265140 , S/T EASE OVER PARTS 38 AND 41, REFERENCE PLAN 24R 10682 AS 271925 ; TOGETHER WITH AN EASEMENT OVER PART OF 3, CONCESSION 2, DOVER WEST, BEING PART 3, REFERENCE PLAN 24R 10738 AS IN CK184562; SUBJECT TO AN EASEM OVER PARTS 28, 34, 44, REFERENCE PLAN 24R 10682 AS INSTRUMENT CK179962; CHATHAM-KENT	2, 43, 82; 682 E RT 5 IN 5 LOT NCE MENT	14.0 x 498.0 0.69ha 20.0 x 100.0 0.19 ha 3.0 x 498.0 0.15ha 10.0 x 60.0 0.06ha	23.0 x 498.0 1.15ha	14.0 x 498.0 0.69ha 20.0 x 100.0 0.19 ha 3.0 x 498.0 0.15ha 10.0 x 60.0 0.06ha
760108								PART OF LOTS 1 AND 2, CONCESSION 2, DOVER WEST, B PARTS 51, 52, 53, 54, 55, 56 AND 57, REFERENCE PLAN 24 10682; S/T EASEMENT OVER PART 56, REFERENCE PLAN 10682 AS IN 265140; SUBJECT TO EASEMENT OVER PART REFERENCE PLAN 24R 10682 AS IN CK179962; CHATHAM KENT	4R 24R 52,	14.0 x 430.0 0.60ha 20.0 x 100.0 0.19ha 3.0 x 430.0 0.13ha 20.0 x 100.0 0.21 ha 10.0 x 60.0 0.06ha 10.0 x 60.0 0.06ha	23.0 x 430.0 0.99ha	14.0 x 430.0 0.60ha 20.0 x 100.0 0.19ha 3.0 x 430.0 0.13ha 20.0 x 100.0 0.21 ha 10.0 x 60.0 0.06ha 10.0 x 60.0 0.06ha
760109								PART OF LOT 3, CONCESSION 2, DOVER WEST, BEING PA 21, 22, 23, 24, 25 AND 26, REFERENCE PLAN 24R 10682; S EASE OVER PART 24, REFERENCE PLAN 24R 10682 AS IN 215138; SUBJECT TO AN EASEMENT OVER PART 26, REFERENCE PLAN 24R 10682 AND OVER PART 2 ON PL 24R10738 IN FAVOUR OF PART OF LOT 4, CONCESSION 2 DOVER WEST, BEING PARTS 15, 16, 17, 18, 19 AND 20, REFERENCE PLAN 24R 10682 AS IN CK184562, S/T EASEN OVER PART 324R10738 IN FAVOUR OF PART LOT 2 CON 3 PARTS 27 TO 50 INCLUSIVE 24R10682, S/T EASE OVER PA 22 PLAN 24RE10682 AS IN CK179962 MUNICIPALITY CHATHAM-KENT	S/T 2, 1ENT 2	14.0 x 675.0 0.95ha 20.0 x 100.0 0.19ha 20.0 x 100.0 0.21ha 3.0 x 675.0 0.20ha 10.0 x 637.0 0.62ha 75.0 x 80.0 0.58ha 10.0 x 60.0 0.06ha 10.0 x 60.0 0.06ha	23.0 x 675.0 1.55ha	14.0 x 675.0 0.95ha 20.0 x 100.0 0.19ha 20.0 x 100.0 0.21ha 3.0 x 675.0 0.20ha 10.0 x 637.0 0.62ha 75.0 x 80.0 0.58ha 10.0 x 60.0 0.06ha 10.0 x 60.0 0.06ha
770002			MUNICIPALITY OF CHATHAM-KENT	ATTN: INFRASTRUCTURE AND ENGINEERING SERVICES DEPARTMENT ENGINEERING AND TRANSPORTATION DIVISION	315 KING ST W	CHATHAM	ON N7M 5K8	FIRSTLY: RDAL BTN TWP OF WEST DOVER AND TWP OF DOVER ABUTTING CON 5 & CON 6; SECONDLY: PT LT 1 C DOVER AS IN 224340; CHATHAM-KENT		N/A	N/A	N/A

REDACTED Filed: 2024-09-06, EB-2022-0157, Change Request #1, Attachment 2, Page 1 of 8

PIN First Name	ne Last Name	Company Name	Address Line 1	Address Line 2	City	Province	e Postal Code	Property Description	Permanent Easement – Original (W x L, Hectares)	Temporary Easement – Original (W x L, Hectares)	Permanent Easement – Revised (W x L, Hectares)	Temporary Easement – Revised (W x L, Hectares)
007770073		MUNICIPALITY OF CHATHAM-KENT	ATTN: INFRASTRUCTURE AND ENGINEERING SERVICES DEPARTMENT ENGINEERING AND TRANSPORTATION DIVISION	315 KING ST W	CHATHAM	ON	N7M 5K8	PT LT 1 CON 6 DOVER PT 1, 24R7577 S/T DO28879 AMENDED BY 242583; CHATHAM-KENT	N/A	N/A	N/A	N/A
007770142		LAPRISE FARMS LTD	. 7359 MAPLE LINE		PAIN COURT	ON	NOP 1Z5	PT LT 1 CON 6 DOVER AS IN R668352 EXCEPT PARTS 1 - 5 24R10170 & EXCEPT PARTS 1 TO 5 INCL. ON 24R10241; S/T 604871; S/T DO28895 PARTIALLY RELEASED BY 242584; S/T DO28879 PARTIALLY RELEASED BY 242583; S/T 235269, 236410 SUBJECT TO AN EASEMENT IN GROSS OVER PARTS 7 & 8, 24R-10361 AS IN CK140361 MUNICIPALITY CHATHAM- KENT	30.0 x 100.0 0.30ha	100.0 x 100.0 1.00ha 50.0 x 200.0 1.00ha 30.0 x 222.0 0.62ha 60.0 x 80.0 0.48ha 30.0 x 90.0 0.27ha	30.0 x 100.0 0.30ha	100.0 x 100.0 1.00ha 50.0 x 200.0 1.00ha 30.0 x 222.0 0.62ha 60.0 x 80.0 0.48ha 30.0 x 90.0 0.27ha
007770143		ENBRIDGE GAS INC.	50 KEIL DR N		CHATHAM	ON	N7M 5J5	PT LOT 1, CON 6, GEOGRAPHIC TOWNSHIP OF DOVER, BEING PT 1, 24R2140, PT LOT 1, CON 6 DOVER, BEING PTS 1, 2, 3, 4, & 5, 24R10170; S/T 604871; S/T DO28895, PARTIALLY RELEASED BY 242584; S/T DO28879 PARTIALLY RELEASED BY 242583; S/T 235269, 236410 AND PT 1, 24R226, EXCEPT PT 1, 24R7577, MUNICIPALITY OF CHATHAM-KENT; PT LOT 1 CON 6, DOVER, BEING PTS 1 TO 5, 24R10241; S/T EASEMENT OVEF PT 1 CON 6, BEING PT 4, 24R10241 AS IN DO28879 AND 236410; SUBJECT TO AN EASEMENT IN GROSS OVER PARTS 2 3, 4, 5, 6 & 9, 24R-10361 AS IN CK140356 MUNICIPALITY CHATHAM-KENT	2	N/A	N/A	N/A
007820001		MUNICIPALITY OF CHATHAM-KENT	ATTN: INFRASTRUCTURE AND ENGINEERING SERVICES DEPARTMENT ENGINEERING AND TRANSPORTATION DIVISION	315 KING ST W	CHATHAM	ON	N7M 5K8	FIRSTLY: PT LT 1-6 CON 1 DOVER WEST; PT RDAL BTN CON 1 AND CON 2 DOVER WEST PT 1, 2, 3, 4, 5, 6, 7, 8, 9, 10, 11, 12, 13, 14 & 15 D1233; SECONDLY: PT LT 5 CON 1 DOVER WEST BEING FORCED RD THROUGH AKA NEW RIVER RD; CHATHAM KENT		N/A	N/A	N/A
007820056		LAST DITCH FARMS LIMITED	4939 BRADLEY LINE		PAIN COURT	ON	NOP 1Z3	PART LOT 6 CON 1 DOVER WEST, PARTS 17,18,19 24R10681 SUBJECT TO AN EASEMENT OVER PART 18 24R10681 AS IN 226273 SUBJECT TO AN EASEMENT OVER PART 18 24R10681 AS IN D1314 MUNICIPALITY CHATHAM-KENT		0	23.0 x 44.0 0.09ha	0
007820057								PART LOT 6 CON 1 DOVER WEST, PARTS 14,15,16 24R10681 SUBJECT TO AN EASEMENT AS IN D1314 MUNICIPALITY CHATHAM-KENT	23.0 x 55.0 0.13ha	0	23.0 x 55.0 0.13ha	0
007820058		LAST DITCH FARMS LIMITED	4939 BRADLEY LINE		PAIN COURT	ON	NOP 1Z0	PART LOT 6 CON 1 DOVER WEST CLOSED BY 248082, PARTS 20,21,22 24R10681 SUBJECT TO AN EASEMENT OVER PART 21 24R10681 AS IN 226273 MUNICIPALITY CHATHAM-KENT	23.0 x 12.0 0.03ha	0	23.0 x 12.0 0.03ha	0
007820148								PART OF LOTS 5 AND 6, CONCESSION 1, DOVER WEST; PART OF ROAD ALLOWANCE BETWEEN CONCESSION 1 AND CONCESSION 2 , DOVER WEST, CLOSED BY BY-LAW CK174012 BEING PARTS 7, 8, 10, 11, 12 AND 13, REFERENCE PLAN 24R 10681; SUBJECT TO EASEMENT OVER PART 8, REFERENCE PLAN 24R 10681 AS IN INSTRUMENT 277490; SUBJECT TO EASEMENT OVER PART 11, REFERENCE PLAN 24R 10681 AS IN INSTRUMENT D1314; SUBJECT TO EASEMENT OVER PART 12, REFERENCE PLAN 24R 10681 AS IN INSTRUMENT 217914 MUNICIPALITY CHATHAM-KENT	y 1	14.0 x 961.0 1.34ha 20.0 x 748.0 1.45ha 10.0 x 60.0 0.06ha 25.0 x 196.0 0.47ha 25.0 x 216.0 0.55ha 1.0 x 669.0 0.07ha	23.0 x 924.0 2.17ha	14.0 x 961.0 1.35ha 20.0 x 748.0 1.47ha 10.0 x 60.0 0.06ha 25.0 x 196.0 0.47ha 25.0 x 216.0 0.55ha 1.0 x 669.0 0.07ha
007820149								PART OF LOTS 4 AND 5, CONCESSION 1, DOVER WEST; PART OF ROAD ALLOWANCE BETWEEN CONCESSION 1 AND 2 DOVER WEST, CLOSED BY BY-LAW CK174012, BEING PARTS 1, 2, 3, 4, 5, 6 AND 9, REFERENCE PLAN 24R 10681; TOGETHER WITH 361833; SUBJECT TO EASEMENT OVER PART 2 AND 5, REFERENCE PLAN 24R 10681 AS IN INSTRUMENT 270816; SUBJECT TO EASEMENT OVER PART 9, REFERENCE PLAN 24R 10681 AS IN INSTRUMENTS 265966 & 265739; CHATHAM-KENT		20.0 x 18.0 0.07ha	9.0 x 18.0 0.01ha	20.0 x 18.0 0.07ha
007880043								S 1/2 LOTS 11 & 12 CON 3 EXCEPT 199727 ; S/T 121880,D1329,TE22197 TILBURY EAST	23.0 x 956.0 2.15ha	14.0 x 943.0 1.32ha 20.0 x 50.0 0.12ha 20.0 x 300.0 0.60 10.0 x 94.0 0.09ha 37.0 x 113.0 0.30ha 25.0 x 130.0 0.31ha 10.0 x 24.0 0.02ha 10.0 x 30.0 0.03ha 1.0 x 773.0 0.08ha	23.0 x 956.0 2.34ha	14.0 x 943.0 1.32ha 20.0 x 50.0 0.12ha 20.0 x 300.0 0.60 10.0 x 94.0 0.09ha 37.0 x 113.0 0.30ha 25.0 x 130.0 0.31ha 10.0 x 24.0 0.02ha 10.0 x 30.0 0.03ha 1.0 x 773.0 0.08ha
007880044								N 1/2 LT 11 CON 3 T/W 127373 ; S/T 219250,239833,248942,TE22041 TILBURY EAST	23.0 x 672.0 1.49ha	14.0 x 601.0 0.82ha 20.0 x 100.0 0.18ha 20.0 x 50.0 0.08ha 10.0 x 60.0 0.06ha 1.0 x 584.0 0.06ha	23.0 x 672.0 1.49ha	14.0 x 601.0 0.82ha 20.0 x 100.0 0.18ha 20.0 x 50.0 0.08ha 10.0 x 60.0 0.06ha 1.0 x 584.0 0.06ha
007880063		MUNICIPALITY OF CHATHAM-KENT	ATTN: INFRASTRUCTURE AND ENGINEERING SERVICES DEPARTMENT ENGINEERING AND TRANSPORTATION DIVISION	315 KING ST W	СНАТНАМ	ON	N7M 5K8	ROAD ALLOWANCE BTN CONS 3 & 4 , FROM THE NE LIMIT OF BAPTISTE CREEK TO THE SW LIMIT OF RD ALLOWANCE BTN LOTS 10 & 11 ; TILBURY EAST	N/A	N/A	N/A	N/A

REDACTED Filed: 2024-09-06, EB-2022-0157, Change Request #1, Attachment 2, Page 2 of 8

PIN First Name	Last Name Company Name	Address Line 1	Address Line 2	City	Province	Postal Code	Property Description	Permanent Easement – Original (W x L, Hectares)	Temporary Easement – Original (W x L, Hectares)	Permanent Easement – Revised (W x L, Hectares)	Temporary Easement – Revised (W x L, Hectares)
007890063	MINISTRY OF NORTHERN DEVELOPMENT, MINES, NATURAL RESOURCES AND FORESTRY	ALYMER DISTRICT OFFICE, ATTN: MITCH WILSON	615 JOHN ST N	ALYMER	ON	N5H 2S8	JEANETTE'S CREEK ; TILBURY EAST	N/A	N/A	N/A	N/A
007890070	VIA RAIL CANADA INC.	. PO BOX 8116 SUCC. CENTRE		MONTREAL	QC	H3C 3N3	PT LTS 7, 8 & 9, CON 2 , AS IN TE38, TE48, TE246, TE299, TE36, TE250, TE251, TE281 & TE60, S/T INTEREST, IF ANY, OF COUNTY RD # 36 ; TILBURY EAST DESCRIPTION AMENDED 1996/09/25 BY JANE SEIFRIED	N/A	N/A	N/A	N/A
007890071	MUNICIPALITY OF CHATHAM-KENT	ATTN: INFRASTRUCTURE AND ENGINEERING SERVICES DEPARTMENT ENGINEERING AND TRANSPORTATION DIVISION	315 KING ST W	СНАТНАМ	ON	N7M 5K8	FIRSTLY: PT LT 1-6 CON 1 DOVER WEST; PT RDAL BTN CON 1 AND CON 2 DOVER WEST PT 1, 2, 3, 4, 5, 6, 7, 8, 9, 10, 11, 12, 13, 14 & 15 D1233; SECONDLY: PT LT 5 CON 1 DOVER WEST BEING FORCED RD THROUGH AKA NEW RIVER RD; CHATHAM KENT		N/A	N/A	N/A
007890074							PT LTS 8 & 9, CON 2 , AS IN 133392 (FIRSTLY) ; S/T THE RIGHTS OF OWNERS OF ADJOINING PARCELS, IF ANY, UNDER TE20797 S/T 263034,D1319 TILBURY EAST	23.0 x 391.0 0.49ha	14.0 x 391.0 0.55ha 10.0 x 391.0 0.39ha 39.0 x 250.0 0.55ha 30.0 x 283.0 1.16ha 1.0 x 391.0 0.04ha	23.0 x 391.0 0.90ha	14.0 x 391.0 0.55ha 10.0 x 391.0 0.39ha 39.0 x 250.0 0.55ha 30.0 x 283.0 1.16ha 1.0 x 391.0 0.04ha
007890076	PAUL DE ROSA FARMS INC.	S 4630 TECUMSEH LINE		TILBURY	ON	NOP 2LO	PT LT 8, CON 2 , AS IN TE20797, N OF FORBES INTERNAL DRAIN EXCEPT 133392 & TE12485 ; DESCRIPTION MAY NOT BE ACCEPTABLE IN FUTURE AS IN TE20797 RE: VAGUE S/T 215446,263033 TILBURY EAST	23.0 x 234.0 0.60ha	14.0 x 269.0 0.39ha 10.0 x 288.0 0.29ha 50.0 x 50.0 0.24ha 30.0 x 59.0 0.17ha 30.0 x 29.0 0.07ha 30.0 x 21.0 0.06ha 1.0 x 124.0 0.01ha 8.0 x 54.0 0.03ha	23.0 x 234.0 0.60ha	14.0 x 269.0 0.39ha 10.0 x 288.0 0.29ha 50.0 x 50.0 0.24ha 30.0 x 59.0 0.17ha 30.0 x 29.0 0.07ha 30.0 x 21.0 0.06ha 1.0 x 124.0 0.01ha 8.0 x 54.0 0.03ha
007890078	MINISTRY OF NORTHERN DEVELOPMENT, MINES, NATURAL RESOURCES AND	ALYMER DISTRICT OFFICE, ATTN: MITCH WILSON	615 JOHN ST N	ALYMER	ON	N5H 2S8	FORBES INTERNAL DRAIN ; S/T THE RIGHTS OF OWNERS OF ADJOINING PARCELS, IF ANY, UNDER TE20797 S/T RIGHTS, IF ANY, IN 508537 TILBURY EAST		N/A	N/A	N/A
007890079	FORESTRY						PT LT 9, CON 2 , AS IN 453188 ; S/T 217504 TILBURY EAST	23.0 x 154.0 0.41ha	14.0 x 209.0 0.31ha 20.0 x 200.0 0.42ha 20.0 x 35.0 0.09h 69.0 x 150.0 0.41ha	23.0 x 154.0 0.41ha	14.0 x 209.0 0.31ha 20.0 x 200.0 0.42ha 20.0 x 35.0 0.09h 69.0 x 150.0 0.41ha
007890093	SOIEX FARMS INC.	7372 GRAND RIVER LINE		СНАТНАМ	ON	N7M 5J7	PT LT 10, CON 2 , AS IN 168754 EXCEPT FORBES INTERNAL DRAIN ; S/T 220267,241193 TILBURY EAST	23.0 x 523.0 1.15ha	14.0 x 478.0 0.65ha 1.0 x 436.0 0.04ha 20.0 x 71.0 0.12ha 10.0 x 60.0 0.07ha 20.0 x 100.0 0.18ha 10.0 27.0 0.03ha	23.0 x 523.0 1.15ha	14.0 x 478.0 0.65ha 1.0 x 436.0 0.04ha 20.0 x 71.0 0.12ha 10.0 x 60.0 0.07ha 20.0 x 100.0 0.18ha 10.0 27.0 0.03ha
007890107	MUNICIPALITY OF CHATHAM-KENT	ATTN: INFRASTRUCTURE AND ENGINEERING SERVICES DEPARTMENT ENGINEERING AND TRANSPORTATION DIVISION	315 KING ST W	СНАТНАМ	ON	N7M 5K8	ROAD ALLOWANCE BTN CONS 2 & 3 , FROM SW LIMIT OF COUTTS SIDEROAD TO THE SW LIMIT OF THE FORCED RD THROUGH LOTS 7 & 8, CON 2 ; TILBURY EAST	N/A	N/A	N/A	N/A
007890109	MUNICIPALITY OF CHATHAM-KENT	ATTN: INFRASTRUCTURE AND ENGINEERING SERVICES DEPARTMENT ENGINEERING AND TRANSPORTATION DIVISION	315 KING ST W	CHATHAM	ON	N7M 5K8	TRAVELLED RD THROUGH LT 10, CON 3 FROM NW LIMIT OF LT 10, CON 3 TO THE SE LIMIT OF LT 10, CON 3 AS IN TE4819 (COUTTS SIDEROAD) ; S/T INTEREST, IF ANY, IN 304796,379937,400281,400303,409799,409984,453190,4851 71 ,535162 TILBURY EAST		N/A	N/A	N/A
007890110							NW 1/2 OF NW 1/2 OF LT 10, CON 3 EXCEPT TE4819 T/W 127373 ; S/T 239832 ; GEOGRAPHIC TOWNSHIP OF TILBURY EAST ; CHATHAM-KENT ; DESCRIPTION AMENDED 1999/03/29 BY R. PINSONNEAULT	23.0 x 262.0 0.65ha	14.0 x 286.0 0.40ha 20.0 x 113.0 0.23ha 20.0 x 100.0 0.22ha 10.0 x 60.0 0.06ha 10.0 x 60.0 0.06ha 1.0 x 142.0 0.01ha	23.0 x 262.0 0.65ha	14.0 x 286.0 0.40ha 20.0 x 113.0 0.23ha 20.0 x 100.0 0.22ha 10.0 x 60.0 0.06ha 10.0 x 60.0 0.06ha 1.0 x 142.0 0.01ha
007890146							PART OF LOTS 7, 8, & 9 CON 2; PART OF ROAD ALLOWANCE BETWEEN CON 1 & 2 AS CLOSED BY BY-LAW # 519483 (TILBURY EAST), DESIGNATED AS PARTS 1 - 16, PARTS 19 TO 22 & PART 24, 24R8416; SUBJECT TO AN EASEMENT IN GROSS IN FAVOUR OF UNION GAS LIMITED OVER PART OF LOTS 7 AND 8, CON. 2, TILBURY EAST DESIGNATED AS PARTS 5 & 13, 24R8416 AS IN 226984; SUBJECT TO A RIGHT OF WAY IN GROSS OVER PART OF LOTS 7 & 8 CON. 2, TILBURY EAST DESIGNATED AS PARTS 7 & 15, 24R8416 AS IN 263816; SUBJECT TO A RIGHT OF WAY OVER PART OF THE ROAD ALLOWANCE BETWEEN CON. 1 & 2, TILBURY EAST, DESIGNATED AS PART 1, 24R8416 IN FAVOUR OF THE OWNEL OF PART OF THE SOUTH PART OF LOT 9 CON. 1, TILBURY EAST AS IN 534867; SUBJECT TO A RIGHT OF WAY IN FAVOUR OF THE OWNER OF PART OF LOTS 7, 8 & 9 CON 1, TILBURY EAST DESIGNATED AS PART 128, 24R1903 & PART 1, 24R2348, ALSO IN FAVOUR OF THE OWNER OF PART OF LOTS 7, 8 & 9, CON 1, TILBURY EAST AS IN TE23054 EXCEPT 352658 OVER PART OF LOT 7 CON 2, TILBURY EAST DESIGNATED AS PARTS 10 TO 16 & PARTS 19, 20 & 21, 24R8416 AS IN 352659 • CHATHAM-KENT		14.0 x 421.0 0.58ha 10.0 x 342.0 0.35ha 10.0 x 73.0 0.04ha 10.0 x 33.0 0.02ha	23.0 x 444.0 0.10ha	14.0 x 421.0 0.58ha 10.0 x 342.0 0.35ha 10.0 x 73.0 0.04ha 10.0 x 33.0 0.02ha

REDACTED Filed: 2024-09-06, EB-2022-0157, Change Request #1, Attachment 2, Page 3 of 8

PIN	First Name	Last Name	Company Name Address Line 1	Address Line 2	City	Province Postal Code	Property Description	Permanent Easement – Original	Temporary Easement – Original	Permanent Easement – Revised	Temporary Easement – Revised
								(W x L, Hectares)	(W x L, Hectares)	(W x L, Hectares)	(W x L, Hectares)
007890172							PART LOT 7, CONCESSION 1 (TILBURY EAST) DESIGNATED AS PTS. 1 & 2, 24R6925 S/T EASEMENT AS IN 213972 OVER PT. 1, 24R169 IN FAVOUR OF UNION GAS COMPANY OF CANADA LIMITED ; S/T EASEMENT AS IN 223772 OVER PT. 2, 24R169 IN FAVOUR OF UNION GAS COMPANY OF CANADA LIMITED ; S/T EASEMENT AS IN TE20024 OVER PT. 2, 24R6925 IN FAVOUR OF THE HYDRO-ELECTRIC POWER COMMISSION OF ONTARIO ; CHATHAM-KENT		14.0 x 470.0 0.65ha 20.0 x 349.0 0.68ha 25.0 x 100.0 0.25ha 26.0 x 140.0 0.26ha 10.0 x 60.0 0.06ha 1.0 x 222.0 0.02ha	23.0 x 542.0 1.21 ha	14.0 x 470.0 0.65ha 20.0 x 349.0 0.68ha 25.0 x 100.0 0.25ha 26.0 x 140.0 0.26ha 16.0 x 66.0 0.12ha 1.0 x 159.0 0.02ha 7.0 x 57.0 0.04ha 6.0 x 100.0 0.06ha
007890208							PART LOT 9, CONCESSION 2, AS IN 212977, EXCEPT PART 1, PLAN 24R10135; S/T 219123, 263815 MUNICIPALITY CHATHAM-KENT	23.0 x 404.0 0.92ha	14.0 x 351.0 0.48ha 10.0 x 228.0 0.22ha 20.0 x 92.0 0.20ha 20.0 x 86.0 0.16ha 30.0 x 207.0 0.55ha 1.0 x 289.0 0.03ha 86.0 x 492.0 1.46ha	23.0 x 404.0 0.87ha	14.0 x 351.0 0.48ha 10.0 x 228.0 0.22ha 20.0 x 92.0 0.20ha 20.0 x 86.0 0.16ha 30.0 x 207.0 0.55ha 1.0 x 289.0 0.03ha 86.0 x 492.0 1.46ha
007900071							PT LT 6, CON 1 , AS IN 462577 T/W 115706 ; S/T LIFE INTEREST IN 462577 S/T 214297,263607,D1368 TILBURY EAST	23.0 x 251.0 0.56ha	14.0 x 251.0 0.25ha 25.0 x 45.0 0.09ha 20.0 x 205.0 0.42ha 33.0 x 76.0 0.30ha 10.0 x 60.0 0.06ha 1.0 x 114.0 0.01ha	23.0 x 251.0 0.56ha	14.0 x 251.0 0.25ha 25.0 x 45.0 0.09ha 20.0 x 205.0 0.42ha 33.0 x 76.0 0.30ha 10.0 x 60.0 0.06ha 1.0 x 114.0 0.01ha 15.0 x 53.0 0.09ha
007900071 007900072							PT LTS 5 & 6, CON 1 , AS IN 190096 ; S/T 214296,265740 TILBURY EAST	23.0 x 126.0 0.31ha	14.0 x 144.0 0.21ha 25.0 x 55.0 0.16ha 33.0 x 23.0 0.03ha	23.0 x 126.0 0.31ha	14.0 x 144.0 0.21ha 25.0 x 55.0 0.16ha 33.0 x 23.0 0.03ha
007900072 007900077			MUNICIPALITY OF ATTN: INFRASTRUCTURE AND ENGINEERING SERVICES DEPARTMENT CHATHAM-KENT ENGINEERING AND TRANSPORTATION DIVISION	315 KING ST W	СНАТНАМ	ON N7M 5K8	RD BTN LTS 6 & 7, CON 1 , (FRONT) & CON 2 FROM THE NW LIMIT OF THE RD ALLOWANCE BETWEEN CONS 2 & 3 TO THE SE LIMIT OF THE THAMES RIVER ; TILBURY EAST	N/A	N/A	N/A	N/A
007930064			LALLY SALES & SERVICE 78 MILL STREET WEST LTD.		TILBURY	ON NOP 2L0	PART OF LOT 21, PLAN 792, DESIGNATED AS PART 2, 24R4321 EXCEPT PART 1, 24R5137 AND EXCEPT PART 4, 24R7943 ; CHATHAM-KENT	N/A	N/A	N/A	N/A
008080075			1808331 ONTARIO INC. 23606 WHEATLEY ROAD, RR 3		TILBURY	ON NOP 2LO	PT LT 28, SOUTH MIDDLE RD (TILBURY EAST), DESIGNATED AS PTS 1 TO 4 PL 24R9484, S/T EASEMENT OVER PT 2 PL 24R9484 AS IN 217502 MUNICIPALITY CHATHAM-KENT	23.0 x 360.0 0.82ha	14.0 x 357.0 0.50 ha 20.0 x 50.0 0.10ha 20.0 x 50.0 0.10ha 20.0 x 50.0 0.10ha 10.0 x 17.0 0.04ha 10.0 x 30.0 0.03ha 10.0 x 30.0 0.03ha 10.0 x 30.0 0.03ha 10.0 x 30.0 0.03ha 10.0 x 135.0 0.01ha 1.0 x 135.0 0.01ha	23.0 x 181.0 0.43ha	14.0 x 184.0 0.26ha 20.0 x 60.0 0.11ha 20.0 x 100.0 0.21ha 20.0 x 33.0 0.06ha 10.0 x 25.0 0.03ha 1.0 x 96.0 0.01ha
008080078							PT LT 27, SOUTH MIDDLE RD (TILBURY EAST) AS IN 490518 S/T 216966, TE24194 TILBURY	23.0 x 360.0 0.82ha	14.0 x 357.0 0.50 ha 20.0 x 50.0 0.10ha 20.0 x 50.0 0.10ha 20.0 x 50.0 0.10ha 10.0 x 17.0 0.04ha 10.0 x 30.0 0.03ha 10.0 x 30.0 0.03ha 10.0 x 30.0 0.03ha 10.0 x 30.0 0.03ha 10.0 x 135.0 0.01ha 1.0 x 135.0 0.01ha	23.0 x 360.0 0.82ha	14.0 x 357.0 0.50 ha 20.0 x 50.0 0.10ha 20.0 x 50.0 0.10ha 20.0 x 50.0 0.10ha 10.0 x 17.0 0.04ha 10.0 x 30.0 0.03ha 10.0 x 30.0 0.03ha 10.0 x 30.0 0.03ha 10.0 x 30.0 0.03ha 10.0 x 30.0 0.004ha 1.0 x 135.0 0.01ha 1.0 x 130.0 0.01ha
008080080							PT LT 27, SOUTH MIDDLE RD (TILBURY EAST) AS IN 539686 EXCEPT D1302. S/T 539686 S/T 217503, TE24018 TILBURY	23.0 x 186.0 0.43ha	14.0 x 187.0 0.26ha 20.0 x 36.0 0.06ha 10.0 x 66.0 0.07ha 1.0 x 120 0.01ha	23.0 x 186.0 0.43ha	14.0 x 187.0 0.26ha 20.0 x 36.0 0.06ha 10.0 x 66.0 0.07ha 1.0 x 120 0.01ha
008080082							PT LTS 26 & 27, SOUTH MIDDLE RD (TILBURY EAST) AS IN 453083 EXCEPT D1302 "DESCRIPTION IN 453083 MAY NOT BE ACCEPTABLE IN FUTURE" S/T 217501, TE24297 TILBURY	10.0 x 162.0 0.15ha	0	10.0 x 162.0 0.15ha	0
008080083							PT LT 27, SOUTH MIDDLE RD (TILBURY EAST) AS IN 447959 S/T 217501 ; SUBJECT TO AN EASEMENT IN GROSS AS IN CK63460 MUNICIPALITY CHATHAM-KENT	23.0 x 178.0 0.41ha	14.0 x 180.0 0.25ha 20.0 x 181.0 0.36ha 10.0 x 41.0 0.03ha	23.0 x 178.0 0.41ha	14.0 x 180.0 0.25ha 20.0 x 181.0 0.36ha 10.0 x 41.0 0.03ha
008080084							PT LT 26, SOUTH MIDDLE RD (TILBURY EAST) AS IN TE24776 S/T 216992 TILBURY	23.0 x 609.0 1.39ha	14.0 x 609.0 0.85ha 20.0 x 20.0 0.04ha 10.0 x 16.0 0.02ha 1.0 x 593.0 0.06ha	23.0 x 609.0 1.39ha	14.0 x 609.0 0.85ha 20.0 x 20.0 0.04ha 10.0 x 16.0 0.02ha 1.0 x 593.0 0.06ha
008080085							PT LT 25, SOUTH MIDDLE RD (TILBURY EAST) AS IN 538378. S/T 250096. DESCRIPTION AMENDED BY ELIZABETH WRIGHT ON 31/08/94. TILBURY	23.0 x 85.0 0.14ha	14.0 x 35.0 0.03ha 1.0 x 158.0 0.02ha	23.0 x 85.0 0.14ha	14.0 x 35.0 0.03ha 1.0 x 158.0 0.02ha
008080086							PT LT 25, SOUTH MIDDLE RD (TILBURY EAST) W OF FOSTER RD AS IN 469041 "DESCRIPTION IN 469041 MAY NOT BE ACCEPTABLE IN FUTURE" TILBURY EAST	23.0 x 74.0 0.24ha	14.0 x 137.0 0.22ha 20.0 x 46.0 0.10ha 20.0 x 83.0 0.17ha	23.0 x 74.0 0.24ha	14.0 x 137.0 0.22ha 20.0 x 46.0 0.10ha 20.0 x 83.0 0.17ha

REDACTED Filed: 2024-09-06, EB-2022-0157, Change Request #1, Attachment 2, Page 4 of 8

PIN	First Name	Last Name	Company Name	Address Line 1	Address Line 2	City	Province	e Postal Code	Property Description	Permanent Easement – Original (W x L, Hectares)	Temporary Easement – Original (W x L, Hectares)	Permanent Easement – Revised (W x L, Hectares)
008080088			538654 ONTARIO INC.	11 LEE AVE PO BOX 1770		TILBURY	ON	NOP 2LO	PT LTS 25 & 26, SOUTH MIDDLE RD (TILBURY EAST) S OF HEP AND E OF FOSTER RD AS IN 470678 EXCEPT UNION GAS EASEMENT THEREIN. T/W 470678 "DESCRIPTION IN 470678 MAY NOT BE ACCEPTABLE IN FUTURE" TILBURY EAST SUBJECT TO AN EASEMENT IN GROSS AS IN CK60447		0	10.0 x 60.0 1.24ha
008080089									PT LT 25, SOUTH MIDDLE RD (TILBURY EAST) W OF FOSTER RD AS IN 469041 "DESCRIPTION IN 469041 MAY NOT BE ACCEPTABLE IN FUTURE" TILBURY EAST	23.0 x 508 1.15ha	14.0 x 493.0 0.68ha 20.0 x 100.0 0.20ha 20.0 x 100.0 0.19ha 1.0 x 448.0 0.04ha	23.0 x 508 1.15ha
008080094				ATTN: INFRASTRUCTURE AND ENGINEERING SERVICES DEPARTMENT ENGINEERING AND TRANSPORTATION DIVISION	315 KING ST W	CHATHAM	ON	N7M 5K8	THE E''LY 1/2 OF THE RD ALLOWANCE BETWEEN KENT & ESSEX COUNTIES FROM THE S''LY LIMIT OF KING''S HWY 98 TO THE S''LY LIMIT OF THE RD ALLOWANCE AT THE REAR OF SOUTH MIDDLE RD, PT OF LT 28, SOUTH MIDDLE RD FROM THE S''LY LIMIT OF KING''S HWY 98 TO THE N''LY LIMIT OF THE RD ALLOWANCE AT THE REAR OF SOUTH MIDDLE RD AS IN D1058 TILBURY		N/A	N/A
008080095				ATTN: INFRASTRUCTURE AND ENGINEERING SERVICES DEPARTMENT ENGINEERING AND TRANSPORTATION DIVISION	315 KING ST W	CHATHAM	ON	N7M 5K8	FORCED ROAD THROUGH LTS 25 & 26, SOUTH MIDDLE RD FROM THE S'LY LIMIT OF KING'S HWY 98 TO THE N'LY LIMIT OF THE RD ALLOWANCE AT THE REAR OF SOUTH MIDDLE RD AS IN TE8875 (FOSTER RD) "DESCRIPTION IN TE8875 MAY NOT BE ACCEPTABLE IN THE FUTURE" TILBURY		N/A	N/A
008090027									PT LT 14, CON 4, (TILBURY EAST) AS IN 78115 LYING S OF THE HYDRO ELECTRIC POWER COMMISSION LANDS S/T D1323 S/ 121880, 129419 TILBURY EAST		14.0 x 125.0 0.16ha 1.0 x 75.0 0.01ha 10.0 x 30.0 0.03ha 10.0 x 62.0 0.07ha 25.0 x 23.0 0.03ha 25.0 x 50.0 0.12ha 10.0 x 28.0 0.03ha	23.0 x 165.0 0.33ha
008090030									PT LT 13, CON 4, (TILBURY EAST) AS IN 358837 LYING S OF	23.0 x 36.0 0.13ha	14.0 x 77.0 0.13ha	23.0 x 36.0 0.13ha
									THE HYDRO ELECTRIC POWER COMMISSION LANDS ; S/T THE RIGHTS OF OWNERS OF ADJOINING PARCELS, IF ANY, UNDER TI24589, S/T 226284 ; CHATHAM-KENT ; DESCRIPTION AMENDED 2002/02/18 BY R. PINSONNEAULT, REMOVED S/T LIFE INTEREST IN 358837		30.0 x 90.0 0.31ha 25.0 x 13.0 0.06ha 10.0 x 36.0 0.03ha	
008090031									PT LT 13, CON 4, (TILBURY EAST) AS IN 358837 LYING N OF THE RAILWAY S/T D1321 & D1322 S/T 121880 TILBURY EAST	23.0 x 675.0 1.50ha	14.0 x 633.0 0.87ha 25.0 x 100.0 0.25ha 30.0 x 110.0 0.29ha 10.0 x 110.0 0.11ha 103.0 x 150.0 1.63ha 10.0 x 51.0 0.05ha 10.0 x 517.0 0.53ha 1.0 x 270.0 0.03ha	23.0 x 675.0 1.50ha
008090032									PT LT 12, CON 4, (TILBURY EAST) AS IN 80299 S/T 127373 & D1320 TILBURY EAST	23.0 x 49.0 0.17ha	14.0 x 96.0 0.15ha 50.0 x 125.0 0.88ha	23.0 x 49.0 0.17ha
008090080									PT LT 14, CON 4 (TILBURY EAST), PT 21, 24R827 S/T 132143 TILBURY EAST	23.0 x 39.0 0.08ha	26.0 x 48.0 0.06ha 39.0 x 210.0 1.55ha	23.0 x 39.0 0.08ha

REDACTED Filed: 2024-09-06, EB-2022-0157, Change Request #1, Attachment 2, Page 5 of 8

Revised	Temporary Easement – Revised (W x L, Hectares)
	0
	14.0 x 493.0 0.68ha 20.0 x 100.0 0.20ha 20.0 x 100.0 0.19ha 1.0 x 448.0 0.04ha N/A
	N/A
	14.0 x 125.0 0.16ha 1.0 x 75.0 0.01ha 10.0 x 30.0 0.03ha 10.0 x 62.0 0.07ha 25.0 x 23.0 0.03ha 25.0 x 50.0 0.12ha 10.0 x 28.0 0.03ha
	14.0 x 77.0 0.13ha 30.0 x 90.0 0.31ha 25.0 x 13.0 0.06ha 10.0 x 36.0 0.03ha
	14.0 x 633.0 0.87ha 25.0 x 100.0 0.25ha 30.0 x 110.0 0.29ha 10.0 x 110.0 0.11ha 103.0 x 150.0 1.63ha 10.0 x 51.0 0.05ha 10.0 x 517.0 0.53ha 1.0 x 270.0 0.03ha 30.0 x 45.0 0.03ha 14.0 x 96.0 0.15ha 50.0 x 125.0 0.88ha
	26.0 x 48.0 0.06ha 39.0 x 210.0 1.55ha

PIN	First Name	Last Name	Company Name	Address Line 1	Address Line 2	City	Province Postal Code	Property Description	Permanent Easement – Original	Temporary Easement – Original	Permanent Easement – Revised	Temporary Easement – Revised
									(W x L, Hectares)	(W x L, Hectares)	(W x L, Hectares)	(W x L, Hectares)
008090081			MUNICIPALITY OF CHATHAM-KENT	ATTN: INFRASTRUCTURE AND ENGINEERING SERVICES DEPARTMENT ENGINEERING AND TRANSPORTATION DIVISION	315 KING ST W	СНАТНАМ	ON N7M 5K8	RD ALLOWANCE BETWEEN CONS 4 & 5 AS CLOSED BY BYLAWS 519480 & 519482 TILBURY EAST	N/A	N/A	N/A	N/A
008090104								PT LT 15, CON 5 (TILBURY EAST) AS IN 148801 TILBURY EAST	23.0 x 176.0 0.38ha	14.0 x 152.0 0.20ha 20.0 x 56.0 0.11ha 1.0 x 176.0 0.02ha	23.0 x 176.0 0.38ha	14.0 x 152.0 0.20ha 20.0 x 56.0 0.11ha 1.0 x 176.0 0.02ha 18.0 x 177.0 0.37ha
008090105			MUNICIPALITY OF CHATHAM-KENT	ATTN: INFRASTRUCTURE AND ENGINEERING SERVICES DEPARTMENT ENGINEERING AND TRANSPORTATION DIVISION	315 KING ST W	CHATHAM	ON N7M 5K8	RD ALLOWANCE BETWEEN THE NORTH MIDDLE RD CON AND CON 5 (TILBURY EAST) LYING EAST OF THE ROAD ALLOWANCE BETWEEN LOTS 24 & 25, NMR AND WEST O F HWY. NO. 2 AS SHOWN ON D1313 ; CHATHAM-KENT DESCRIPTION AMENDED 1999/06/16 BY JANE SEIFRIE	N/A	N/A	N/A	N/A
008090106								PT LT 14, CON 5 (TILBURY EAST)AS IN 250567 (FIRSTLY) ; PT LT 14, CON 5 (TILBURY EAST), PTS 18,19,20,24R827 S/T 172908 TILBURY EAST	23.0 x 336.0 0.82ha	14.0 x 379.0 0.55ha 25.0 x 100.0 0.25ha 25.0 x 100.0 0.25ha 20.0 x 92.0 0.19ha 10.0 x 86.0 0.09ha 20.0 x 50.0 0.10ha 10.0 x 22.0 0.02ha	23.0 x 336.0 0.82ha	14.0 x 379.0 0.55ha 25.0 x 100.0 0.25ha 25.0 x 100.0 0.25ha 20.0 x 92.0 0.19ha 10.0 x 86.0 0.09ha 20.0 x 50.0 0.10ha 10.0 x 22.0 0.02ha
008090136			MUNICIPALITY OF CHATHAM-KENT	ATTN: INFRASTRUCTURE AND ENGINEERING SERVICES DEPARTMENT ENGINEERING AND TRANSPORTATION DIVISION	315 KING ST W	CHATHAM	ON N7M 5K8	PT LT 14, CON 4 (TILBURY EAST) AS IN D596 & D675 (INDUSTRIAL PARK RD) TILBURY EAST	N/A	N/A	N/A	N/A
008090139			CANADIAN PACIFIC RAILWAY COMPANY		1290 CENTRAL PARKWAY WEST, SUIT 800	TE MISSISSAUGA	ON L5C 4R3	PT LT 13 & 14, CON 4 (TILBURY EAST) AS IN TE4389, TE4387, TE4392 & TE4388 (RAILROAD) TILBURY EAST	N/A	N/A	N/A	N/A
008090140			HYDRO ONE NETWORKS INC.	ATTN: MEGHAN DI COSIMO	185 CLEGG ROAD	MARKHAM	ON L6G 1B7	PT LT 13, CON 4 (TILBURY EAST) AS IN TE15168 & PT LT 14, CON 4 (TILBURY EAST) AS IN TE14954 TILBURY EAST	N/A	N/A	N/A	N/A
008090146			MUNICIPALITY OF CHATHAM-KENT	ATTN: INFRASTRUCTURE AND ENGINEERING SERVICES DEPARTMENT ENGINEERING AND TRANSPORTATION DIVISION	315 KING ST W	СНАТНАМ	ON N7M 5K8	RD ALLOWANCE BETWEEN LTS 12 & 13, CON 4 (TILBURY EAST) FROM THE S LIMIT OF THE RD ALLOWANCE BETWEEN CONS 3 & 4 (TILBURY EAST) TO THE N LIMIT OF THE PART OF THE RD ALLOWANCE BETWEEN LTS 12 & 13, CON 4 (TILBURY EAST) AS CLOSED BY BY LAW 519480 & 519483 TILBURY EAST		N/A	N/A	N/A
008090149			MINISTRY OF TRANSPORTATION	EXETER ROAD COMPLEX, ATTN: MUSHIR SHAIKH	659 EXETER ROAD	LONDON	ON N6E 1L3	TRAVELLED RD THROUGH PT LTS 1, 12, 13 & 14, CON 5, (TILBURY EAST) AND PT LTS 14, 15, 16 & 17, CON 4 (TILBURY EAST) AND LT 32, PLAN 791 AND RD ALLOWANCE BETWEEN KENT AND ESSEX COUNTIES AND RD ALLOWANCE BETWEEN LTS 14 & 15, CON 4, (TILBURY EAST) AND RD ALLOWANCE BETWEEN LTS 12 & 13, CON 5 (TILBURY EAST), PTS 1 & 13, 24R827 (KING''S HIGHWAY # 401) "DESCRIPTION IN 277692 MAY NOT BE ACCEPTABLE IN FUTURE" TILBURY EAST		N/A	N/A	N/A
008090155			MUNICIPALITY OF CHATHAM-KENT	ATTN: INFRASTRUCTURE AND ENGINEERING SERVICES DEPARTMENT ENGINEERING AND TRANSPORTATION DIVISION	315 KING ST W	CHATHAM	ON N7M 5K8	RD ALLOWANCE LYING N OF MIDDLE RD CON AND S OF CONS 5, 6 & 7, TILBURY EAST FROM THE E LIMIT OF ST. PERE ST, PLAN 249 TO THE W LIMIT OF THE RD ALLOWANCE BETWEEN LTS 10 & 11, CON 7, TILBURY EAST MUNICIPALITY CHATHAM- KENT	J	N/A	N/A	N/A

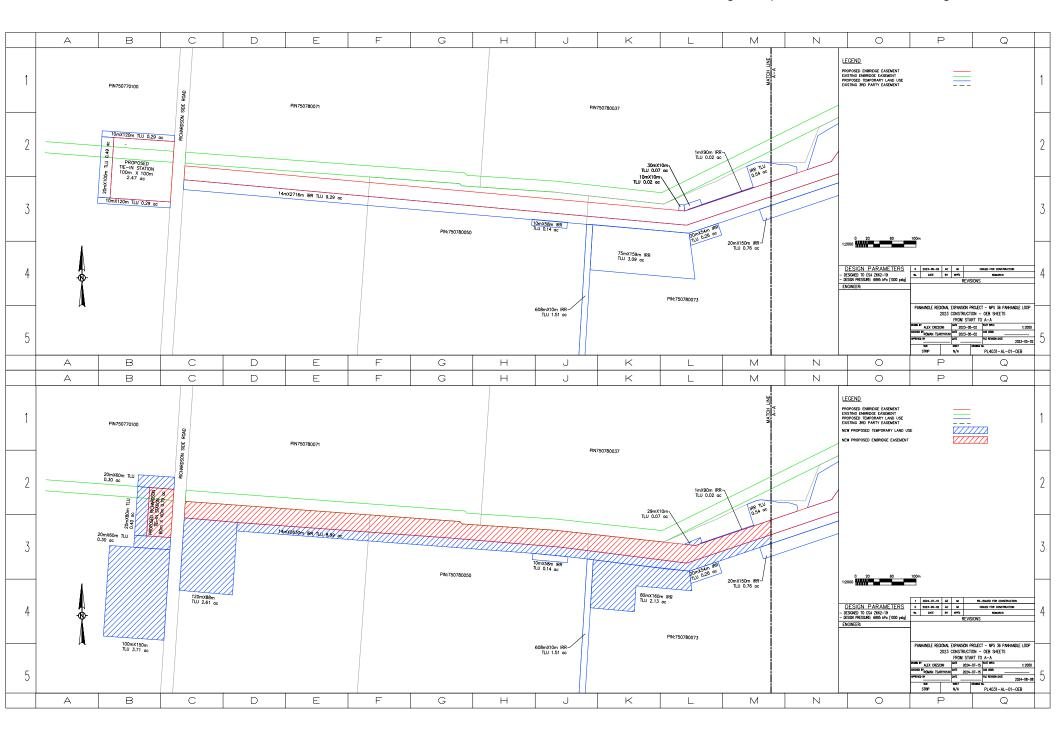
REDACTED Filed: 2024-09-06, EB-2022-0157, Change Request #1, Attachment 2, Page 6 of 8

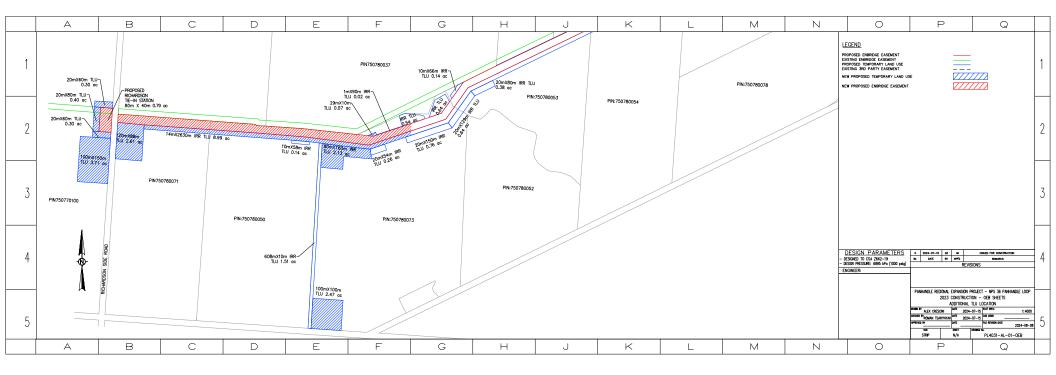
PIN	First Name	Last Name	Company Name	Address Line 1	Address Line 2	City	Provin	ce Postal Code	Property Description	Permanent Easement – Original (W x L, Hectares)	Temporary Easement – Original (W x L, Hectares)	Permanent Easement – Revised (W x L, Hectares)	Temporary Easement – Revised (W x L, Hectares)
008090159			MUNICIPALITY OF CHATHAM-KENT	ATTN: INFRASTRUCTURE AND ENGINEERING SERVICES DEPARTMENT ENGINEERING AND TRANSPORTATION DIVISION	315 KING ST W	CHATHAM	ON	N7M 5K8	FORCED RD THROUGH LTS 14 & 15, CON 5 AND FORCED ROAD THROUGH LOT 25, CON. NMR AND PT. OF ROAD ALLOWANCE BETWEEN LOTS 24 & 25, CON. NMR FROM THE SOUTH LIMIT OF THE ROAD ALLOWANCE BETWEEN CONS 4 5 (TILBURY EAST) TO THE N LIMIT OF KING''S HIGHWAY # 2 A SHOWN ON D1313 ; CHATHAM-KENT DESCRIPTION AMENDED 1999/06/16 BY JANE SEIFRIED	&	N/A	N/A	N/A
008090160			MINISTRY OF TRANSPORTATION	EXETER ROAD COMPLEX, ATTN: MUSHIR SHAIKH	659 EXETER ROAD	LONDON	ON	N6E 1L3	TRAVELLED RD THROUGH LTS 13 & 14, PLAN 246 & MILL ST, PLAN 246 & LTS 16 & 17, CON 4 (TILBURY EAST) & LTS 11, 12 13, 14, 15 & 16, CON 5 (TILBURY EAST) & PT LT 11, CON 6 (TILBURY EAST) & THE RD ALLOWANCE BETWEEN CONS 4 & 5, (TILBURY EAST) & THE RD ALLOWANCE BETWEEN CON 5 (TILBURY EAST) & THE RD ALLOWANCE BETWEEN CON 5 (TILBURY EAST) & NORTH MIDDLE RD & THE RD ALLOWANCE BETWEEN CONS 5 & 6 (TILBURY EAST) & THE RD ALLOWANCE BETWEEN LTS 12 & 13, CON 5 (TILBURY EAST) AS IN D133, D397, D765, D567, D601, D701, D640, D648 & PTS 1, 2, 3 & 4, 24R3270 FROM THE W LIMIT OF STATION ST PL 246 TO THE LIMIT OF PT 2, D1313 (KING''S HIGHWAY #2) TILBURY EAST	, E E	N/A	N/A	N/A
008090166									PT LOTS 13 & 14, CON 4, TILBURY EAST AS IN 139857, 14472 & TE24589 EXCEPT D1032 & PT 1, 24R4988 ; S/T TE22740, TE22743, 132143, D1324 MUNICIPALITY CHATHAM-KENT	1 23.0 x 594.0 1.38ha	14.0 x 606.0 0.85ha 25.0 x 100.0 0.25ha 25.0 x 100.0 0.25ha 10.0 x 514.0 0.50ha 1.0 x 494.0 0.05ha 70.0 x 100.0 0.71ha 5.0 x 85.0 0.06ha	23.0 x 594.0 1.38ha	14.0 x 606.0 0.85ha 25.0 x 100.0 0.25ha 25.0 x 100.0 0.25ha 10.0 x 514.0 0.50ha 1.0 x 494.0 0.05ha 70.0 x 100.0 0.71ha 5.0 x 85.0 0.06ha
008090424			ENTEGRUS TRANSMISSION INC	320 QUEEN ST PO BOX 70		CHATHAM	ON	N7M 5K2	PART OF LOTS 13 & 14, CONCESSION 5, PART OF LOT 24, NORTH MIDDLE ROAD AND PART OF THE ROAD ALLOWANCE IN REAR OF NORTH MIDDLE ROAD, GEOGRAPHIC TOWNSHIP OF TILBURY EAST (CLOSED BY TE6928), DESIGNATED AS PARTS 1, 2 & 3, 24R9781; SUBJECT TO EASEMENT OVER PAR 2, 24R9781 AS IN CK94203 SUBJECT TO AN EASEMENT AS IN CK94203 MUNICIPALITY CHATHAM-KENT	т	N/A	N/A	N/A
008120001									N 1/2 LT 24, NORTH MIDDLE ROAD EXCEPT TE21216 & RAILWAY & TE11739 ; TILBURY EAST	23.0 x 560.0 1.29ha	14.0 x 568.0 0.80ha 20.0 x 100.0 0.20ha 20.0 x 100.0 0.21ha 1.0 x 560.0 0.06ha	23.0 x 560.0 1.29ha	14.0 x 568.0 0.80ha 20.0 x 100.0 0.20ha 20.0 x 100.0 0.21ha 1.0 x 560.0 0.06ha 10.0 x 60.0 0.06ha
008120002									S 1/2 LT 24, NORTH MIDDLE ROAD EXCEPT D1302 ; TILBURY EAST	23.0 x 673.0 1.55ha	14.0 x 673.0 0.94ha 30.0 x 100.0 0.30ha 20.0 x 100.0 0.20ha 1.0 x 673.0 0.07ha	23.0 x 673.0 1.55ha	14.0 x 673.0 0.94ha 30.0 x 100.0 0.30ha 20.0 x 100.0 0.20ha 1.0 x 673.0 0.07ha
008120043									N 1/2 LT 24, SOUTH MIDDLE ROAD LYING N OF HYDRO- ELECTRIC POWER COMMISSION EXCEPT D1302 T/W 259382 TILBURY EAST	23.0 x 175.0 0.40ha ;	14.0 x 175.0 0.24ha 30.0 x 175.0 0.52ha 1.0 x 175.0 0.02ha	23.0 x 175.0 0.40ha	14.0 x 175.0 0.24ha 30.0 x 175.0 0.52ha 1.0 x 175.0 0.02ha
008120044									N 1/2 LT 24, SOUTH MIDDLE ROAD LYING S OF HYDRO- ELECTRIC POWER COMMISSION T/W 259382 ; TILBURY EAST	23.0 x 407.0 0.94ha	14.0 x 413.0 0.58ha 20.0 x 100.0 0.20ha 20.0 x 50.0 0.11ha 1.0 x 408.0 0.04ha	23.0 x 407.0 0.94ha	14.0 x 413.0 0.58ha 20.0 x 100.0 0.20ha 20.0 x 50.0 0.11ha 1.0 x 408.0 0.04ha
008120046			MUNICIPALITY OF CHATHAM-KENT	ATTN: INFRASTRUCTURE AND ENGINEERING SERVICES DEPARTMENT ENGINEERING AND TRANSPORTATION DIVISION	315 KING ST W	CHATHAM	ON	N7M 5K8	ROAD ALLOWANCE BTN LTS 24 & 25, CON NORTH MIDDLE ROAD , FROM THE SE LIMIT OF THE TRAVELLED ROAD THROUGH LT 24, NORTH MIDDLE ROAD TO THE NW LIMIT O COUNTY RD # 8 (KING'S HWY # 98) (MIDDLE ROAD) ; PT LT 25 CON NORTH MIDDLE ROAD , PART 1 , 24R3204 ; S/T 218702	5,	N/A	N/A	N/A
008120047			MUNICIPALITY OF CHATHAM-KENT	ATTN: INFRASTRUCTURE AND ENGINEERING SERVICES DEPARTMENT ENGINEERING AND TRANSPORTATION DIVISION	315 KING ST W	CHATHAM	ON	N7M 5K8	TILBURY EAST ROAD ALLOWANCE BTN LTS 24 & 25, CON SOUTH MIDDLE ROAD , FROM THE SE LIMIT OF COUNTY RD # 8 (KING'S HWY # 98) (MIDDLE ROAD) TO THE NW LIMIT OF THE RD ALLOWANCE IN REAR OF SOUTH MIDDLE ROAD ; TILBURY	-	N/A	N/A	N/A
008120048			MUNICIPALITY OF CHATHAM-KENT	ATTN: INFRASTRUCTURE AND ENGINEERING SERVICES DEPARTMENT ENGINEERING AND TRANSPORTATION DIVISION	315 KING ST W	CHATHAM	ON	N7M 5K8	EAST RD ALLOWANCE BTN CON SOUTH MIDDLE ROAD & CON NORTH MIDDLE ROAD FROM THE SW LIMIT OF THE RD ALLOWANCE BTN LOTS 18 & 19, SOUTH MIDDLE ROAD CON TO THE SW LIMIT OF THE RD ALLOWANCE BTN LOTS 24 & 25 SOUTH MIDDLE ROAD AS WIDENED. ; PT LOTS 19, 20, 21, 22, 23 & 24, CON SOUTH MIDDLE ROAD &CON NORTH MIDDLE ROAD AS IN D161, D210, D310, D324 & D326 COUNTY RD # 8 (KING'S HWY # 98) (MIDDLE RD) ; ; TILBURY EAST		N/A	N/A	N/A

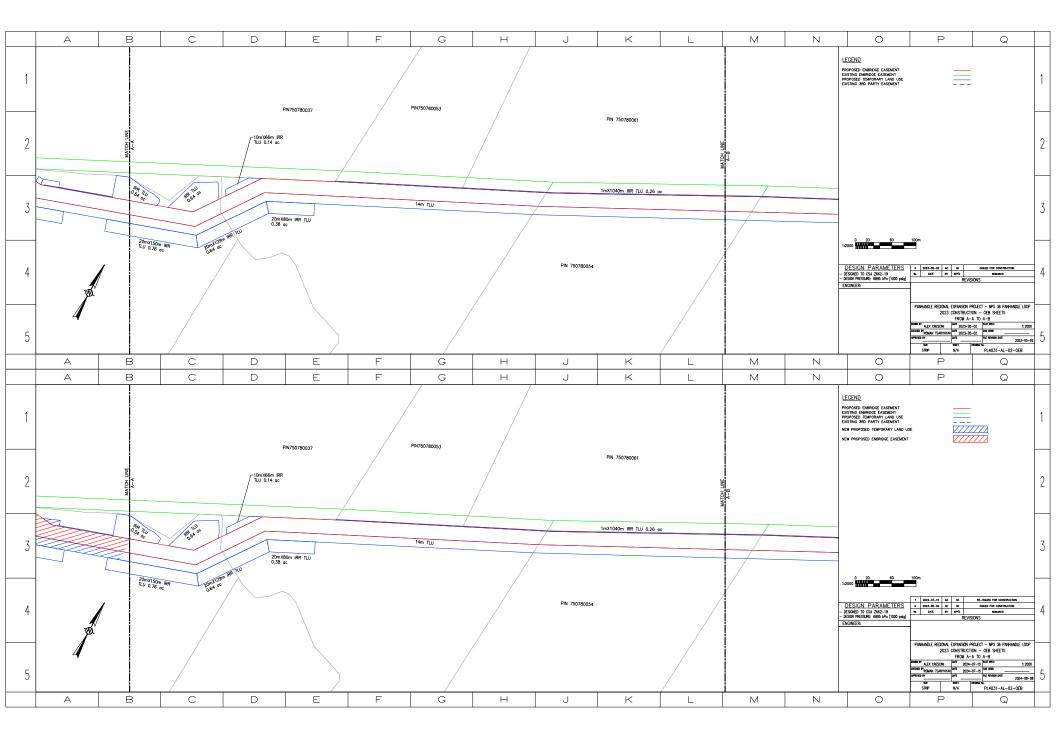
REDACTED Filed: 2024-09-06, EB-2022-0157, Change Request #1, Attachment 2, Page 7 of 8

First Nam	e Last Name	Company Name	Address Line 1	Address Line 2	City	Province Postal Code		Permanent Easement – Original	Temporary Easement – Original	Permanent Easement – Revised	Temporary Easement – Revised
								(W x L, Hectares)	(W x L, Hectares)	(W x L, Hectares)	(W x L, Hectares)
050		HYDRO ONE	ATTN: MEGHAN DI COSIMO	185 CLEGG ROAD	MARKHAM	ON L6G 1B7	PT LTS 23 & 24, CON SOUTH MIDDLE ROAD , PARTS 6, 7 & 8,	23.0 x 338.0 0.82ha	N/A	N/A	N/A
		NETWORKS INC.					24R493, PARTS 1, 2, 3 & 4, 24R494 (THE HYDRO-ELECTRIC POWER COMMISSION OF ONTARIO) S/T 259382 & 257406 ; TILBURY EAST				
)52		538654 ONTARIO IN	IC. 11 LEE AVE PO BOX 1770		TILBURY	ON NOP 2L0	S HALF LOT 24, SMR, TILBURY EAST, SAVE & EXCEPT PT 1,		14.0 x 378.0 0.55ha	23.0 x 338.0 0.82ha	14.0 x 378.0 0.55ha
							24R5310; PT LOT 23 SMR, TILBURY EAST AS IN 540877; SUBJECT TO AN EASEMENT IN GROSS AS IN CK64981		20.0 x 100.0 0.20ha 50.0 x 58.0 0.43ha		20.0 x 100.0 0.20ha 50.0 x 58.0 0.43ha
							MUNICIPALITY CHATHAM-KENT		50.0 x 58.0 0.36ha 1.0 x 338.0 0.03ha		50.0 x 58.0 0.36ha 1.0 x 338.0 0.03ha
00		COUREY	19325 COUNTY RD 46, LAKESHORE, PO BOX 178		TILBURY	ON NOP 2L0	PT LT 18 CON SMR TILBURY PTS 1 TO 3, 12R14064; S/T	100.0 x 100.0 1.00ha	10.0 x 120.0 0.12ha	40.0 x 80.0 0.32ha	20.0 x 60.0 0.12ha
		CORPORATION					R476322; LAKESHORE		20.0 x 100.0 0.20ha 10.0 x 120.0 0.12ha		20.0 x 80.0 0.16ha 20.0 x 60.0 0.12ha
3		COUNTY OF ESSEX	ATTN: INFRASTRUCTURE SERVICES DEPARTMENT	360 FAIRVIEW AVE W	ESSEX	ON N8M 1Y6	RDAL BTN TOWNSHIP OF TILBURY EAST & TILBURY NORTH				100.0 x 150.0 1.50ha
							TILBURY; PT LT 22 CON 6 TILBURY PT 1, 12R2734; PT N1/2 LT 22 CON SMR TILBURY; PT S1/2 LT 22 CON SMR TILBURY AS IN R317626 AKA COUNTY RD 1, TOWNLINE RD, & QUEEN ST, BTN COUNTY RD 46 & 7TH CONCESSION RD; LAKESHORE				
0		COUREY CORPORATION	19325 COUNTY RD 46, LAKESHORE, PO BOX 178		TILBURY	ON NOP 2L0	PT LT 19 CON SMR TILBURY; PT S1/2 LT 20 CON SMR TILBURY AS IN R684355; LAKESHORE	23.0 x 363.0 0.84ha	14.0 x 363.0 0.51ha 10.0 x 58.0 0.06ha	28.5 x 363.0 0.99ha	14.0 x 363.0 0.51ha 10.0 x 58.0 0.06ha
53							PT LT 21 CON SMR TILBURY; PT S1/2 LT 20 CON SMR TILBURY	$22.0 \times 547.0 = 1.27 ha$	14.0 x 531.0 0.73ha	23.0 x 547.0 1.27ha	14.0 x 531.0 0.73ha
							AS IN R967996 EXCEPT R471337; S/T R472864 TOWN OF	23.0 x 547.0 1.2711a	20.0 x 74.0 0.14ha	23.0 X 547.0 1.2711a	20.0 x 74.0 0.14ha
							LAKESHORE		10.0 x 66.0 0.05ha 20.0 x 80.0 0.15ha		10.0 x 66.0 0.05ha 20.0 x 80.0 0.15ha
									1.0 x 210.0 0.02ha		1.0 x 210.0 0.02ha
4							PT LT 21 CON SMR TILBURY AS IN R1295831; S/T EXECUTION 01-00979, IF ENFORCEABLE; S/T EXECUTION 99-01955, IF ENFORCEABLE; S/T EXECUTION 99-02118, IF ENFORCEABLE; LAKESHORE	23.0 x 355.0 0.85ha	14.0 x 353.0 0.49ha	23.0 x 355.0 0.85ha	14.0 x 353.0 0.49ha
1						7	PT LT 21 CON SMR TILBURY; PT N1/2 LT 22 CON SMR TILBURY AS IN R912683 EXCEPT R471337; S/T R476696, R476697; LAKESHORE	10.0 x 19.0 0.02ha	1.0 x 829.0 0.08ha	10.0 x 19.0 0.02ha	1.0 x 829.0 0.08ha
51 51											
1			MS 19325 COUNTY RD 46, LAKESHORE, PO BOX 178		TILBURY	ON NOP 2LO	PT LT 19 CON SMR TILBURY AS IN R371750 (SECONDLY,	100.0 x 150.0 1.50ha	100.0 x 100.0 1.00ha	28.5 x 306.0 0.87ha	14.0 x 218.0 0.31ha
		LIMITED					THIRDLY) & PT 3 PL 12R24636; EXCEPT PT 1 PL 12R4062, R471337, PTS 1 & 2 PL 12R10166 & PTS 4 & 5 PL 12R24636 ;		23.0 x 333.0 0.77ha 14.0 x 206.0 0.29ha		88.0 x 120.0 1.06ha
							TOGETHER WITH AN EASEMENT AS IN R1095792 FOR THE BENEFIT OF PT LT 19 CON SMR TILBURY AS IN R371750		20.0 x 143.0 0.29ha 20.0 x 127.0 0.25ha		
							(SECONDLY, THIRDLY) EXCEPT PT 1 PL 12R4062, R471337, PTS 1 & 2 PL 12R10166 & PTS 4 & 5 PL 12R24636; SUBJECT TO AN EASEMENT AS IN R476319; TOGETHER WITH AN EASEMENT OVER PTS 2, 4 & 5 PL 12R24636 AS IN CE498430 TOWN OF LAKESHORE		100.0 x 64.0 0.64ha		
3							PART S1/2 LOT 20 CON SMR TILBURY AS IN TN10294 EXCEPT	23.0 x 469.0 1.09ha	14.0 x 483.0 0.69ha	25.8 x 482.0 1.19ha	14.0 x 482.0 0.68ha
							R1128799 & PART 1 PL 12R25018 TOWN OF LAKESHORE		10.0 x 30.0 0.03ha 30.0 x 88.0 0.25ha		30.0 x 88.0 0.26ha 37.0 x 75.0 0.22ha
									37.0 x 75.0 0.22ha 10.0 x 30.0 0.03ha		10.0 x 29.0 0.02ha 80.0 x 160.0 0.86ha
									20.0 x 50.0 0.10ha		20.0 x 50.0 0.10ha
									20.0 x 50.0 0.10ha 20.0 x 150.0 0.31ha		20.0 x 150.0 0.31ha 20.0 x 55.0 0.12ha
									20.0 x 55.0 0.12ha		10.0 x 613.0 0.62ha
									1.0 x 108.0 0.01ha 1.0 x 114.0 0.01ha		1.0 x 90.0 0.01ha 100.0 x 100.0 1.0ha
							PART N1/2 LOT 22 CON SMR TILBURY AS IN R534831 SAVE &	N/A	N/A	N/A	10.0 x 55.0 0.06ha
							EXCEPT PART 1 PL 12R25042; S/T R476320, R476696 TOWN OF LAKESHORE				10.0 x 30.0 0.03ha 10.0 x 11.0 0.01ha 1.0 x 231.0 0.02ha
		PAUL DE ROSA FAR	MS 4630 TECUMSEH LINE		TILBURY	ON NOP 2L0	PT S1/2 LT 22 CON SMR TILBURY AS IN R244641 EXCEPT PART	N/A	N/A	23.0 x 681.0 1.62ha	14.0 x 681.0 0.95ha
3							1 PLAN 12R25887 TOWN OF LAKESHORE				20.0 x 100.0 0.20ha
8		INC.									20.0 x 50.0 0.10ha

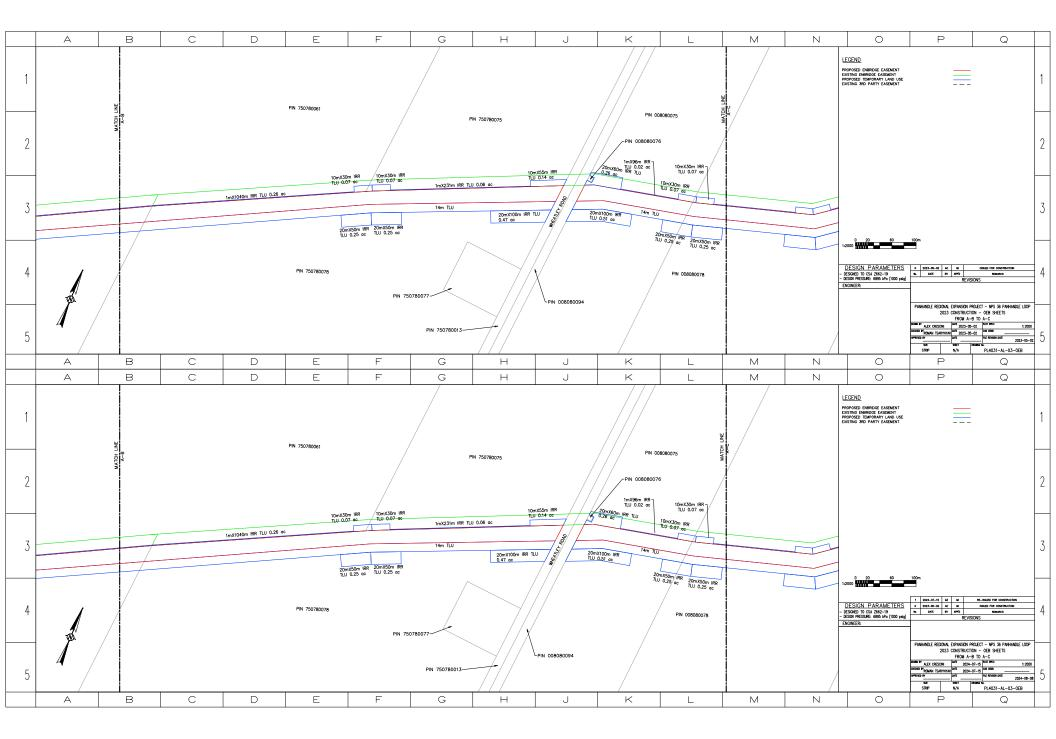
REDACTED Filed: 2024-09-06, EB-2022-0157, Change Request #1, Attachment 2, Page 8 of 8



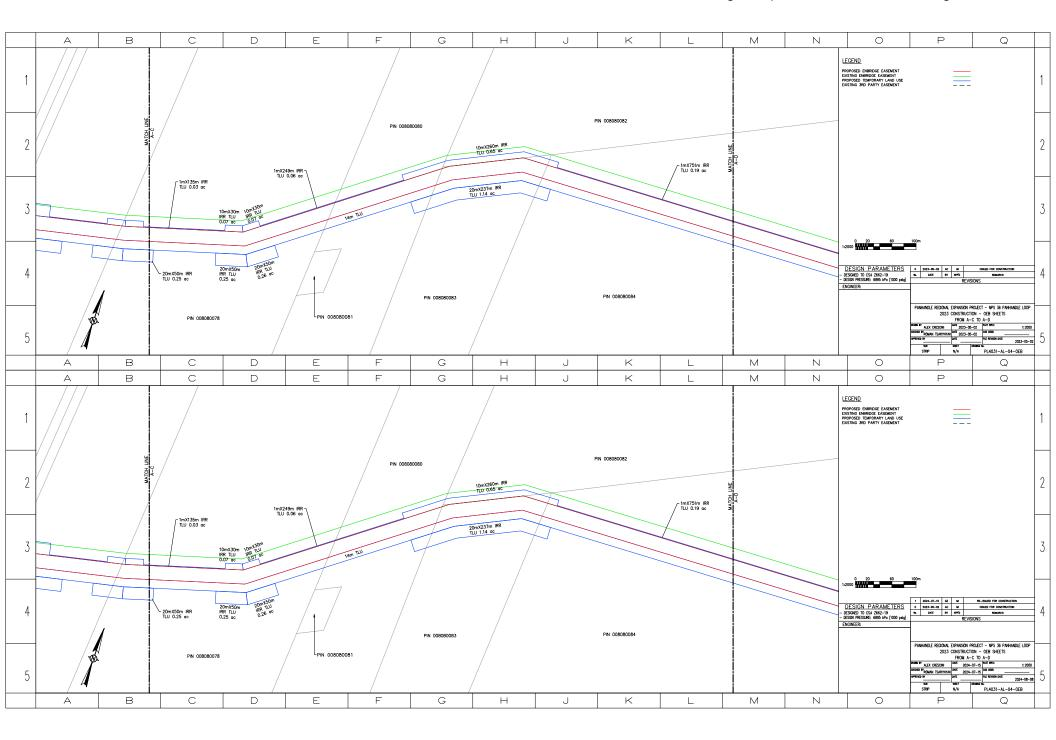


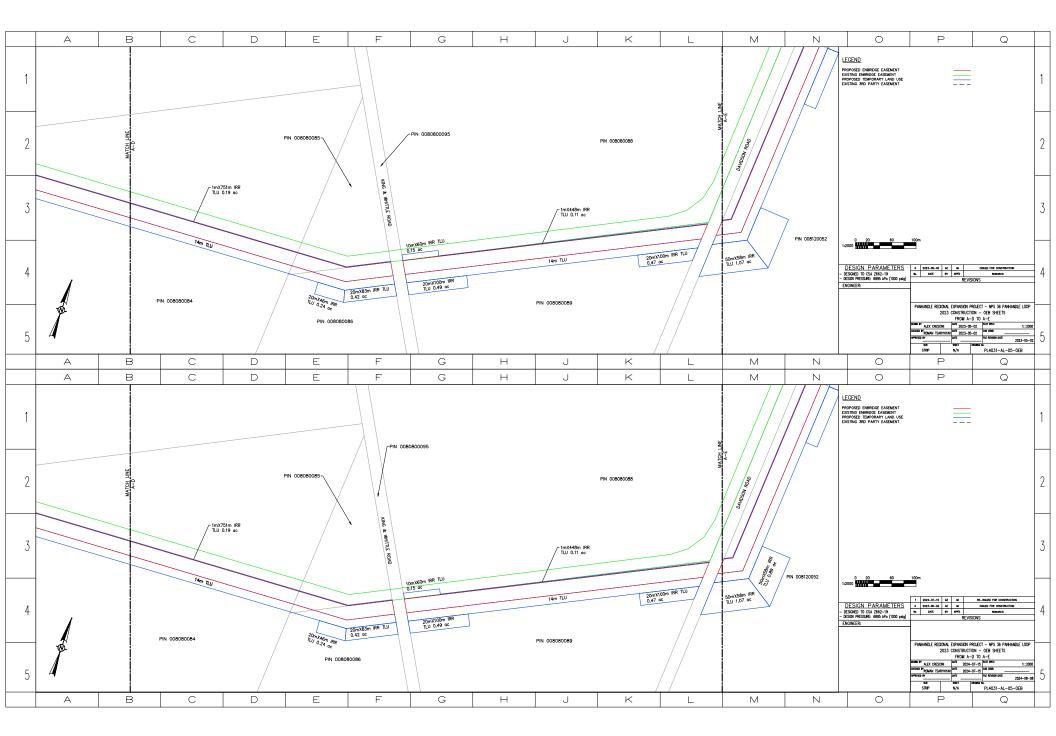


Filed: 2024-09-06, EB-2022-0157, Change Request #1, Attachment 3, Page 4 of 23

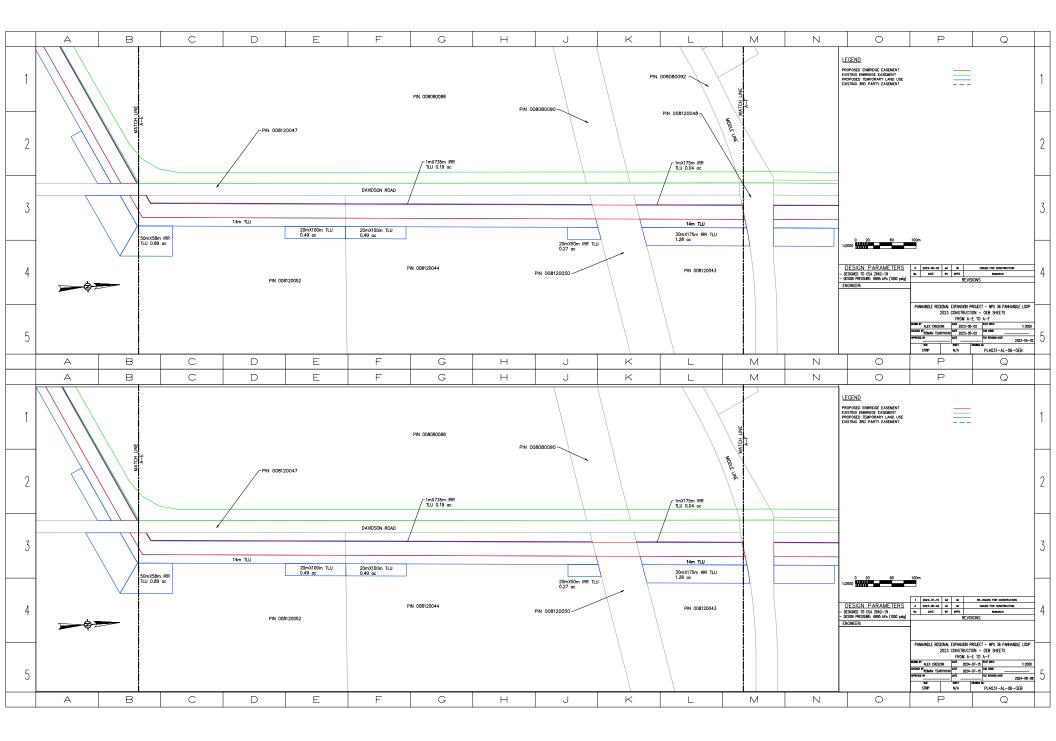


Filed: 2024-09-06, EB-2022-0157, Change Request #1, Attachment 3, Page 5 of 23






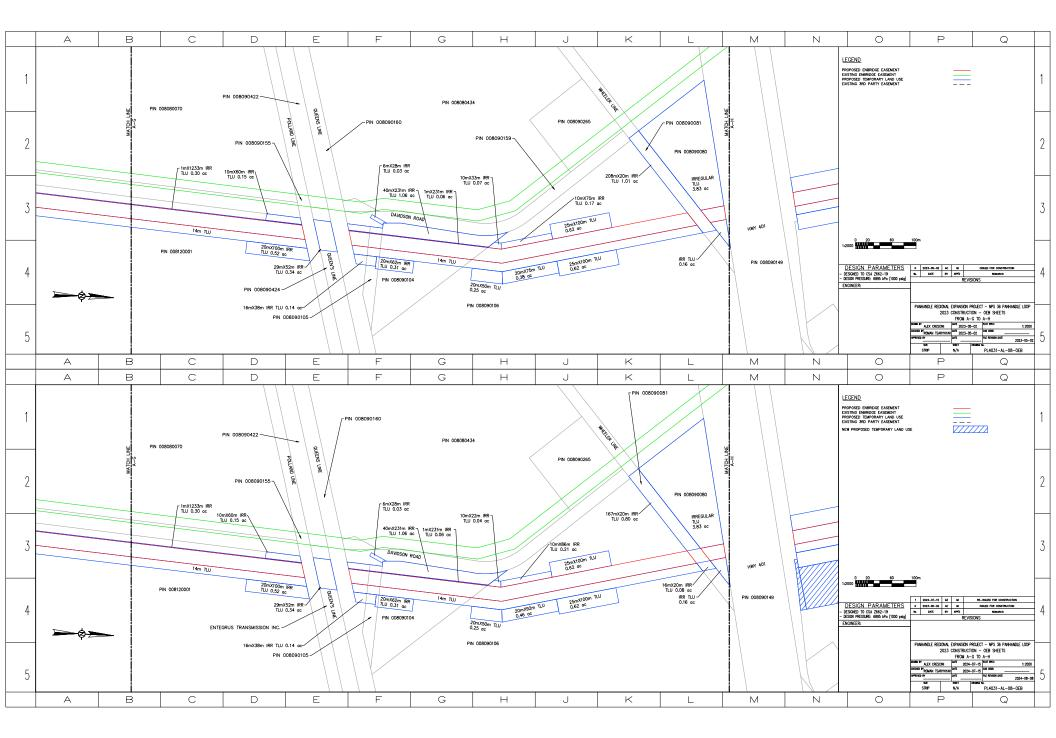
Filed: 2024-09-06, EB-2022-0157, Change Request #1, Attachment 3, Page 7 of 23



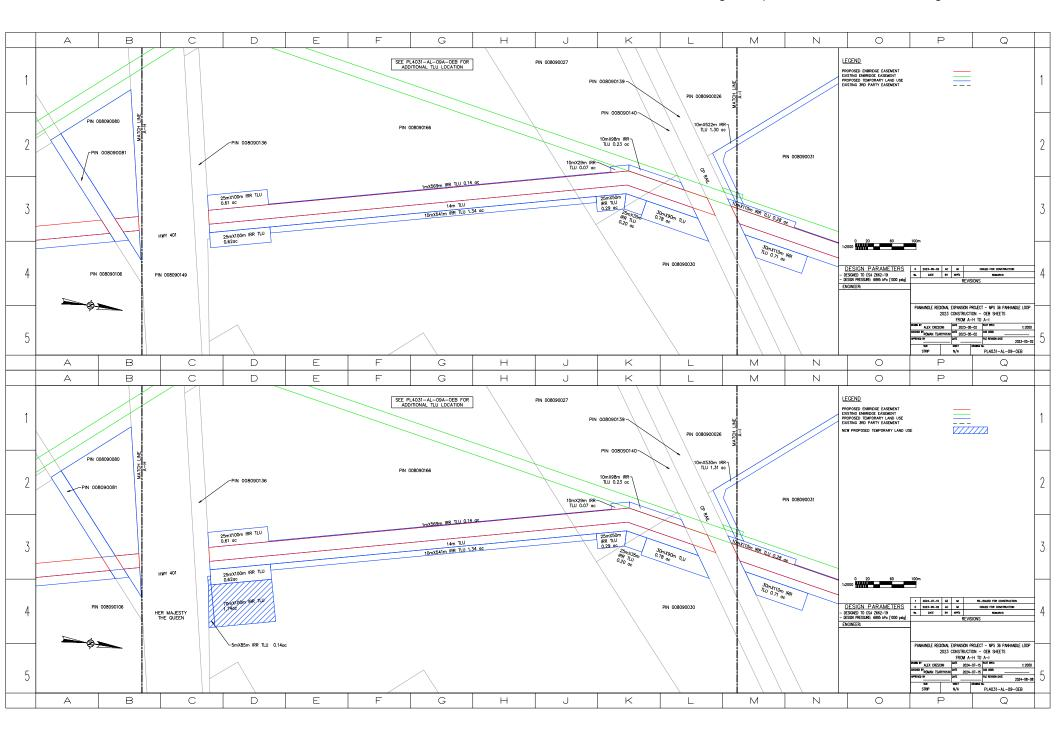
Filed: 2024-09-06, EB-2022-0157, Change Request #1, Attachment 3, Page 8 of 23

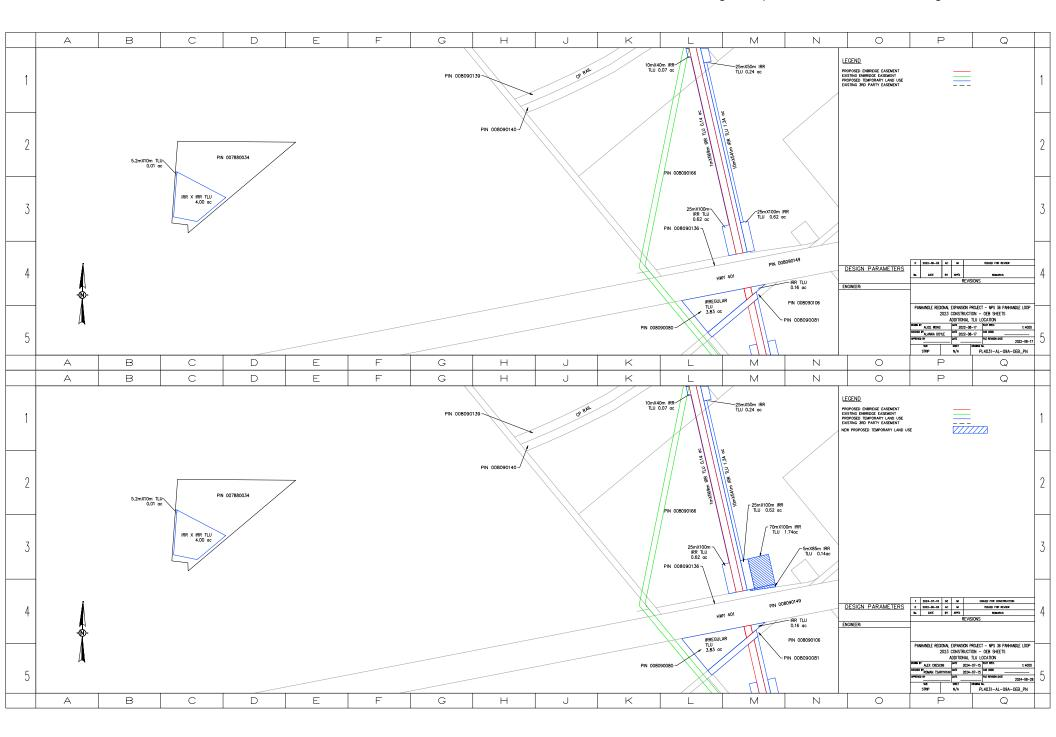


Filed: 2024-09-06, EB-2022-0157, Change Request #1, Attachment 3, Page 9 of 23

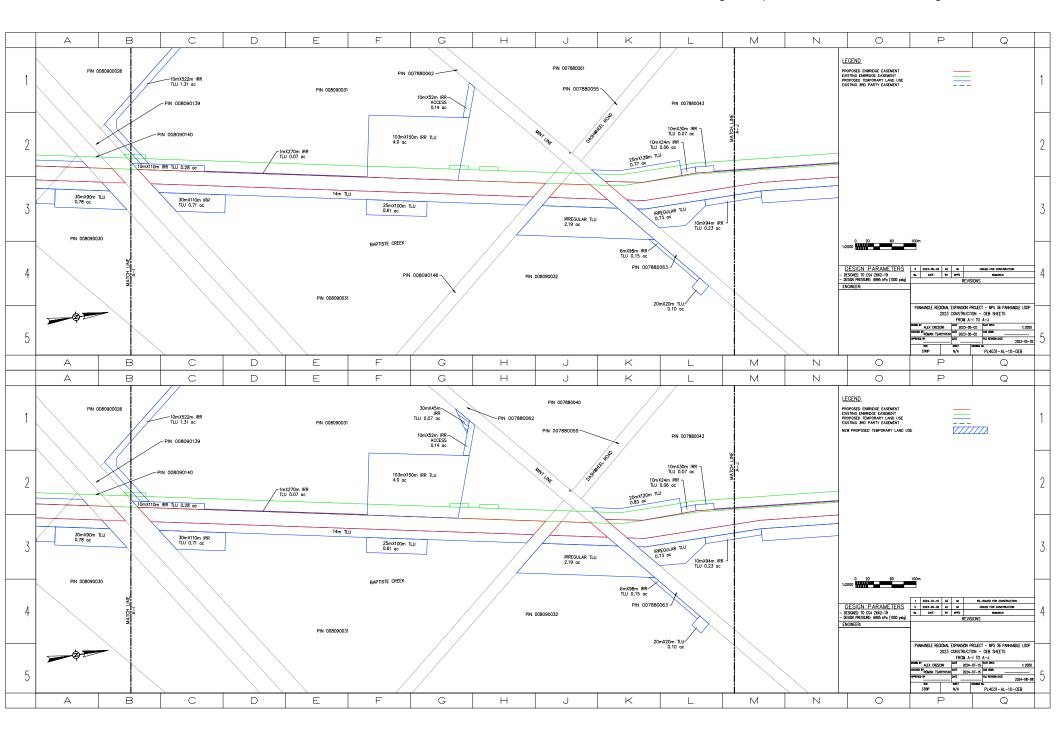


Filed: 2024-09-06, EB-2022-0157, Change Request #1, Attachment 3, Page 10 of 23

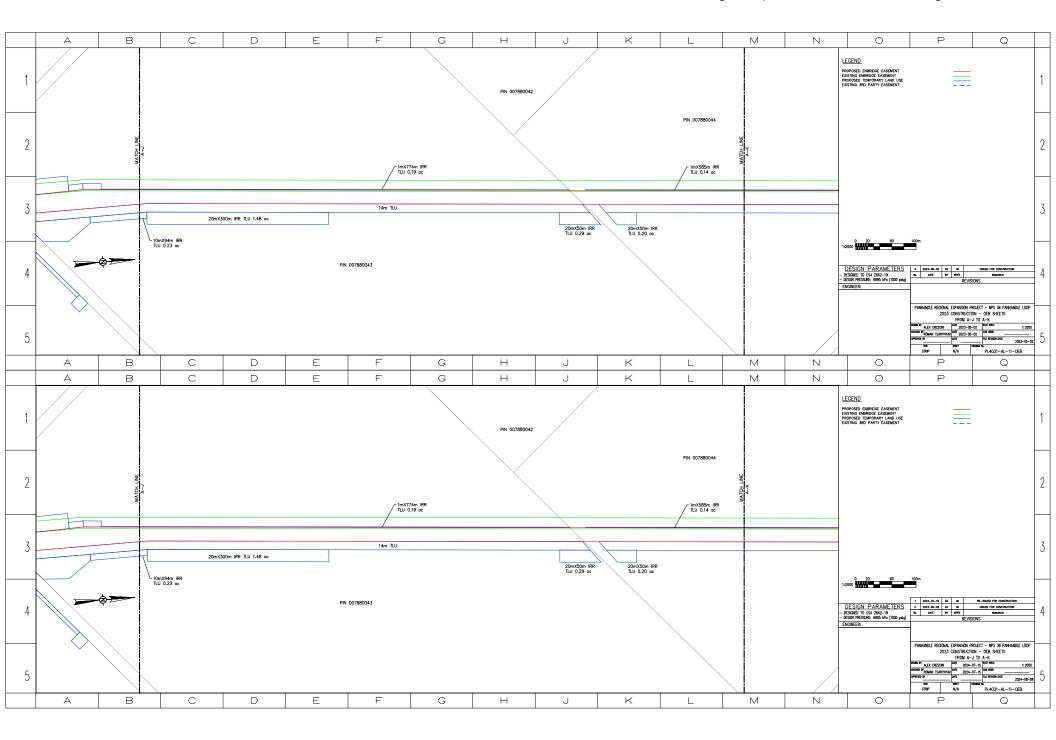




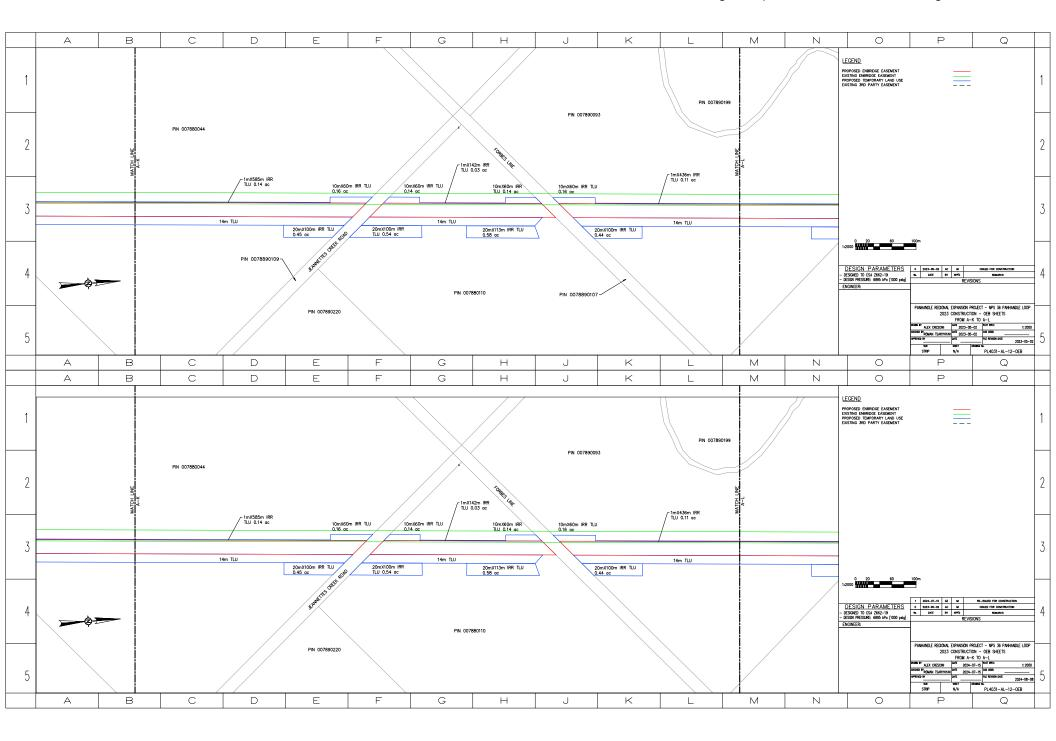
Filed: 2024-09-06, EB-2022-0157, Change Request #1, Attachment 3, Page 12 of 23



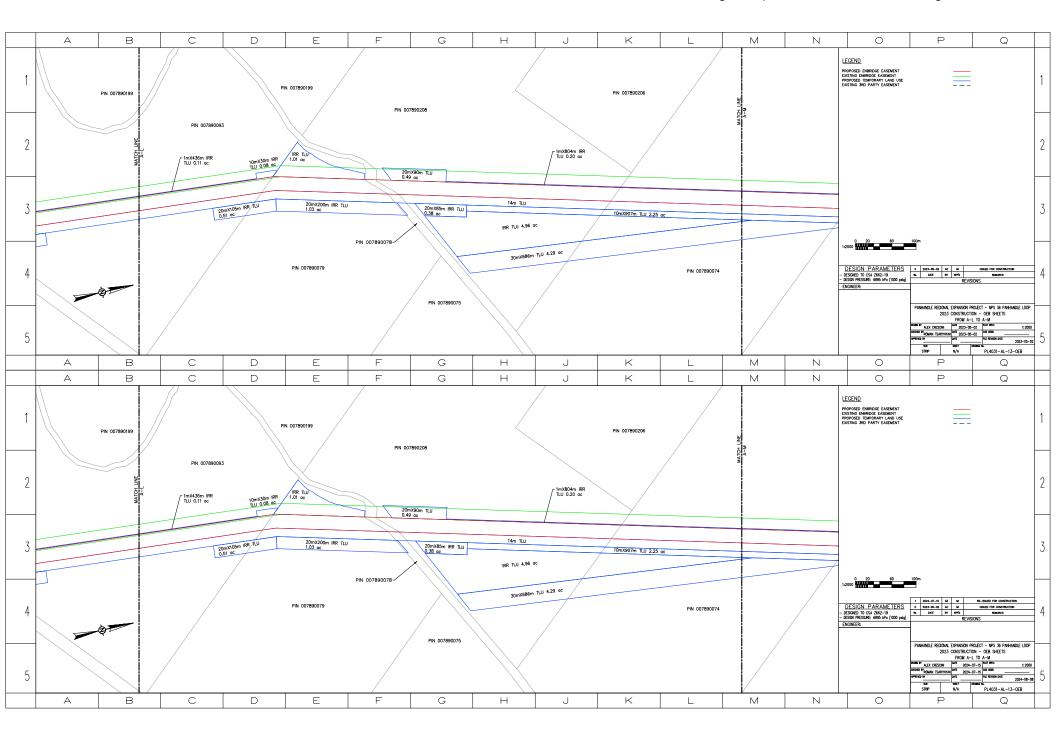
Filed: 2024-09-06, EB-2022-0157, Change Request #1, Attachment 3, Page 13 of 23

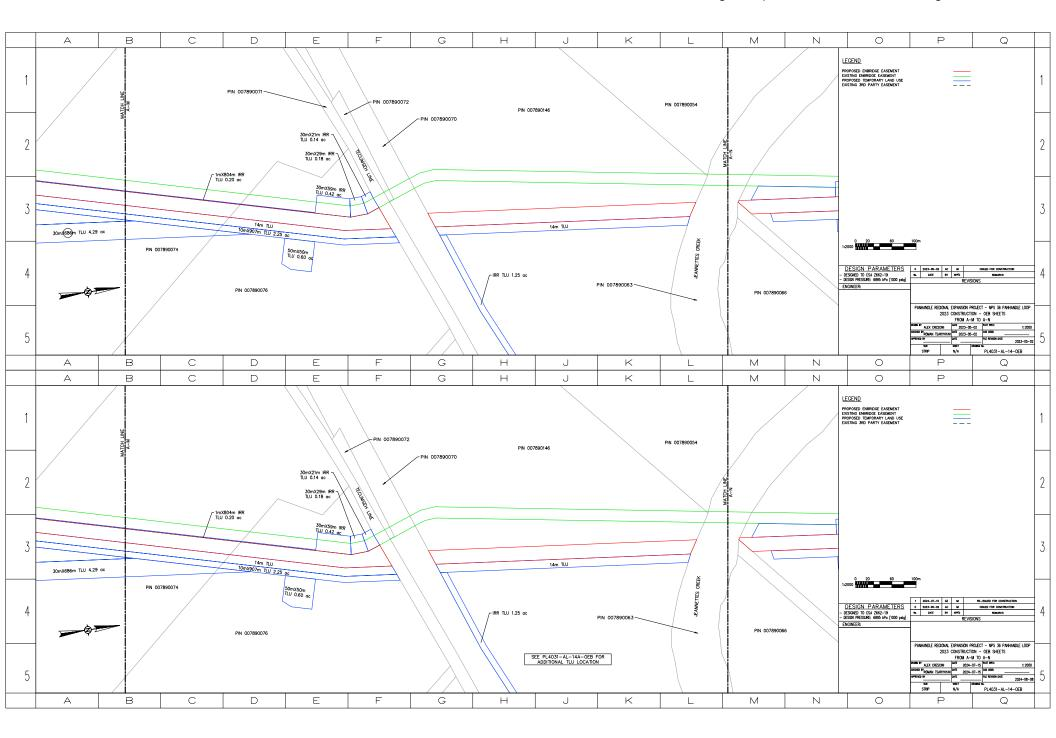


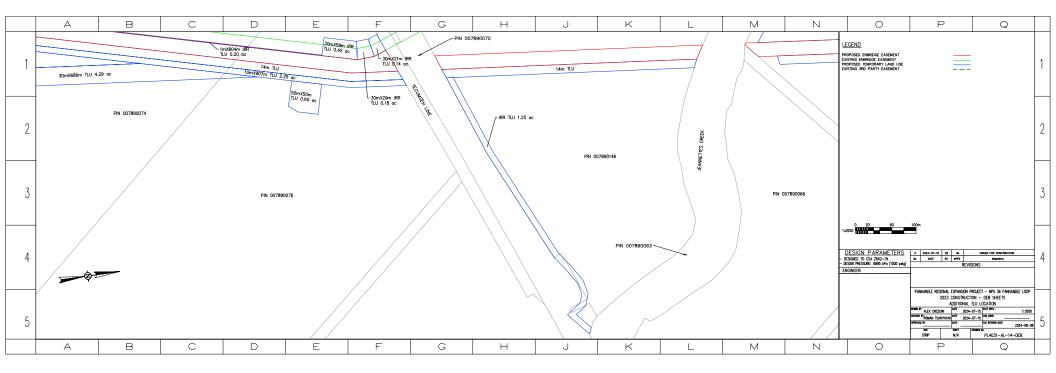
Filed: 2024-09-06, EB-2022-0157, Change Request #1, Attachment 3, Page 14 of 23



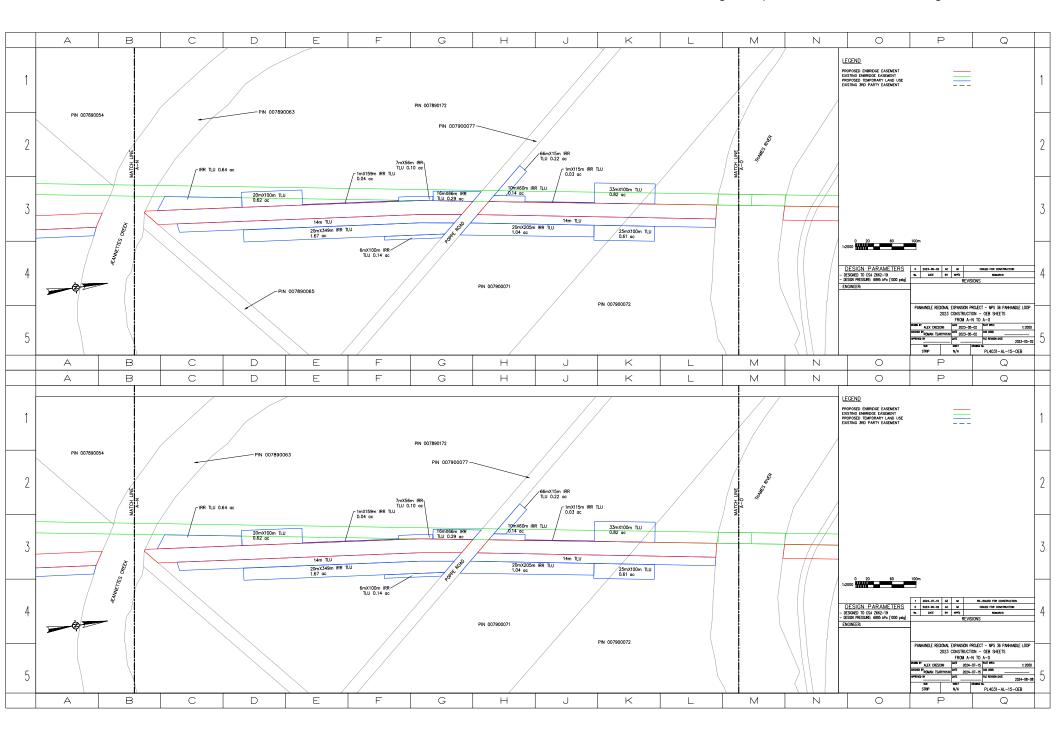
Filed: 2024-09-06, EB-2022-0157, Change Request #1, Attachment 3, Page 15 of 23



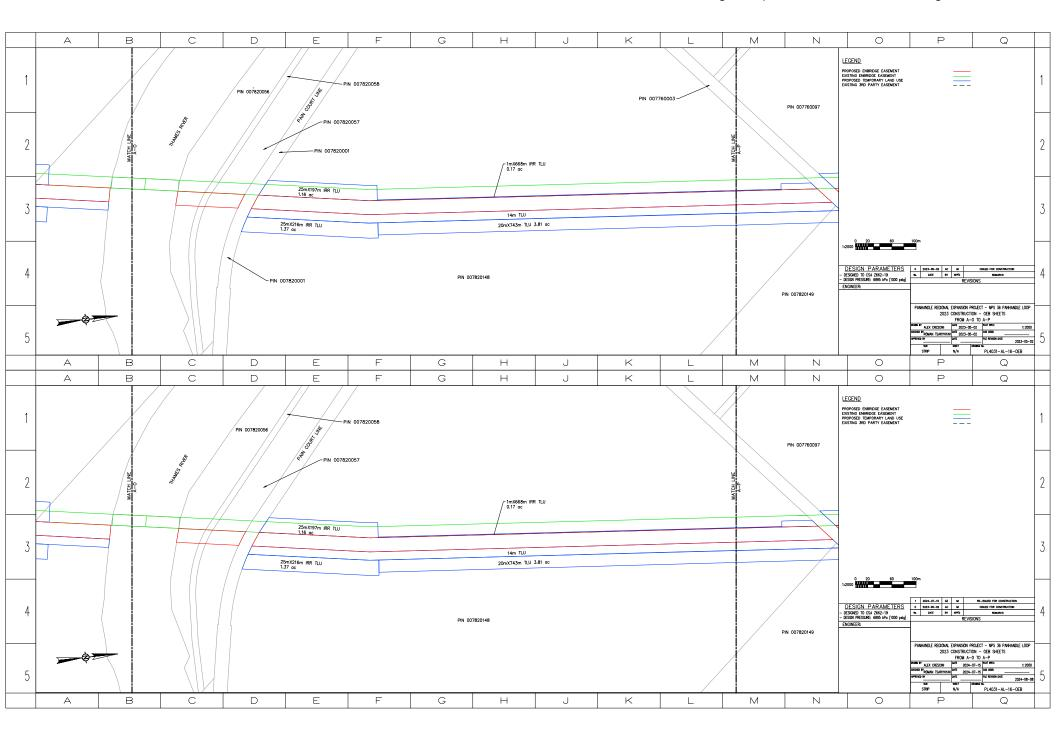




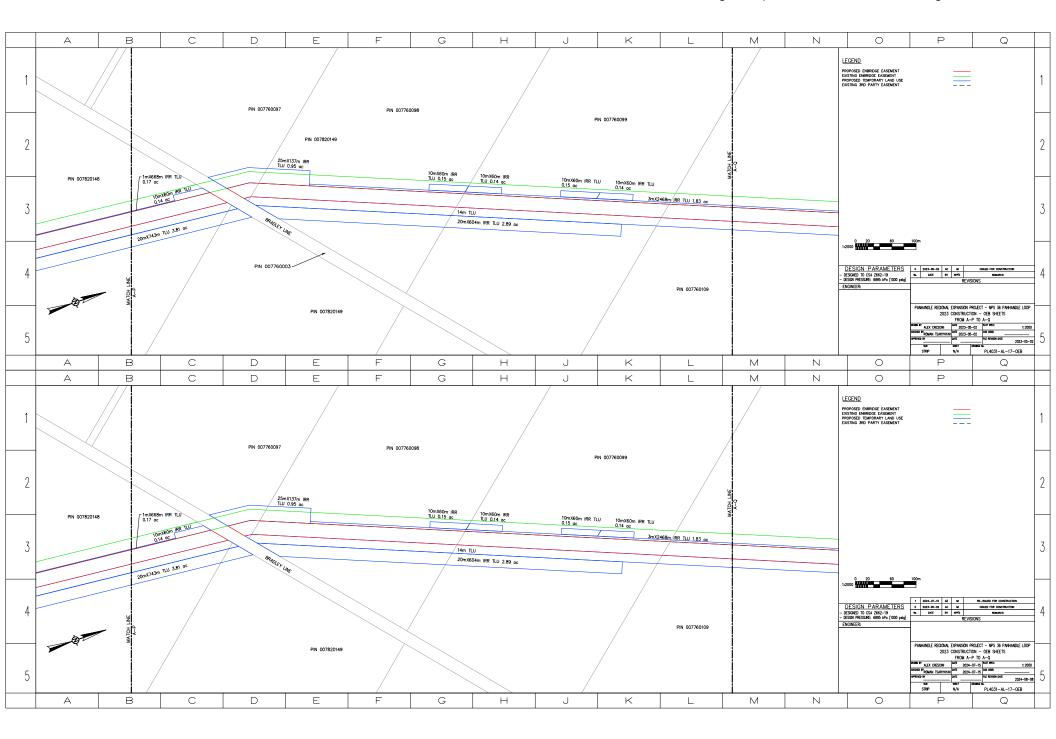
Filed: 2024-09-06, EB-2022-0157, Change Request #1, Attachment 3, Page 18 of 23



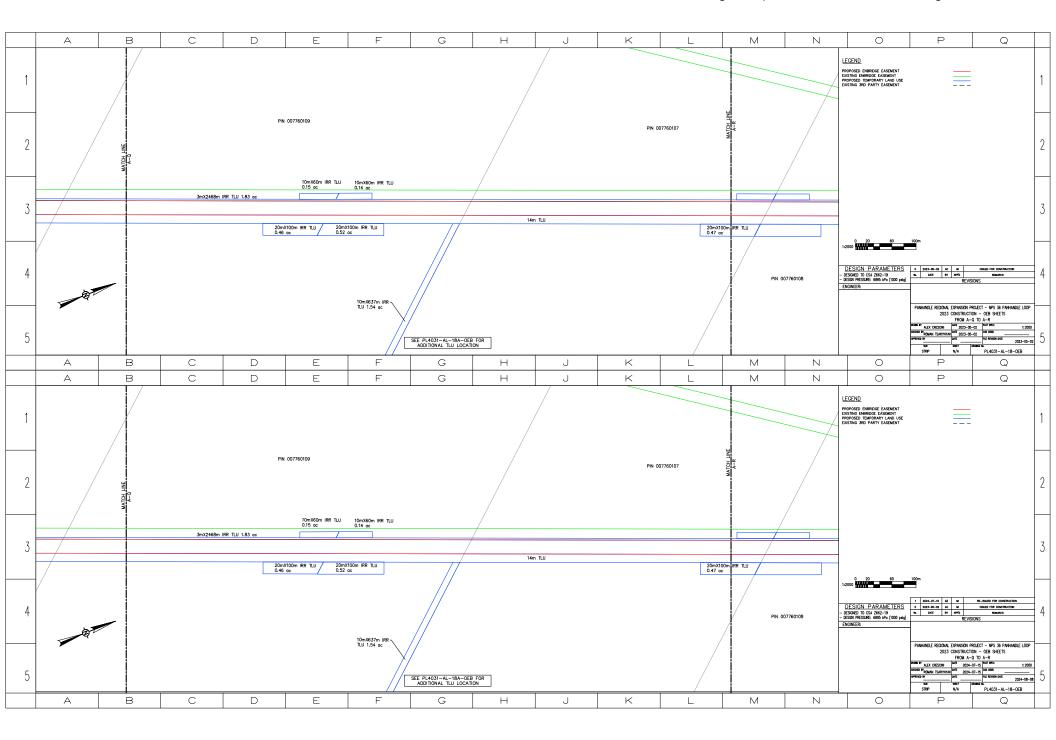
Filed: 2024-09-06, EB-2022-0157, Change Request #1, Attachment 3, Page 19 of 23

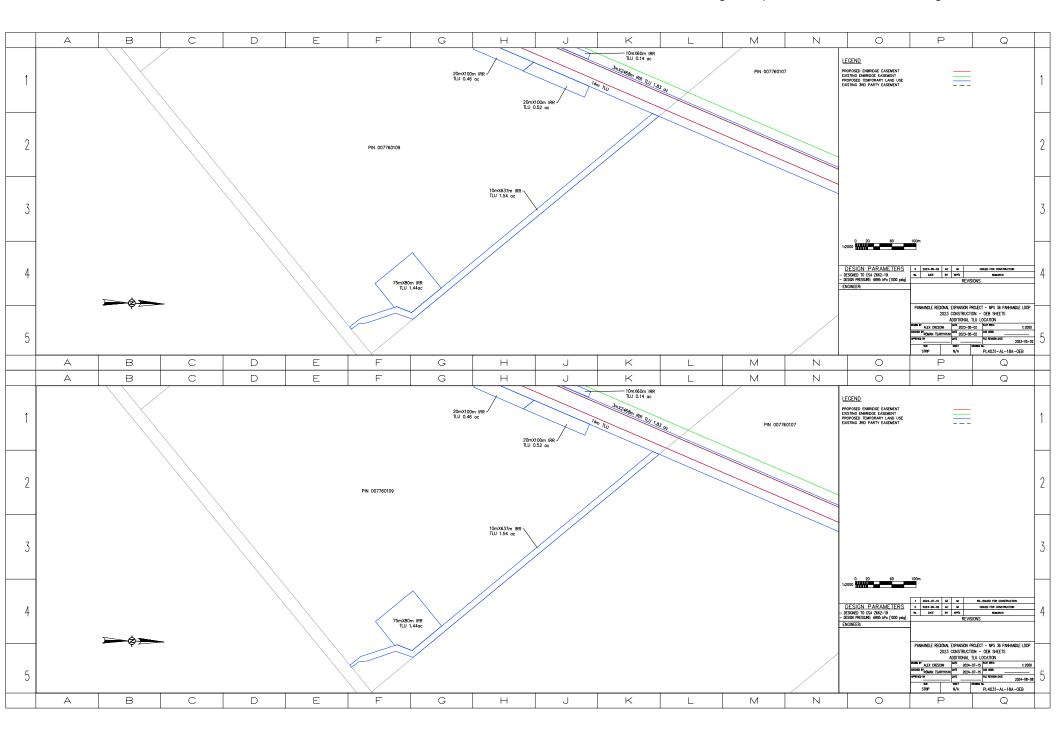


Filed: 2024-09-06, EB-2022-0157, Change Request #1, Attachment 3, Page 20 of 23



Filed: 2024-09-06, EB-2022-0157, Change Request #1, Attachment 3, Page 21 of 23





Filed: 2024-09-06, EB-2022-0157, Change Request #1, Attachment 3, Page 23 of 23

